

HISTORIC PRESERVATION COMMISSION REGULAR MEETING

City of Dripping Springs

Council Chambers, 511 Mercer St, Dripping Springs, TX Thursday, January 13, 2022 at 4:00 PM

Agenda

CALL TO ORDER AND ROLL CALL

Commission Members

Bruce Lewis, Chair Dean Erickson, Vice Chair Ashley Bobel Minnie Glosson-Needham Nichole Prescott

Staff, Consultants & Appointed/Elected Officials

City Administrator Michelle Fischer Senior Planner Tory Carpenter Planning Assistant Warlan Rivera

PRESENTATION OF CITIZENS

Each member of the public who desires to address the Historic Preservation Commission regarding any item for an open meeting may do so immediately before or during the Commission's consideration of that item. Citizens wishing to discuss matters not contained within the current agenda may do so, but only during Presentation of Citizens. The Commission may limit the total amount of time the public may speak on a given item. Members of the public requiring the assistance of a translator will be given twice the amount of time as a member of the public who does not require the assistance of a translator to address the Commission. The Commission may not prohibit public criticism of the governmental body, including criticism of any act, omission, policy, procedure, program, or service. This does not apply to public criticism that is otherwise prohibited by law. It is the request of the Commission that members of the public wishing to speak on item(s) on the agenda with a noticed Public Hearing hold their comments until the item(s) are presented for consideration. Speakers are encouraged to sign in. (Section 1. Subchapter A, Chapter 551, Government Code, Section 551.007)

MINUTES

- 1. Discuss and consider approval of the November 4, 2021, and December 2, 2021, Historic Preservation Commission regular meeting minutes.
 - a. November 4, 2021 Minutes
 - b. December 2, 2021 Minutes

BUSINESS

- 2. Public hearing and consideration of approval of COA2021-0009: Application for Certificate of Appropriateness for tree removal for property located at 28495 and 28491 Ranch Road 12, Dripping Springs, Texas. Applicant: Andrew Dodson, PE
 - a. Presentation
 - b. Staff Report
 - c. Public Hearing
 - d. COA2021-0009
- 3. Public hearing and consideration of approval of COA2021-0012: Application for Certificate of Appropriateness for the rehabilitation of an existing dwelling and new residential addition for property located in the Hays Street Historic District at 340 Bluff Street, Dripping Springs, Texas. Applicant: Colt Clements
 - a. Presentation
 - b. Staff Report
 - c. Public Hearing
 - d. COA2021-0012
- 4. Public hearing and consideration of approval of COA2021-0011: Application for Renewal of Expired Certificate of Appropriateness for which the project scope has not changed, for necessary repairs and exterior alterations for property located at 345 Mercer Street, Dripping Springs, Texas. Applicants: Terry Polk, and Pug and Janet Rippy
 - a. Presentation
 - b. Staff Report
 - c. Public Hearing
 - d. COA2021-0011 Renewal

COMMITTEE REPORTS

5. Landscape Improvements Committee

Commissioner Minnie Glosson-Needham

6. Parking Lot Improvements Committee

Commissioners Dean Erickson and Tim Brown

EXECUTIVE SESSION

The Historic Preservation Commission for the City of Dripping Springs has the right to adjourn into executive session at any time during the course of this meeting to discuss any matter as authorized by Texas Government Code Sections 551.071 (Consultation with Attorney), 551.072 (Deliberations about Real Property), 551.073 Deliberations about Gifts and Donations), 551.074 Personnel Matters), 551.076 (Deliberations about Security Devices), and 551.086 (Economic Development). The Historic Preservation Commission for the City of Dripping Springs may act on any item listed in Executive Session in Open Session or move any item from Executive Session to Open Session for action.

UPCOMING MEETINGS

Historic Preservation Commission

February 3, 2022, at 4:00 p.m.

March 3, 2022, at 4:00 p.m. April 7, 2022, at 4:00 p.m.

City Council & Board of Adjustment Meetings

January 18, 2022, at 6:00 p.m. (CC)

January 25, 2022, at 5:00 p.m. (Exceptions & Waivers)

February 1, 2022, at 6:00 p.m. (CC & BOA)

February 8, 2022, at 5:00 p.m. (Exceptions & Waivers)

February 15, 2022, at 6:00 p.m. (CC)

February 22, 2022, at 5:00 p.m. (Exceptions & Waivers)

ADJOURN

TEXAS OPEN MEETINGS ACT PUBLIC NOTIFICATION & POSTING OF MEETING

All agenda items listed above are eligible for discussion and action unless otherwise specifically noted. This notice of meeting is posted in accordance with Chapter 551, Government Code, Vernon's Texas Codes. Annotated. In addition, the Commission may consider a vote to excuse the absence of any Commissioner for absence from this meeting.

I certify that this notice of meeting was posted at the City of Dripping Springs City Hall and website, www.cityofdrippingsprings.com, on **January 7, 2022, at 1:00 p.m.**



This facility is wheelchair accessible. Accessible parking spaces are available. Requests for auxiliary aids and services must be made 48 hours prior to this meeting by calling (512) 858-4725.



HISTORIC PRESERVATION COMMISSION REGULAR MEETING

City of Dripping Springs

Council Chambers, 511 Mercer St, Dripping Springs, TX

Thursday, November 04, 2021 at 4:00 PM

MINUTES

CALL TO ORDER AND ROLL CALL

With a quorum of the Commission present, Chair Lewis called the meeting to order at 4:02 p.m.

Commission Members present were:

Bruce Lewis, Chair Dean Erickson, Vice Chair Ashley Bobel Minnie Glosson-Needham Nichole Prescott

Commission Members absent were:

Emilie Kopp Tim Brown

<u>Staff, Consultants & Appointed/Elected Officials present were:</u>

City Administrator Michelle Fischer Senior Planner Tory Carpenter Planning Assistant Warlan Rivera Architectural Consultant Keenan Smith

PRESENTATION OF CITIZENS

Each member of the public who desires to address the Historic Preservation Commission regarding any item for an open meeting may do so immediately before or during the Commission's consideration of that item. Citizens wishing to discuss matters not contained within the current agenda may do so, but only during Presentation of Citizens. The Commission may limit the total amount of time the public may speak on a given item. Members of the public requiring the assistance of a translator will be given twice the amount of time as a member of the public who does not require the assistance of a translator to address the Commission. The Commission may not prohibit public criticism of the governmental body, including criticism of any act, omission, policy, procedure, program, or service. This does not apply to public criticism that is otherwise prohibited by law. It is the request of the Commission that members of the public wishing to speak on item(s) on the agenda with a noticed Public Hearing hold their comments until the item(s) are presented for consideration. Speakers are encouraged to sign in. (Section 1. Subchapter A, Chapter 551, Government Code, Section 551.007)

No one spoke during Presentation of Citizens.

MINUTES

1. Discuss and consider approval of the October 7, 2021, Historic Preservation Commission regular meeting minutes.

A motion was made by Commissioner Prescott to approve the October 7, 2021, Historic Preservation Commission regular meeting minutes. Commissioner Glosson-Needham seconded the motion which carried unanimously 5 to 0.

BUSINESS

- 2. Public hearing and consideration of approval regarding COA2021-0007: an Application for Certificate of Appropriateness for the installation of a Cluster Mail Box Unit at 511 Mercer Street. Vicky Lewis, Applicant.
 - **a. Staff Report** Michelle Fischer presented the staff report which is on file. Staff recommends approval of the COA.
 - **b. Public Hearing** No one spoke during the Public Hearing.
 - **c. COA2021-0007** A motion was made by Commissioner Prescott to approve COA2021-0007: an Application for Certificate of Appropriateness for the installation of a Cluster Mail Box Unit at 511 Mercer Street. Commissioner Bobel seconded the motion which carried unanimously 5 to 0.
- 3. Public hearing and consideration of approval regarding COA2021-0006: an Application for Certificate of Appropriateness to replace an existing cedar roof with a corrugated metal roof at the Pound House located on the Dr. Pound Historical Farmstead, 419-B Founders Park Road, Dripping Springs, Texas. Applicant: Friends of the Pound House
 - **a. Staff Report** Keenan Smith presented the revised staff report which is on file. The applicant has amended their request to a standing seam metal roofing type. Staff recommends approval of the COA with the condition that the applicant obtain any necessary permits for the project and that the manufacturer's specification sheet showing the proposed roof panel, profile and finish shall be submitted for approval prior to issuance of building permit.
 - **b. Public Hearing** No one spoke during the Public Hearing.
 - **c. COA2021-0006** A motion was made by Vice Chair Erickson to approve COA2021-0006: an Application for Certificate of Appropriateness to replace an existing cedar roof with a corrugated metal roof at the Pound House located on the Dr. Pound Historical Farmstead, 419-B Founders Park Road, Dripping Springs, Texas as amended for a standing seam metal with roof and with the conditions that the applicant obtain any necessary permits for the project and that the manufacturer's specification sheet showing the proposed roof panel, profile and finish shall be submitted for approval prior to issuance of building permit. Commissioner Glosson-Needham seconded the motion which carried unanimously 5 to 0.

COMMITTEE REPORTS

4. Landscape Improvements Committee

Commissioner Minnie Glosson-Needham

Continuing work on Old Fitzhugh sidewalks and planters.

5. Parking Lot Improvements Committee

Commissioners Dean Erickson and Tim Brown

No report at this time.

EXECUTIVE SESSION

The Historic Preservation Commission for the City of Dripping Springs has the right to adjourn into executive session at any time during the course of this meeting to discuss any matter as authorized by Texas Government Code Sections 551.071 (Consultation with Attorney), 551.072 (Deliberations about Real Property), 551.073 Deliberations about Gifts and Donations), 551.074 Personnel Matters), 551.076 (Deliberations about Security Devices), and 551.086 (Economic Development). The Historic Preservation Commission for the City of Dripping Springs may act on any item listed in Executive Session in Open Session or move any item from Executive Session to Open Session for action.

The Commission did not meet in Executive Session.

UPCOMING MEETINGS

Historic Preservation Commission Meetings

December 2, 2021, at 4:00 p.m. January 6, 2022, at 4:00 p.m.

City Council Meetings

November 16, 2021, at 6:00 p.m. December 7, 2021, at 6:00 p.m. December 21, 2021, at 6:00 p.m.

ADJOURN

A motion was made by Commissioner Prescott to adjourn the meeting. Vice Chair Erickson seconded the motion which carried unanimously 5 to 0.

This regular meeting adjourned at 4:18 p.m.



HISTORIC PRESERVATION COMMISSION REGULAR MEETING

City of Dripping Springs

Council Chambers, 511 Mercer St, Dripping Springs, TX Thursday, December 02, 2021 at 4:00 PM

MINUTES

CALL TO ORDER AND ROLL CALL

With a quorum of the Commission present, Chair Lewis called the meeting to order at 4:01 p.m.

Commission Members present were:

Bruce Lewis, Chair Dean Erickson, Vice Chair Ashley Bobel Minnie Glosson-Needham

Commission Members absent were:

Tim Brown Nichole Prescott

<u>Staff, Consultants & Appointed/Elected Officials present were:</u>

City Administrator Michelle Fischer Planning Director Howard Koontz Senior Planner Tory Carpenter Planning Assistant Warlan Rivera Architectural Consultant Keenan Smith

PRESENTATION OF CITIZENS

Each member of the public who desires to address the Historic Preservation Commission regarding any item for an open meeting may do so immediately before or during the Commission's consideration of that item. Citizens wishing to discuss matters not contained within the current agenda may do so, but only during Presentation of Citizens. The Commission may limit the total amount of time the public may speak on a given item. Members of the public requiring the assistance of a translator will be given twice the amount of time as a member of the public who does not require the assistance of a translator to address the Commission. The Commission may not prohibit public criticism of the governmental body, including criticism of any act, omission, policy, procedure, program, or service. This does not apply to public criticism that is otherwise prohibited by law. It is the request of the Commission that members of the public wishing to speak on item(s) on the agenda with a noticed Public Hearing hold their comments until the item(s) are presented for consideration. Speakers are encouraged to sign in. (Section 1. Subchapter A, Chapter 551, Government Code, Section 551.007)

No one spoke during Presentation of Citizens.

BUSINESS

- 1. Public hearing and consideration of approval of COA2021-0009: Application for Certification of Appropriateness for the demolition and removal of an existing mobile home and two accessory dwellings, and the removal of dead trees for property located at 28495 and 28491 Ranch Road 12, Dripping Springs, Texas. Applicant: Andrew Dodson, PE
 - **a. Presentation** No presentation was given.
 - **b. Staff Report** Keenan Smith presented the staff report which is on file. Howard Koontz, Planning Director and a certified arborist, presented a report on the existing trees and agreed with Mr. Smith that not all trees proposed for removal are dead. Staff recommends approval of the demolition and removal of structures, and postponement of the tree removal to allow the applicant to get an arborist's opinion regarding the health and wellness of trees proposed for removal, or approval of the removal of the trees in compliance with the Landscape Ordinance, meaning that the trees that are not dead can't be removed unless replaced or cash in lieu of replacement is paid. Staff also recommended that the trees on the north side of the property remain.
 - **c. Public Hearing** No one spoke during the Public Hearing.
 - **d. COA2021-0009** A motion was made by Vice Chair Erickson to approve COA2021-0009: Application for Certification of Appropriateness for the demolition and removal of an existing mobile home and two accessory dwellings, and to postpone consideration of the removal of dead trees to the January 13, 2022, regular meeting for property located at 28495 and 28491 Ranch Road 12, Dripping Springs, Texas. Commissioner Bobel seconded the motion which carried unanimously 4 to 0.
- 2. Public hearing and consideration of approval of COA2021-0008: Application for Certificate of Appropriateness to repaint an existing non-contributing residence for property located at 231 and 241 Haydon Lane, Dripping Springs, Texas. Applicant: Kert Planter and Kelly Cruse
 - **a. Presentation** No presentation was given.
 - **b. Staff Report** Keenan Smith presented the staff report which is on file.
 - **c. Public Hearing** No one spoke during the Presentation of Citizens.
 - **d. COA2021-0008** A motion was made by Commissioner Glosson-Needham to approve COA2021-0008: Application for Certificate of Appropriateness to repaint an existing non-contributing residence for property located at 231 and 241 Haydon Lane, Dripping Springs, Texas, to include the amended color Zircon for 231 Haydon Lane. Commissioner Bobel seconded the motion which carried unanimously 4 to 0.
- 3. Public hearing and consideration of approval of COA2021-0010: Application for Certificate of Appropriateness for the stabilization and adaptive reuse of existing dwelling and repurposing of existing shed as classrooms for a private school campus for property located at 519 Old Fitzhugh Road, Dripping Springs, Texas. *Applicant*:

- **a. Presentation** The applicant gave a presentation on the item
- **b. Staff Report** Keenan Smith presented the staff report. Staff recommends approval with the following conditions:
 - 1) Feasibility / Suitability for Adaptive Re-Use: Applicant and Design Team shall review the Adaptive Re-use concept for feasibility with the proposed educational use, consistent with Historic Preservation Goals. A Preliminary Code Analysis shall be performed, and findings & compliance strategies reviewed with Staff in a Pre-Development Conference prior to Site Development.
 - 2) Necessary Permits: Any and all required and applicable City of Dripping Springs Permits shall be obtained prior to beginning work (Site Development Permit; Building Permits at a minimum).
 - 3) Approval in Concept: Historic Preservation Commission Review & Approval is for Design Concept and COA determination only. City Staff shall review Site Development and Building Permit Submittal Documents for consistency with this COA, prior to issuance of those Permits.
 - 4) Case-Specific Historic Preservation Criteria:
 - a) **Brick Chimneys Preservation.** The two (2) existing brick chimneys shall be retained as distinctive stylistic features and examples of period craftsmanship and materials if at all possible, and their removal or alteration should be avoided. Stabilization and preservation strategies shall be reviewed and evaluated with Staff prior to Building Permits.
 - b) Window Repair or Replacement. Existing windows may be repaired or replaced so long as their distinguishing characteristics are retained (size, proportions, style & type). Provide preservation notes and/or "basis of design" window specifications on Permit Drawings.
 - c) Garage / Shed Repurposing. Existing Shed may be dismantled and reconstructed with a combination of new and repurposed materials as shown on Concept Elevations. General design characteristics shall remain consistent its historic character, and be context-sensitive and compatible (height, proportions, scale). Design development shall be reviewed with Staff prior to Building Permits.
- **c. Public Hearing** No one spoke during the Public Hearing.
- **d. COA2021-0010** A motion was made by Vice Chair Erickson to approve COA2021-0010: Application for Certificate of Appropriateness for the stabilization and adaptive reuse of existing dwelling and repurposing of existing shed as classrooms for a private school campus for property located at 519 Old Fitzhugh Road, Dripping Springs, Texas, with conditions as presented in the staff report. Commissioner Glosson-Needham seconded the motion which carried 3 to 0 to 1, with Commissioner Bobel recusing.

4. Discuss and consider possible action regarding the January 6, 2022, Historic Preservation Commission regular meeting schedule.

A motion was made by Vice Chair Erickson to reschedule the January 6, 2022, regular meeting to January 13, 2022. Commissioner Bobel seconded the motion which carried unanimously 4 to 0.

COMMITTEE REPORTS

- **5. Landscape Improvements Committee** No report at this time. *Commissioner Minnie Glosson-Needham*
- **6. Parking Lot Improvements Committee** No report at this time. *Commissioners Dean Erickson and Tim Brown*

EXECUTIVE SESSION

The Historic Preservation Commission for the City of Dripping Springs has the right to adjourn into executive session at any time during the course of this meeting to discuss any matter as authorized by Texas Government Code Sections 551.071 (Consultation with Attorney), 551.072 (Deliberations about Real Property), 551.073 Deliberations about Gifts and Donations), 551.074 Personnel Matters), 551.076 (Deliberations about Security Devices), and 551.086 (Economic Development). The Historic Preservation Commission for the City of Dripping Springs may act on any item listed in Executive Session in Open Session or move any item from Executive Session to Open Session for action.

The Commission did not meet in Executive Session.

UPCOMING MEETINGS

Historic Preservation Commission

January 2022 TBD February 3, 2022, at 4:00 p.m. March 3, 2022, at 4:00 p.m.

City Council Meetings

December 7, 2021, at 6:00 p.m. December 21, 2021, at 6:00 p.m.

ADJOURN

A motion was made by Commissioner Bobel to adjourn the meeting. Commissioner Glosson-Needham seconded the motion which carried unanimously 4 to 0.

This regular meeting adjourned at 5:06 p.m.



HISTORIC PRESERVATION MANUAL CERTIFICATE OF APPROPRIATENESS REVIEW

Date:	November 28, 2021
Project:	#28491-28495 RR-12- Mobile Home & Tree Removal Dripping Springs, TX 78620
Applicant:	Andrew Dodson, PE / 512-577-2077 for Uriegas Development
Historic Distric	et: Old Fitzhugh Road
Base Zoning:	CS + HO
Proposed Use: Submittals:	(Future Development- not known) (Topo & Tree Survey) Current Photographs □ Concept Site Plan □ Exterior Elevations N/A Color & Materials: Photos & Brochure Cut Sheets □ Sign Permit Application (if applicable) □ Building Permit Application (if applicable) □ Alternative Design Standards (if applicable)
with the City of REGULATIONS	eview has been conducted for the City of Dripping Springs to determine compliance and consistency Dripping Springs CODE OF ORDINANCES, Title 2 BUILDING AND DEVELOPMENT S, Chapter 24, BUILDING REGULATIONS, Article 24.07: HISTORIC PRESERVATION, Section TERIA FOR ISSUANCE OF CERTIFICATE OF APPROPRIATENESS."
	& Description: COA for Mobile Home & Tree Removal
☐ Preserv	vation \square Rehabilitation \square Restoration \square Reconstruction \square Protection & Stabilization
Review Summ	eary, General Findings: "Approval as Submitted" or "Approval with Conditions."
Gener	al Compliance Determination - Compliant

City of Dripping Springs
P.O. Box 384
Dripping Springs, Texas 78620
512-858-4725

Page 1 of 12

12

CERTIFICATE OF APPROPRIATENESS

Property Description: #28491 & 29495 RR-12

Estimated Date of Construction: (Mobile Home & Sheds- unknown)

Historic District Contribution: "Non-Contributing."

Historic Resource "Priority Rating:" "N/A- Not Rated."

Staff Review Summary:

Applicant is seeking COA for demolition & removal of an existing mobile home, some accessory structures (two (2) small storage sheds) and removal of numerous dead trees from the site.

1. **Mobile Home & Accessory Structure Removal:** No exceptions are taken, based on the unusable, dilapidated state and existing condition of the structures (see photos in Appendix).

Staff Recommendation: "Approve Removal of the Mobile Home and Accessory Structures."

2. **Tree Removal:** A total of forty (40) trees are listed on the submitted survey, of which thirty-four (34) are listed as "Dead" and two (2) are listed as "Sick" by the Surveyor. The Surveyor's Notes #2 states "... It is assumed that the entire tree is dead or dying. The true health of the trees should be determined by an arborist if necessary."

Existing Tree Health: Staff visited the site on 11/28/21 and conducted a review of existing conditions (see photos and Field Notes in Appendix), including both the structures and listed trees. Most of the "Dead" listed trees appeared to be in fact dead. However, a few (approx. six (6) +/-) "Dead" trees appeared to be sprouting at least some foliage (see Field Notes, Photos). Even so, the long-term viability of those trees remains questionable or uncertain in the absence of a certified arborists' assessment and report.

Trees & Elements to Remain: The survey and existing conditions review both confirm groupings of viable trees at the north end of the site, adjacent to the RR-12 traffic signal. These trees (tagged #2035, 2036, 2037, 2038) along with the existing "Split Rail" wood fence and the stone and wood "Welcome to Dripping Springs" monument sign, provide an important visual entry statement and identity to the Old Fitzhugh Rd. Historic District and will serve to buffer future development on the site. These elements should be preserved in future development plans.

Staff Recommendations / HPC Actions:

- 1. "Approve Removal of all 'Dead' Trees as listed on the survey."
- 2. (Alternatively): "Approve Conditional on Arborists' Report on Tree Health"
- 3. (Alternatively): "Postpone to Date Certain," or other Action-TBD

City of Dripping Springs
P.O. Box 384
Dripping Springs, Texas 78620
512-858-4725

Page 2 of 12

Please contact (512) 659-5062 if you have any questions regarding this review.



By: Keenan E. Smith, AIA



Existing Mobile Home / OFR Frontage / 28491 RR-12 / November 28, 2021

City of Dripping Springs P.O. Box 384
Dripping Springs, Texas 78620
512-858-4725



Existing Mobile Home / OFR Frontage / 28491 RR-12 / November 28, 2021

Page 4 of 12

14

15



Existing Storage Sheds / Side Yard / 28491 RR-12 / November 28, 2021



Trees # 2015, 2013 28491 & 28495 RR-12 / November 28, 2021

City of Dripping Springs
P.O. Box 384
Dripping Springs, Texas 78620
512-858-4725

Page 5 of 12



Existing Mobile Home / Tree # 2004 / RR-12 Frontage 28491 RR-12 / November 28, 2021

Page 6 of 12



Existing Conditions Review / Field Notes 28491 & 28495 RR-12 / November 28, 2021

Page 7 of 12



Existing Mobile Home / Tree # 2007 28491 RR-12 / November 28, 2021

Page 8 of 12



Existing Mobile Home / Trees # 2005, 2006, 2007, 28491 RR-12 / November 28, 2021

Page 9 of 12

19



 $Trees \, \# \, 2012, 2009, 2010, 2011, 2014 \, / \, Storage \, Sheds$ 28491 RR-12 / November 28, 2021



Existing Split Rail Fence @ OFR Frontage / Trees # 2016, 2017, 2018, 2019, 2020, 2021 28495 RR-12 / November 28, 2021

Page 11 of 12



Existing Split Rail Fence / "Welcome" Monument Sign @ RR-12 / Trees # 2035, 3036, 2037, 2038 28495 RR-12 / November 28, 2021

City of Dripping Springs

P.O. Box 384
Dripping Springs, Texas 78620
512-858-4725

Page 12 of 12

22



APPLICATION FOR CERTIFICATE OF APPROPRIATENESS

Name of Applicant: ANDREW DODSON, PE
Mailing Address: 36/ Middle Creek, Budg
Phone Number: 512-748-3253 Email Address: DODSONCIVIL Degma
Name of Owner (if different than Applicant): URIEGAS DEVELOP MENT, LL
Mailing Address: 3304 ARROWHEAD CIR, ROUND ROCK TX
Phone Number: 512-577-2077
Address of Property Where Structure/Site Located: 28495 \$ 28491
RANCH ROAD 12, Dripping Springs TX 78620
District Located or Landmark: Mercer Street Old Fitzhugh Road Hays Street
District Located or Landmark: Mercer Street Old Fitzhugh Road Hays Street Individual Landmark (Not in an Historic District)
☐ Individual Landmark (Not in an Historic District)
☐ Individual Landmark (Not in an Historic District) Zoning Classification of Property:
☐ Individual Landmark (Not in an Historic District)
Individual Landmark (Not in an Historic District) Zoning Classification of Property:
☐ Individual Landmark (Not in an Historic District) Zoning Classification of Property:
Individual Landmark (Not in an Historic District) Zoning Classification of Property: Proposed Use of Property (reference Land Use Chart in Zoning Ordinance): Professional / Retail (future) Description of Proposed Work:
Individual Landmark (Not in an Historic District) Zoning Classification of Property: Proposed Use of Property (reference Land Use Chart in Zoning Ordinance): Professional / Retail (future) Description of Proposed Work:
Individual Landmark (Not in an Historic District) Zoning Classification of Property: Proposed Use of Property (reference Land Use Chart in Zoning Ordinance): Professional / Retail (Guture)

Description of How Proposed Work will be in Character with Architectural and/or Historical Aspect of Structure/Site and the Applicable Zoning Requirements:
Proposed work will unhance character
by eliminating nuisanu structures and
dead trees to improve character of this end
of Historia District
Estimated Cost of Proposed Work: \$5000
Intended Starting Date of Proposed Work: Immediately upon approval
Intended Completion Date of Proposed Work: Feb 15, 2027 if possible
ATTACH THE FOLLOWING DOCUMENTS (in a form acceptable to the City): Current photograph of the property and adjacent properties (view from street/right-of-way)
□ Concept Site Plan: A drawing of the overall conceptual layout of a proposed development, superimposed upon a topographic map or aerial photo which generally shows the anticipated plan of development evisit superimposed.
☐ Elevation drawings/sketches of the proposed changes to the structure/site
☐ Samples of materials to be used
☐ Color chips of the colors which will be used on the structure (if applicable)
☐ Sign Permit Application (if applicable)
☐ Building Permit Application (if applicable)
Application for alternative exterior design standards and approach (if applicable)
☐ Supplemental Design Information (as applicable)
June 11/2/21
Signature of Applicant Date
Got Sim Ulux's 11-08-2021
Signature of Property Owner Authorizing the Proposed Work Date



November 12, 2021

City of Dripping Springs Development Services

RE: Certificate of Appropriateness for 28491 & 28495 RR 12, Dripping Springs

Uriegas Development does hereby request approval of a Certificate of Appropriateness for the above referenced properties located in the Historic District of the City of Dripping Springs. The properties are the most northern end of the district located at the intersection of RR 12 and Old Fitzhugh Road.

The properties currently have an empty mobile home, some accessory structures and numerous dead trees. We have attached a copy of the survey showing existing conditions present on site along with a current tree survey. This application simply requests permission to remove the mobile home, other structures and haul off and removal of all the dead trees. The trees currently present health and safety risks for the site and would help prevent spreading of disease to other neighboring trees.

No other development is currently proposed for the site. Just removal of the unsightly items.

We have also attached photographs of the property for your reference.

Sincerely,

Andrew Dodson, PE Dodson Civil Group, LLC

Andrew Dodson











LEGAL DESCRIPTION:

BEING A 0.71 ACRE TRACT OF LAND, BEING ALL OF A CALLED 0.38 ACRE TRACT OF LAND (TRACT 1), MORE OR LESS, OUT OF THE PHILIP A. SMITH SURVEY NO. 26, ABSTRACT NO. 415, IN HAYS COUNTY, TEXAS, BEING THE SAME PROPERTY CONVEYED IN WARRANTY DEED RECORDED IN VOLUME 2057, PAGE 7, OFFICIAL PUBLIC RECORDS, HAYS COUNTY, TEXAS; AND BEING ALL OF A CALLED 0.34 ACRE TRACT OF LAND (TRACT 2), MORE OR LESS, OUT OF THE PHILIP A. SMITH SURVEY NO. 26, ABSTRACT NO. 415, IN HAYS COUNTY, TEXAS, BEING THE SAME PROPERTY CONVEYED IN WARRANTY DEED RECORDED IN VOLUME 2495, PAGE 851, OFFICIAL PUBLIC RECORDS, HAYS COUNTY, TEXAS

TITLE COMMITMENT NOTES:

COMMITMENT FOR TITLE INSURANCE PREPARED BY FIDELITY NATIONAL TITLE INSURANCE COMPANY, GF. NO. 21-2053-C, EFFECTIVE DATE OF APRIL 15th, 2021, AND ISSUED ON MAY 6th,

THE SURVEYOR HAS RELIED SOLELY UPON SAID TITLE COMMITMENT FOR THE DEPICTION OF EASEMENTS, RESTRICTIONS AND OTHER MATTERS AFFECTING THIS PROPERTY. NO ADDITIONAL RESEARCH WAS PERFORMED FOR THE PURPOSE OF THIS SURVEY. ITEMS LISTED ARE WORDED ACCORDING TO SAID TITLE COMMITMENT, FOLLOWED BY SURVEYORS NOTES SHOWN IN BRACKETS [].

10 E. EASEMENT GRANTED TO SOUTHWESTERN STATES TELEPHONE CO., DATED NOVEMBER 4, 1959, RECORDED IN VOLUME 187, PAGE 488, OF THE DEED RECORDS OF HAYS COUNTY, TEXAS. [DOES NOT AFFECT]

10 F. EASEMENT GRANTED TO DRIPPING SPRINGS WATER SUPPLY CORPORATION, DATED FEBRUARY 11, 1964, RECORDED IN VOLUME 199, PAGE 562, OF THE DEED RECORDS OF HAYS COUNTY, TEXAS. [POSSIBLY SUBJECT TO, EASEMENT DOCUMENT LACKS THOROUGH DESCRIPTION. POSSIBLY ALONG WEST BOUNDARY LINE]

10 G. THE LIABILITY, IN SO FAR AS COVERAGE OF THE MOBILE HOME OR MANUFACTURED HOUSING, IS ONLY EFFECTIVE AS LONG AS THE MOBILE HOME OR MANUFACTURED HOUSING REMAINS AFFIXED TO THE REAL PROPERTY DESCRIBED ON SCHEDULE "A" HEREOF. (TRACT 2)

10 H. NO LIABILITY IS ASSUMED OF THE LOCATION OF OVERHEAD ELECTRIC AND POWER POLE(S), WITHIN THE BOUNDARY OF SUBJECT PROPERTY AND BEING SITUATED OUTSIDE ANY DESIGNATED EASEMENT, TOGETHER WITH ALL EASEMENT RIGHTS APPURTENANT THERETO, AS SHOWN ON SURVEY DATED MAY 4, 2021, PREPARED BY AARON MICAH REYNOLDS, REGISTERED PROFESSIONAL LAND SURVEYOR NO. 6644. (TRACT 2)

10 I. NO LIABILITY IS ASSUMED BY REASON OF THE ENCROACHMENT AND/OR PROTRUSION OF FENCES INTO OR OUTSIDE THE BOUNDARY LINE OF SUBJECT PROPERTY, TOGETHER WITH ANY ASSERTION OF OWNERSHIP OF LAND LYING BETWEEN SAID FENCES AND THE BOUNDARY LINES OF SUBJECT PROPERTY, AS SHOWN ON SURVEY DATED MAY 4, 2021, PREPARED BY AARON MICAH REYNOLDS, REGISTERED PROFESSIONAL LAND SURVEYOR NO. 6644, (OTP ONLY) (TRACT 2)

BASIS OF BEARING IS THE TEXAS COORDINATE SYSTEM, SOUTH CENTRAL ZONE (4204), NORTH AMERICAN DATUM 1983 (NAD83), NAVD88, GEIOD18. ALL COORDINATE VALUES AND DISTANCES SHOWN ARE GRID VALUES AND MAY BE CONVERTED TO GROUND BY USING A COMBINED SCALE FACTOR OF 1.00007666. UNITS: US SURVEY FEET.

CONTOUR INTERVAL: 1 FOOT

ROAD 12. [SHOWN HEREON]

BENCHMARK #200

ELEVATION: 1207.58' DESCRIPTION: RR SPIKE IN CORNER OF ASPHALT DRIVEWAY LOCATED APPROXIMATELY 282.5 FEET SOUTHEAST FROM THE INTERSECTION OF OLD FITZHUGH ROAD AND RANCH

TREE SURVEY NOTE:

FLOODPLAIN NOTE

THE CANOPY/ROOT ZONE (RZ) SHOWN HEREON WERE DETERMINED BY USING THE FORMULA OF TREE DIAMETER (IN INCHES) \times 2 = CANOPY/ROOT ZONE (IN FEET). MULTI-TRUNK TREE DIAMETER WAS DETERMINED BY THE SUM OF THE PRIMARY TRUNK DIAMETER (IN INCHES) PLUS HALF THE DIAMETER (IN INCHES) OF EACH ADDITIONAL TRUNK. MULTI-TRUNK TREES ARE IDENTIFIED IN THE COLUMN LABELED "MT".

SEE SURVEYOR'S NOTE #2.

THIS PROPERTY IS LOCATED WITHIN UNSHADED ZONE "X", AS SHOWN ON F.I.R.M. PANEL NO. 48209C0105F, HAYS COUNTY, TEXAS DATED SEPTEMBER 2nd, 2005. PER FEMA, UNSHADED ZONE "X" IS DESIGNATED AS A MINIMAL FLOOD HAZARD AREA.

THIS FLOOD STATEMENT DOES NOT IMPLY THAT THE PROPERTY AND/OR THE STRUCTURES THEREON WILL BE FREE FROM FLOODING OR FLOOD DAMAGE. THIS FLOOD STATEMENT SHALL NOT CREATE LIABILITY ON THE PART OF THE SURVEYOR.

SURVEYOR'S NOTES:

1. PIPE MATERIAL IN SANITARY/WASTEWATER MANHOLES IS UNKNOWN, POSSIBLY

2. CANOPY/ROOT ZONE OF DEAD OR SICK TREES SHOWN HEREON IS STRICTLY GRAPHICAL. IT IS ASSUMED THAT THE ENTIRE TREE IS DEAD OR DYING. THE TRUE HEALTH OF THE TREES SHOULD BE DETERMINED BY AN ARBORIST IF NECESSARY. 3. RECORD BEARINGS AND DISTANCES ARE PROVIDED IN PARENTHESES.

TREE TABLE


TAG	TRUNK DIA(IN)	CANOPY (FT)	SPECIES	MT (IN)
2000	12	, ,	LIVE OAK	DEAD
2001	19		LIVE OAK	DEAD
2002	9		LIVE OAK	DEAD
2003	14		LIVE OAK	DEAD
2004	22		LIVE OAK	DEAD
2005	18		LIVE OAK	DEAD
2006	13		LIVE OAK	DEAD
2007	15		LIVE OAK	DEAD
2008	22	44	WHITE ASH	SICK
2009	8		LIVE OAK	DEAD
2010	14		LIVE OAK	DEAD
2011	10		LIVE OAK	DEAD
2012	19		LIVE OAK	DEAD
2013	18		LIVE OAK	DEAD
2014	18		LIVE OAK	DEAD
2015	20		LIVE OAK	DEAD
2016	10		LIVE OAK	DEAD
2017	18		LIVE OAK	DEAD
2018	10		LIVE OAK	DEAD
2019	18		LIVE OAK	DEAD
2020	18		LIVE OAK	DEAD
2021	13		LIVE OAK	SICK
2022	18		LIVE OAK	DEAD
2023	18		LIVE OAK	DEAD
2024	10		LIVE OAK	DEAD
2025	9		LIVE OAK	DEAD
2026	12		LIVE OAK	DEAD
2027	15		LIVE OAK	DEAD
2028	12		LIVE OAK	DEAD
2029	18		LIVE OAK	DEAD
2030	15		LIVE OAK	DEAD
2031			LIVE OAK	DEAD
2032	9		LIVE OAK	DEAD
2033	8		LIVE OAK	DEAD
2034	9		LIVE OAK	DEAD
2035	14	28	LIVE OAK	10 8
2036	11	22	LIVE OAK	
2037	20	40	LIVE OAK	14 12
2038		28	LIVE OAK	
2039	11		LIVE OAK	DEAD

O.71 ACRE TOPOGRAPHIC, TREE & BOUNDARY SURVEY DRIPPING SPRINGS HAYS COUNTY, TEXAS

Date: 07/19/2021 GF No. 21-2053-C

Job No. 0022-HY415A Scale: 1"=30' Size: 22x34 Address: OLD FITZHUGH ROAD Drawn By: *TLH* City, State DRIPPING SPRINGS, TX Zip: 78620 Rev: -GARRETT CAVAIUOLO LAND SURVEYOR 32 Pink Granite Blvd, Dripping Springs, TX 78620 Mobile: 737-202-8333

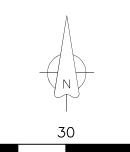
nail: GarrettRPLS@Outlook.com

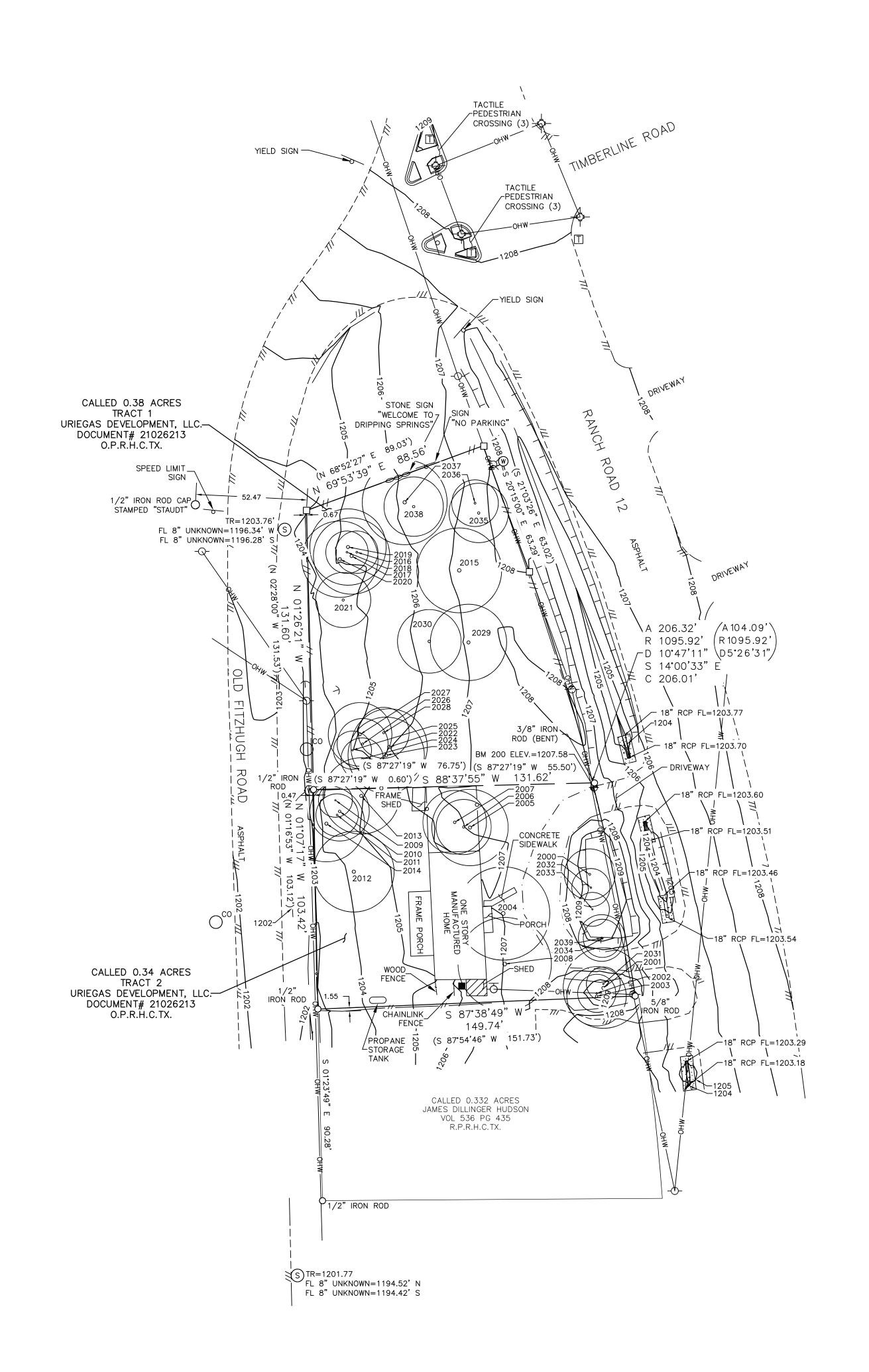



SURVEYOR'S CERTIFICATE: TO: FIDELITY NATIONAL TITLE INSURANCE COMPANY & URIEGAS DEVELOPMENT, LLC HEREBY CERTIFY THIS SURVEY WAS MADE ON THE GROUND. AND THAT THIS PLAT CORRECTLY REPRESENTS THE FACTS FOUND AT THE TIME OF SURVEY AND THAT THIS PROFESSIONAL SERVICE CONFORMS TO THE TEXAS SOCIETY OF PROFESSIONAL URVEYORS STANDARDS AND SPECIFICATIONS FOR A CATEGORY 6 CONDITION II OPOGRAPHIC AND CATEGORY 1B STANDARD LAND SURVEY.

REGISTERED PROFESSIONAL LAND SURVEYOR TEXAS REGISTRATION NO. 6714

TBPELS FIRM REG. NO. 10194678








Item 2.

GARNETT



R.P.R.H.C.TX.

O.P.R.H.C.TX.

TOP OF RIM

REAL PROPERTY RECORDS

HAYS COUNTY, TEXAS OFFICIAL PROPERTY RECORDS

HAYS COUNTY, TEXAS

29



HISTORIC PRESERVATION MANUAL CERTIFICATE OF APPROPRIATENESS REVIEW

Date:	January 4, 2022		
Project:	340 Bluff Street, Dripping Springs, TX 78620		
Applicant:	Colt Clements (512) 808-6438		
Historic District	t: Hays Street Historic District		
Base Zoning:	SF-4-HO		
Proposed Use:	Residential- (existing use unchanged)		
Submittals:	Current Photograph Concept Site Plan Exterior Elevations Color & Materials Samples - Photomontage		

The following review has been conducted for the City of Dripping Springs to determine compliance and consistency with the City of Dripping Springs CODE OF ORDINANCES, Title 2 BUILDING AND DEVELOPMENT REGULATIONS, Chapter 24, BUILDING REGULATIONS, Article 24.07: HISTORIC PRESERVATION, Section 24.07.014: "CRITERIA FOR ISSUANCE OF CERTIFICATE OF APPROPRIATENESS."

Project Type & Description:

"Rehab Existing Dwelling & New Residential Addition." Existing residence is a Contributing Resource and Medium Preservation Priority in the Hays St. Historic District.

Review Summary, General Findings: "Approval with Conditions as Submitted"

General Compliance Determination- ☐ Compliant ☐ Non-Compliant ☐ Incomplete

1) **Conditions of Approval:** Any and all required and applicable City of Dripping Springs Building Permits shall be obtained prior to beginning work (Coordinate with Building Dept).

City of Dripping Springs
P.O. Box 384
Dripping Springs, Texas 78620
512-858-4725

Page 1 of 11

CERTIFICATE OF APPROPRIATENESS:

Historic Resource Background / Survey Information:

#340 Bluff St. (1-Sty brick / 975 sf +/- Mid-Twentieth Century Ranch Style Dwelling) ca. 1945-65:

A Contributing Resource and a Medium Preservation Priority.

"... the Hays Street neighborhood contains and substantial number of historic-age homes dating from circa 1900 to circa 1965. ... Homes dating from the 1950's and 1960's are more often built of brick (veneer) with single-story horizontal form, low pitched roofs, and integrated garages characteristic of midtwentieth century Ranch Style architecture."

"Hays Street Neighborhood:

The Hays Street neighborhood survives today as a recognizable residential remnant dating from the city's earliest phases of planning and development. That survival is remarkable given that U.S. Highway 290 construction isolated this neighborhood from the remainder of the original; city grid and prompted an ongoing pattern of post-1965 alterations and commercial developments along its U.S. Highway 290 and Ranch Road 12 margins. While the lots and blocks internal to the neighborhood have seen an increasing number of residential additions and alterations, especially in recent years, properties with surviving historic-age dwellings constitute a majority of the developed properties in the area (e.g. 14 dwellings identified, including #340 Bluff St.). Each of these historic-age buildings retains a moderate to high level of architectural integrity and thus qualify as contributing elements"

(Source: Roark Foster Consulting-Historic District Assessment Memo: 10/13/2014)

* * *

Staff Review Summary:

"Rehabilitation of Existing Dwelling and a Residential Addition"

The COA scope of work takes advantage of the large lot area and a small existing building footprint. It proposes an expansive residential addition of infill new construction located adjacent and attached to the existing dwelling. The expanded complex will serve as a private family residence with Guest facilities.

City of Dripping Springs
P.O. Box 384
Dripping Springs, Texas 78620
512-858-4725

Page 2 of 11

Development Program: The building area schedule calls for 2,918 sf of new conditioned space to be added to the approx. 969 sf of conditioned space in the existing dwelling, for a total of 3,888 sf of conditioned space, plus unconditioned Garage, Outdoor Living and Porch spaces.

Existing Dwelling: The existing 1-sty brick Ranch Style dwelling, with its full-width front porch will be preserved, rehabilitated, and converted into a Guest space. The old house will be joined to the new 1- and 2-sty Addition adjacent to it, and a new asphalt shingle roof will replace and match the existing, in-kind.

The existing original brick veneer may be cleaned (gentle surface cleaning methods shall be used, no sandblasting or damaging cleaning techniques; painting of any masonry is disallowed by City Ordinance).

Existing windows and doors are proposed to remain; and maintenance and any necessary repairs are encouraged. Future window replacement (if considered) would require a separate COA. They can be upgraded type with glazing & details for thermal efficiency but must maintain historic look & feel.

Miscellaneous minor repairs to carpentry, wood siding, eaves, trims, etc (w/in kind materials) are also encouraged and covered by the scope of this approval. Repainting of eave fascia, trim, doors, porch ceilings and the existing wrought iron porch columns will be replaced with new painted wood columns.

New Residential Addition: The proposed new infill addition is sited to avoid existing trees and provides for a side-entry Garage. The massing scheme is organized horizontally and vertically to accommodate the Applicant's building program requirements and living spaces. New exterior materials include painted stucco and an asphalt shingle roof to match the existing dwelling.

Color Palette: The proposed Color Palette for painted elements conforms to City guidelines (rustic muted Earth Tones, where doors and trim colors are allowed in a full range of hues). The proposed approach will work to tie new and old together:

New Addition:

- o Stucco: "Main Body" color (SW 7008 "Alabaster"- white/off white family) to match siding color of existing house... satisfies "Muted Rustic Earth Tones" guideline
- o Doors & Trim: are "accents" and thus can be "Any Hue" (requires approval) ...
- The "Black Door" color of existing dwelling (SW 7069 "Iron Ore") is acceptable for trim... matches a trend we are seeing & have approved elsewhere in Hays St...

• Existing Dwelling:

- o Brick must remain original & unpainted by City Ordinance.
- o Carport & Wall Siding: repaint in same or sim. color (SW 7008 "Alabaster") this matches/harmonizes/unifies w/ New Addition Stucco (see above) ...
- O Doors & Trim: Can stay as existing e.g. "Black Door" (SW 7069 "Iron Ore") ... new porch columns are also seen as trim items, and may match...helping unify the whole.

Trees: All significant existing will be preserved, including sizable hardwoods in the front and back yards.

Landscape Amenities: An existing low rock wall in front will be preserved, defining the yard, and maintaining the historic Streetscape character.

Overall Compatibility: Staff finds that the proposed design approach preserves the contribution this resource makes to the district, complies with applicable Standards, and is appropriate and consistent with the scale and character of the Hays St. Historic District.

"Staff Findings & Recommendations Summary"

- 1) **Findings for "Appropriateness."** Staff finds the approach, design program & proposal to be consistent with the vision, development guidelines and standards established for the **Hays St. Historic District** (see detailed Compliance Review below).
- 2) **Approval with Conditions** is recommended. Any Construction Documents submitted shall be reviewed for consistency with this COA prior to issuance of Building Permits (Condition of Approval).

* * *

"Hays Street Design and Development Standards"

Compliance Review / Statement: The proposed scope of work as described in the Application and submitted information is found to be appropriate and consistent with applicable design and development standards (Comparative Summary Below), and "Approval with Conditions" is therefore recommended.

Character/Vision: Consistent: "Neighborhood Preservation; Adaptive Re-Use; Landscape / Streetscape / Tree Preservation."

Design Principles: Consistent: "Protect Historic Neighborhood Scale & Character."

Preferred Uses: Consistent: "Residential Rehab & Infill @ Hays St. (neighborhood)"

Site Planning & Building Placement: Consistent- (New) Addition is sited facing Local Street; Setbacks comply.

Parking Arrangement: Consistent- Existing Carport is preserved + (New) Residential Garage added.

Building Footprint / Massing / Scale: Consistent- (Existing) Building Footprint < 5,000 sf max. contiguous footprint; Massing Increments < 3,500 sf. Building Height: 1-2sty complies.

Street Frontage / Articulation: Consistent- Addition Frontage < 40'max. articulation increments.

Porches: Consistent- (Existing) full-width porch > 50% of total frontage.

City of Dripping Springs
P.O. Box 384
Dripping Springs, Texas 78620
512-858-4725

Page 4 of 11

33

Roofs: Consistent: New Asphalt Roof to be Replace existing "In-Kind" w/color & shingles to match.

Materials: Consistent: Maintain Existing Historic (Brick Masonry, wood porch structures and trim); New Addition-Stucco. OK.

Color Palette: Consistent: Muted, rustic Earth Tones (building body & painted elements); Entry Doors (including Garage) & Trim elements unified color, with a full range of hues allowed. OK.

Tree Preservation: Consistent: Heritage Trees over + 24" to be preserved.

Landscape Features: Consistent: Stone Wall @ Front preserved.

* * *

<u>CRITERIA FOR CERTIFICATE OF APPROPRIATENESS</u> (SECTION 24.07.014)

(a)	STANDARDS & DESIGN GUIDELINES OBSERVED: Project is guided by applicable Historic Preservation Standards and Design Guidelines.		
	See detailed summary above. ☐ Compliant ☐ Non-Compliant ☐ Not Applicable		
(b)	MINIMAL ALTERATION: Reasonable efforts made to adapt property requiring minimal alteration of building, structure, object site & environment.		
	☐ Compliant ☐ Non-Compliant ☐ Not Applicable		
(c)	ORIGINAL QUALITIES PRESERVED: Distinguishing original qualities or characteristics not destroyed. Removal or alteration of historic material or distinguishing architectural features avoided.		
	☐ Compliant ☐ Non-Compliant ☐ Not Applicable		
(d)	PERIOD APPROPRIATENESS : Buildings, structures, objects, sites recognized as products of their own time. Alterations without historic basis or creating an earlier appearance discouraged.		
	☐ Compliant ☐ Non-Compliant ☐ Not Applicable		
(e)	CUMULATIVE & ACQUIRED SIGNIFICANCE:		

City of Dripping Springs
P.O. Box 384
Dripping Springs, Texas 78620
512-858-4725

Page 5 of 11

	• •	uired and contributing significance are recognized and			
	respected.	Compliant	☐ Non-Compliant		Not Applicable
(f)	DISTINCTIVE STYLISTIC FEA Distinctive stylistic and characterist retained where possible.				ftsmanship are
		Compliant	☐ Non-Compliant		Not Applicable
(g)	DETERIORATED ARCHITECT Deteriorated architectural features re reflect replaced materials. Repair of conjecture or material availability.	epaired rath	ner than replaced. Nec		
		Compliant	☐ Non-Compliant		Not Applicable
(h)	NON-DAMAGING SURFACE C Surface Cleaning Methods prescribe damaging cleaning methods.			andb	lasting or other
	damaging creating methods.	Compliant	☐ Non-Compliant		Not Applicable
(i)	ARCHEOLOGICAL RESOURCE Reasonable efforts made to protect adjacent to project.			rces a	iffected by, or
		Compliant	☐ Non-Compliant		Not Applicable
(j)	CONTEMPORARY DESIGN- Contemporary alterations & addition or cultural material and are compating of the property, neighborhood, or en	ns do not do	estroy significant histo e size, scale, color, ma	orical	, architectural,
		Compliant	☐ Non-Compliant		Not Applicable
(k)	RETROVERSION- ESSENTIAL Future removal of new additions & building, structure, object, or site un	alterations	will leave the essentia		
		Compliant	☐ Non-Compliant		Not Applicable
(l)	PAINT COLORS- HISTORICAL Paint colors based on duplications o		by historical, physica	l, or p	pictorial
	evidence, not conjecture.	Compliant	☐ Non-Compliant		Not Applicable

Page 6 of 11

(m)	HISTORIC DISTRICT CONTEXT- OVERALL COMPATIBILITY: Construction plans are compatible with surrounding buildings and environment vis. height, gross volume, and proportion.		
	□ Compliant □ Non-Compliant □ Not Applicable		
APPLIC	CATION FOR CERTIFICATE OF APPROPRIATENESS (SECTION 24.07.015)		
(g)	EXPEDITED PROCESS FOR SMALL PROJECTS: ELIGIBILITY = "Not Eligible" Expedited process for small projects (cumulative costs > \$10,000); must be "No" to all:		
	Building Footprint Expansion/Reduction? Façade Alterations facing Public Street or ROW? Color Scheme Modifications? Substantive/Harmful Revisions to Historic District? Yes No		
	* * *		
Please c	contact (512) 659-5062 if you have any questions regarding this review.		
	- Julian		
	Keenan E. Smith, AIA Historic Preservation Consultant		
(Append	dix: Location Map, Existing Conditions Photos)		

Page 7 of 11

Google Maps

Coogle Maps

Application Strong Company C

#340 Bluff St. –Location Map (Google Maps)

KES- 1/4/22







#340 Bluff St. –Front of Property / Carport & Porch (Existing)

Photos- 1/4/2

City of Dripping Springs
P.O. Box 384
Dripping Springs, Texas 78620
512-858-4725

Page 9 of 11







#340 Bluff St. - South & Rear Elevations (Existing)

Photos- 1/4/22

City of Dripping Springs
P.O. Box 384
Dripping Springs, Texas 78620
512-858-4725









#340 Bluff St. –Rear of Property; North Elevation & Pole Barn (Existing)

Photos- 1/4/22

City of Dripping Springs
P.O. Box 384
Dripping Springs, Texas 78620
512-858-4725

Item 3.



CITY OF DRIPPING SPRINGS

PHYSICAL: 511 Mercer Street • MAILING: PO Box 384

Dripping Springs, TX 78620

• 512.858.4725 • www.cityofdrippingsprings.com

CERTIFICATE OF APPROPRIATENESS APPLICATION

District Located or La	ndmark: ☐ Mercer Street ☐ Old Fitzhugh Road ■ Hays Street
	☐ Individual Landmark (Not in an Historic District)
	CONTACT INFORMATION
APPLICANT NAME: Colt Clements	\$
STREET ADDRESS: 221 Running D	Deer Ln, Dripping Springs, TX 78620
PHONE: 512-808-6438	EMAIL: coltclements@gmail.com
OWNER NAME (if different than App	licant):
	EMAIL:
Address of Property (Structure/Site	PROJECT INFORMATION Location): 340 S Bluff St
Zoning Classification of Property: $\underline{\mathbb{M}}$	F
	perty/ Proposed Work: Proposed use is single family residential.
Proposed work is to increase	the size of the current structure.
Description of How Proposed Work Structure/Site and the Applicable Zo	will be in Character with Architectural and/or Historical Aspect of Consulted with city architect to incorporate the
following elements from historic gu	idelines: residential use, property setbacks, side entry garage,
large porch, matching shingle and	paint colors, hipped roof with similar/matching pitches. Proposed
structure location was chosen as to	not cut down any trees nor affect the front of the existing structure.
Estimated Cost of Proposed Work:	6600,000
Intended Start Date of Work: Feb 2	2022 Intended Completion Date of Work: Feb 2023

CERTIFICATE OF APPROPRIATENESS SUBMITTAL CHECKLIST

CHECKLIST					
Staff	Applicant				
		Current photograph of the property and adjacent properties (view from street/right-of-way)			
		Concept Site Plan: A drawing of the overall conceptual layout of a proposed development, superimposed upon a topographic map or aerial photo which generally shows the anticipated plan of development			
		Elevation drawings/sketches of the proposed changes to the structure/site			
		Samples of materials to be used			
		Color chips of the colors which will be used on the structure (if applicable)			
		Sign Permit Application (if applicable)			
		Building Permit Application (if applicable)			
		Application for alternative exterior design standards and approach (if applicable)			
		Supplemental Design Information (as applicable)			
		Billing Contact Form			

Colt Clements	12/13/2021	
SIGNATURE OF APPLICANT DocuSigned by:	Date	_
Colt Clements	12/13/2021	
SIGNATURE OF PROPERTY OWNER AUTHORIZING THE WORK	Date	_

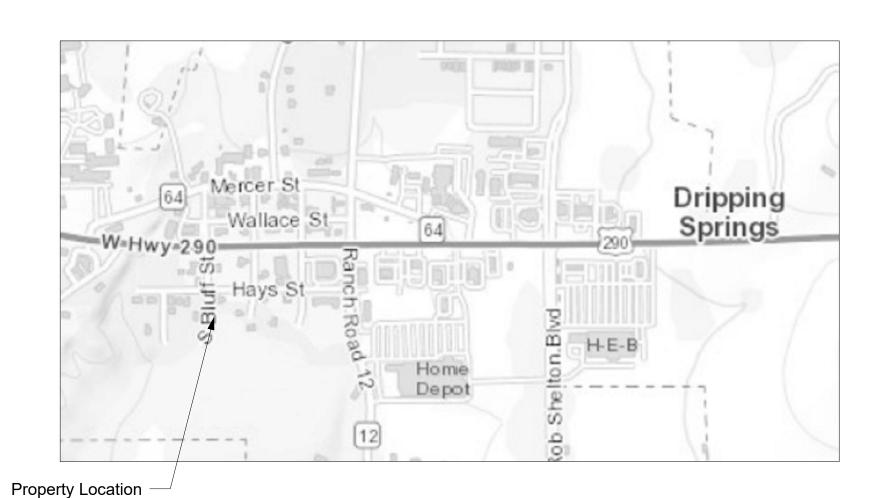
**************************************	OUT BY CITY STAFF*************
Date Received:	Received By:
Project Eligible for Expedited Process: ☐ Yes ☐ No	
Action Taken by Historic Preservation Officer: Approve	ed 🗆 Denied
SIGNATURE OF HISTORIC PRESERVATION OFFICER	DATE
Date Considered by Historic Preservation Commission (if	required):
☐ Approved ☐ Denied	
☐ Approved with the following Modifications:	
Historic Preservation Commission Decision Appealed by A	pplicant: 🗆 Yes 🗆 No
Date Appeal Considered by Planning & Zoning Commissio	n (if required):
☐ Approved ☐ Denied	
☐ Approved with the following Modifications:	
Planning & Zoning Commission Decision Appealed by App	licant: ☐ Yes ☐ No
Date Appeal Considered by City Council (if required):	
☐ Approved ☐ Denied	
☐ Approved with the following Modifications:	

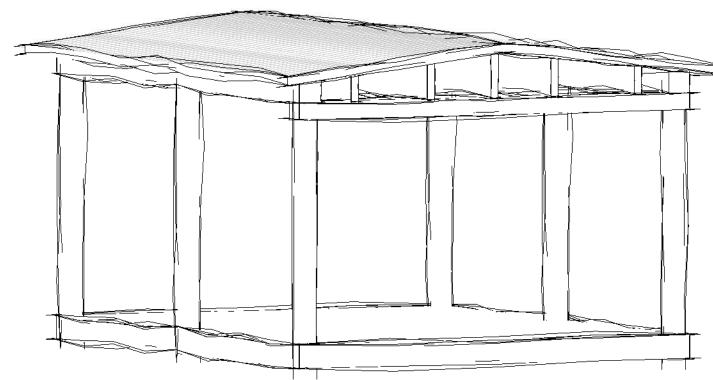
Submit this application to City Hall at 511 Mercer St. /P.O. Box 384, Dripping Springs, TX 78620. Call City Hall at (512)858-4725 if you have questions regarding this application.

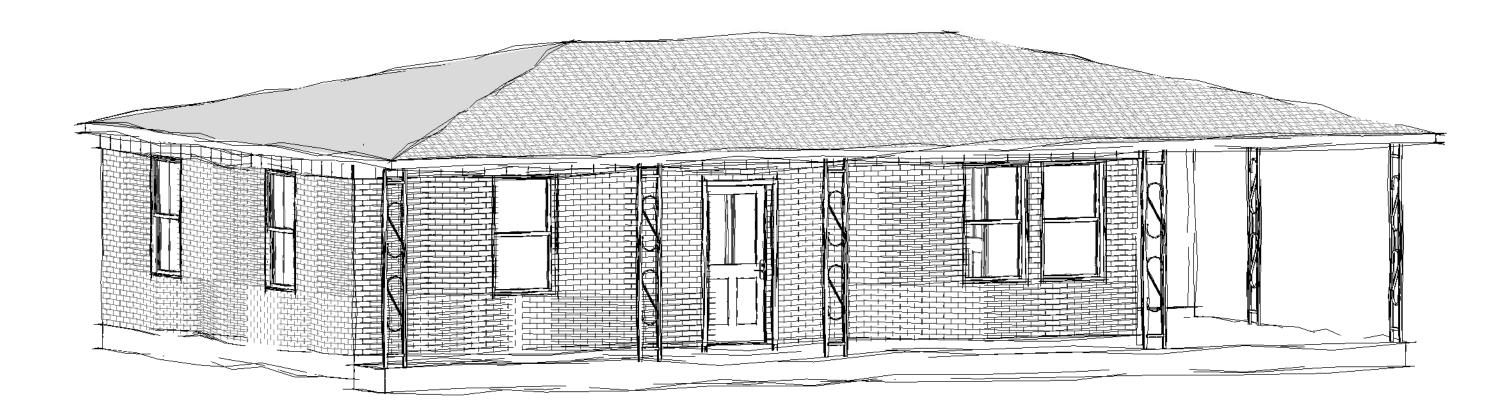
CLEMENTS REMODEL PLAN 340 BLUFF STREET DRIPPING SPRINGS, TX 78620

PROJECT SCOPE:

THIS PROJECT CONSISTS OF THE CONSTRUCTION OF SINGLE FAMILY RESIDENCE TOTALING 5821 SQ. FT. (GSF) ON 0.43 ACRE SITE. THE TOTAL IMPERVIOUS COVER IS 26%.







VICINITY MAP

DESIGN STANDARD: <u>CITY OF DRIPPING SPRINGS STANDARD CODE</u>

INTENDED USE: SIGNLE FAMILY RESIDENCE

CONSTRUCTION CLASSIFICATION: <u>TYPE - V</u>
BUILDING FIRE AREA: <u>5821 S.F.</u>

BUILDING FIRE AREA. 3021 3.F

CITY OF DRIPPING SPRINGS CODES

2018 - INTERNATIONAL BUILDING CODE

2018 - INTERNATIONAL ENERGY CODE

2018 - INTERNATIONAL FIRE CODE

2018 - INTERNATIONAL RESIDENTIAL CODE

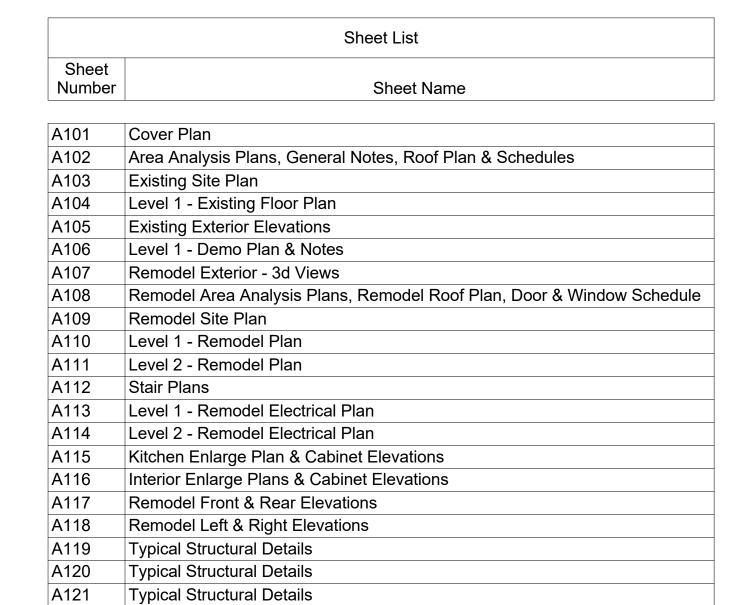
2018 - INTERNATIONAL PROPERTY MAINTENANCE CODE

2018 - INTERNATIONAL MECHANICAL CODE

2010 INTERNATIONAL BLUMBING CORE

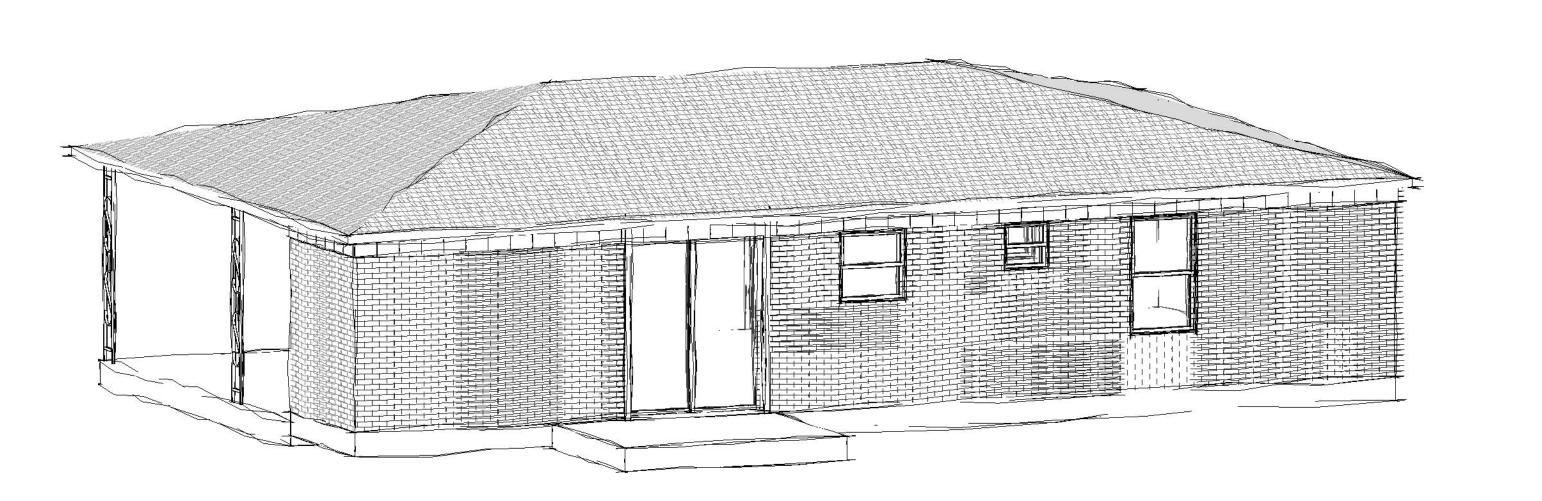
2018 - INTERNATIONAL PLUMBING CODE

2017 - NATIONAL ELECTRICAL CODE



A122 Remodel Interior - 3d Views

Grand total: 22



ARELLANO
CUSTOM DESIGNS

A I American Institute
of Building Design

Office: (830) 201-4586
Email:
info@acustomd.com

MEMBER

B D

AMERICAN INSTITUTE of
BUILDING DESIGN

The drawings, specifications, ideas, designs, and arrangements presented herein are and shall remain the property of ACD. No part thereof shall be copied, disclosed to others or used in connection with any work or project other than the specific project for which they were prepared and developed without the written consent of ACD. Visual contact with these drawings shall constitute conclusive evidence of acceptance of these restrictions.

Clements Remodel Plan 340 Bluff Street Dripping Springs, TX 78620

30" x 42" SCALE:

ISSUES DATE:

12/3/2021

FINAL PLANS

12/3/2021
DRAWN BY:
RAA
PROJECT NUMBER:
216507

DRAWING TITLE:

Cover Plan

HEET NUMBER:

Δ101_

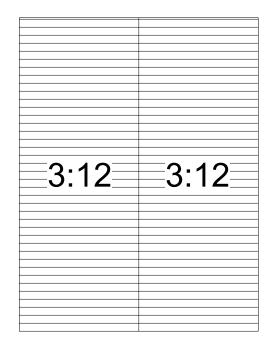
Disclaimer

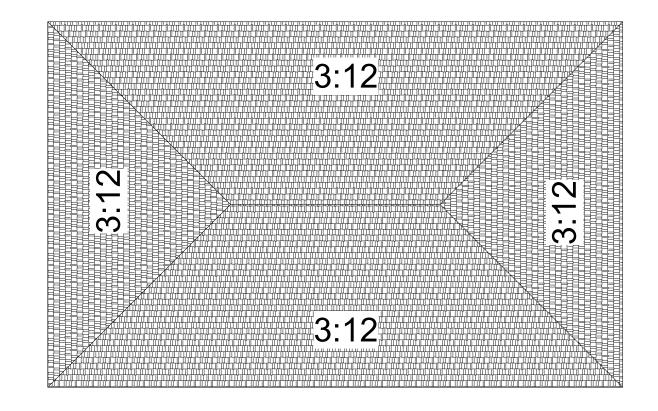
The Owner/Builder is responsible for ensuring compliance with all local codes and ordinances. Before construction begins, the Owner/Builder should thoroughly review these plans and notify Arellano Custom Designs, LLC immediately of any discrepancies or errors in the plans. The Owner/Builder acknowledges and understands the risks associated with adapting the design documents to the local construction site, such as climate, soil conditions, grade, seismic zone, etc. Therefore, the Owner/Builder should consult a local engineer prior to construction in order to establish adequate structural design and construction methods. The Owner/Builder is further responsible for obtaining a local Architect's Seal, if required, to satisfy the local governing authority. The Owner/Builder is responsible for MEP design. Arellano Custom Designs, LLC shall not be held responsible for construction means or methods, construction cost, quality of materials, or workmanship. Arellano Custom Designs, LLC shall not be held responsible for deviations from the design resulting from unreported discrepancies in the plans. It is the Owner/Builder's responsibility to notify Arellano Custom Designs, LLC immediately of any discrepancies before continuing construction. Arellano Custom Designs, LLC hereby grants permission to build only one structure from this set of design documents. Any subsequent construction beyond the structure for which uses these plans for construction unless each sheet is labeled "issued for Construction."

General Notes:

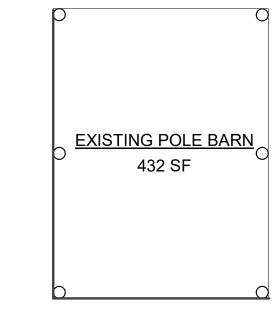
- Written dimensions take precedence over scaled dimensions.
- 2. On Floor Plans, dimensions are to face of frame, or face of masonry u.n.o. (Unless Otherwise Noted).
- All work performed shall be in accordance with all applicable codes, regulation, and ordinances having jurisdiction.
- 4. Any Mechanical, Electrical, or Plumbing shown on these plans are schematic only. Each sub-contractor is responsible to design and install their respective systems and equipment in conformance to state/ municipality/ local
- 5. A/C vents should be located in each room.
- Locate all plumbing and mechanical vent stacks toward the rear of the building when possible, and paint to match roofing color.
- 7. U.N.O., doors shall be located 6" from an adjacent wall, or centered between two adjacent walls.
- 8. Window sizes shown are nominal unit sizes. Coordinate actual rough opening requirements with window manufacturer.
- 9. Provide sound attenuating batts around all bathrooms and mechanical equipment spaces.
- All bath and toilet area walls shall have water resistant gypsum board.
- Handrails shall be mounted 32"-34" above nosing of stirs. Guard rails shall be 36" high.
- Builder shall coordinate all closet shelving requirements with Owner.
- The owner/ builder/ sub-contractor shall consult with appropriate design consultant during final design processes.

Abbreviations:						
AFF	ABOVE FINISHED FLOOR					
W	WASHER					
D	DRYER					
DBL	DOUBLE					
EQ	EQUAL					
HDR	HEADER					
MECH	MECHANICAL					
REF	REFRIGERATOR					
RM	ROOM					
WH	WATER HEATER					
WP	WATERPROOF					
DW	DISHWASHER					
REF	REFRIGERATOR					
1S/1R	ONE SHELF/ ONE ROD					
U.C.	UNDER CABINET					
O.C.	ON CENTER					
U.N.O.	UNLESS NOTED OTHERWISE					
R.O.	ROUGH OPENING					

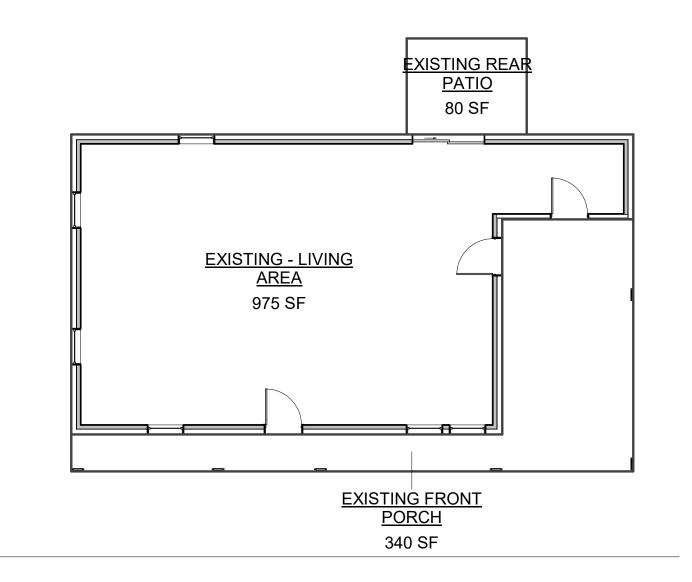




1 Roof - Existing Plan 1/8" = 1'-0"



2 Level 1 - Existing Area Analysis Plan 1/8" = 1'-0"



Existing Area Schedule Level Area Comments Name Conditioned Space **EXISTING - LIVING** Level 1 - Plan 975 SF Conditioned Space Conditioned Space: 1 975 SF Unconditioned Space **EXISTING FRONT** Level 1 - Plan 340 SF Unconditioned Space PORCH EXISTING POLE BARN Level 1 - Plan 432 SF Unconditioned Space EXISTING REAR PATIO Level 1 - Plan 80 SF Unconditioned Space Unconditioned Space: 3 852 SF 1828 SF Grand total

ARELLANO
CUSTOM DESIGNS

A | American Institute B | D | of Building Design

Office: (830) 201-4586
Email:
info@acustomd.com

WWW.ACUSTOMD.COM

www.acustomd.com

MEMBER

The drawings, specifications, ideas, designs, and arrangements presented herein are and shall remain the property of ACD. No part thereof shall be copied, disclosed to others or used in connection with any work or project other than the specific project for which they were prepared and developed without the written consent of ACD. Visual contact with these drawings shall constitute conclusive evidence of acceptance of these restrictions.

ements Remodel Plan Digital Street

DRAWING TITLE:

Area Analysis Plans, General
Notes, Roof Plan & Schedules

FINAL PLANS

30" x 42" SCALE:

As indicated

12/3/2021
DRAWN BY:
RAA
PROJECT NUMBER:
216507

Δ102_

Existing Site Plan
1" = 10'-0"



Office: (830) 201-4586
Email:
info@acustomd.com

MEMBER

A
B
B

AMERICAN INSTITUTE of
BUILDING DESIGN

The drawings, specifications, ideas, designs, and arrangements presented herein are and shall remain the property of ACD. No part thereof shall be copied, disclosed to others or used in connection with any work or project other than the specific project for which they were prepared and developed without the written consent of ACD. Visual contact with these drawings shall constitute conclusive evidence of acceptance of these restrictions.

Clements Remodel Plan 340 Bluff Street Dripping Springs, TX 78620

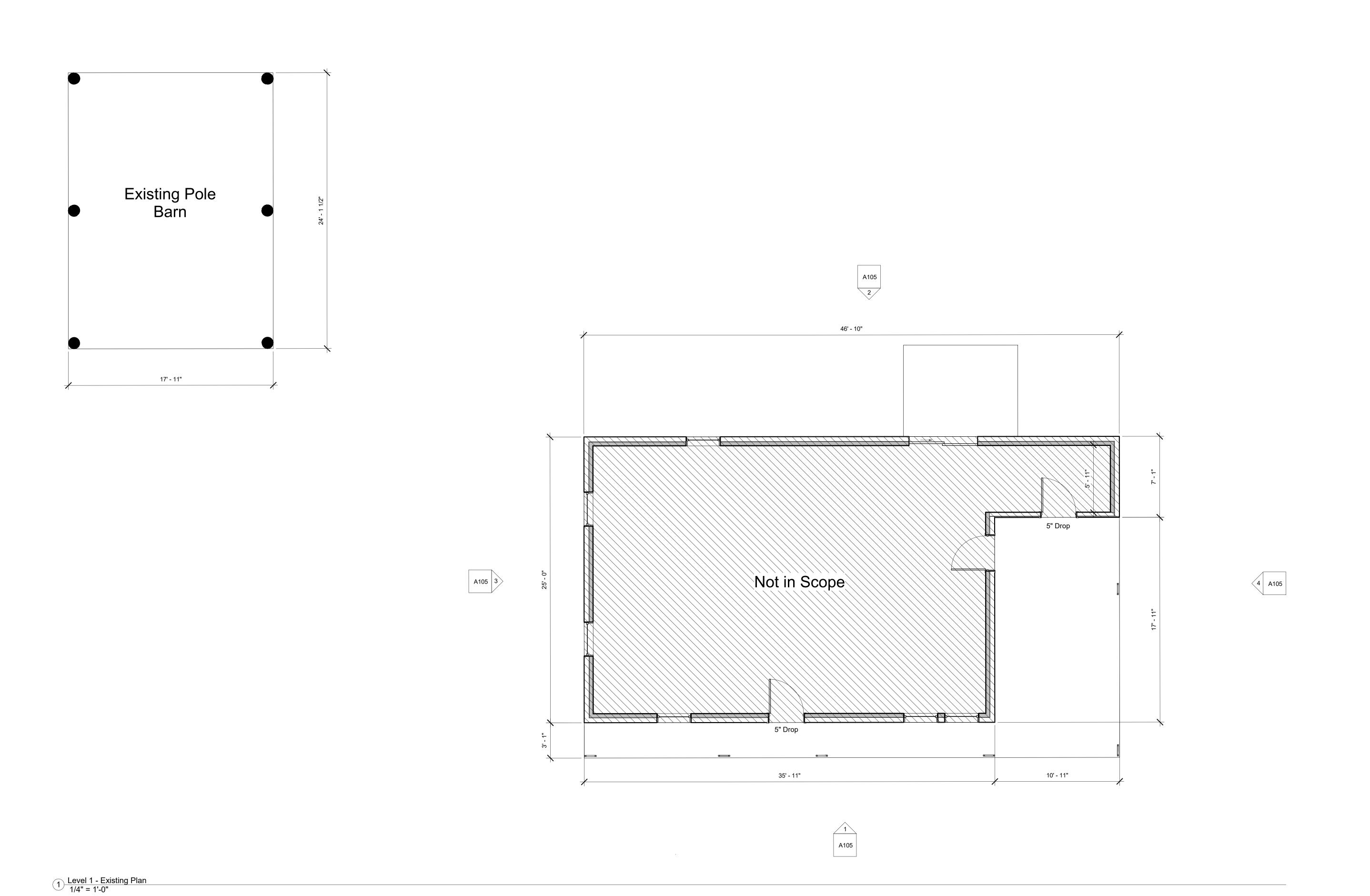
DRAWING TITLE:
Existing Site Plan

30" x 42" SCALE: 1" = 10'-0"

12/3/2021
DRAWN BY:
CML
PROJECT NUMBER:

b5U/

Δ103_



WALL TYPES:

HATCHING
DESCRIPTION
EXTERIOR WALL
INTERIOR WALL
ROCK WALL
EXTERIOR WALLS ARE 3 1/2" STUD WALLS

INTERIOR WALLS ARE 3 1/2" STUD WALLS (U.M.O.)

ALL WET WALLS SHOULD BE 5 1/2" STUD WALLS

1/2" SHEETROCK WILL BE USED

ARELLANO
CUSTOM DESIGNS

A I American Institute
B D of Building Design

Office: (830) 201-4586

Email:
info@acustomd.com

WWW.ACUSTOMD.COM

MEMBER
A
B
B
D

AMERICAN INSTITUTE of BUILDING DESIGN

The drawings, specifications, ideas, designs, and arrangements presented herein are and shall remain the property of ACD. No part thereof shall be copied, disclosed to others or used in connection with any work or project other than the specific project for which they were prepared and developed without the written consent of ACD. Visual contact with these drawings shall constitute conclusive evidence of acceptance of these restrictions.

Remodel Plan

Clements Rer 340 Bluff Stree Dripping Springs, TX

FINAL PLANS

DRAWING TITLE:

Level 1 - Existing Floor Plan

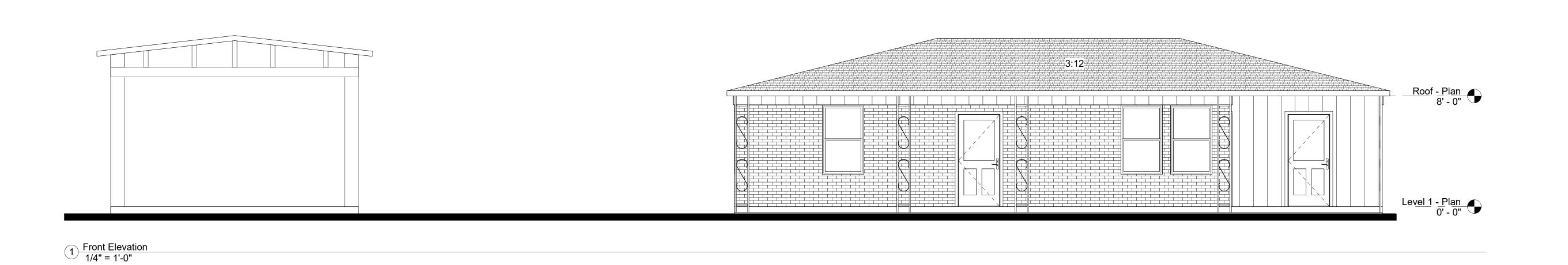
30" x 42" SCALE: As indicated

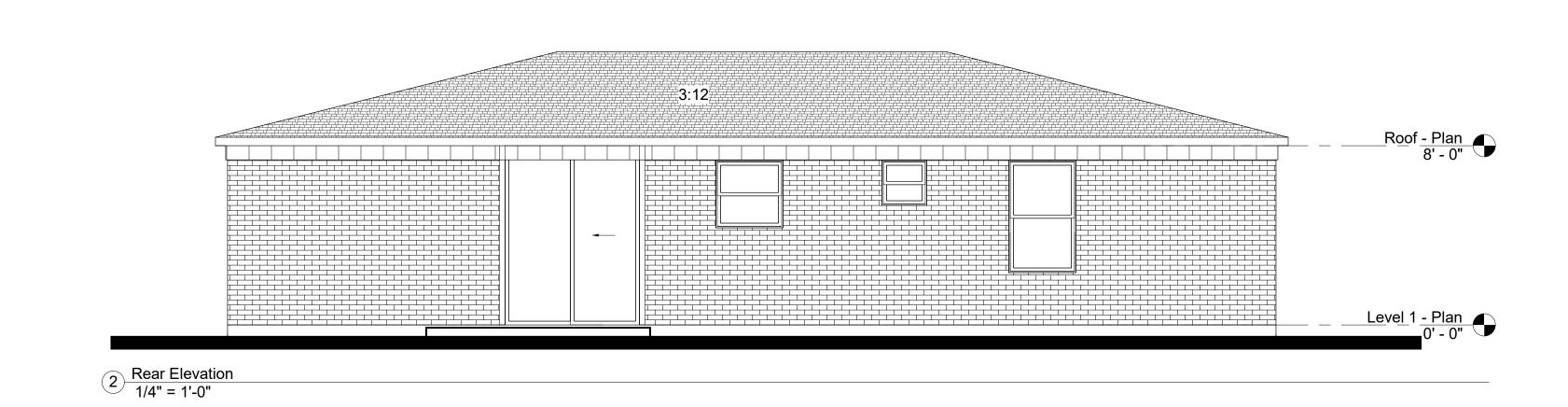
12/3/2021
DRAWN BY:
RAA
PROJECT NUMBER:

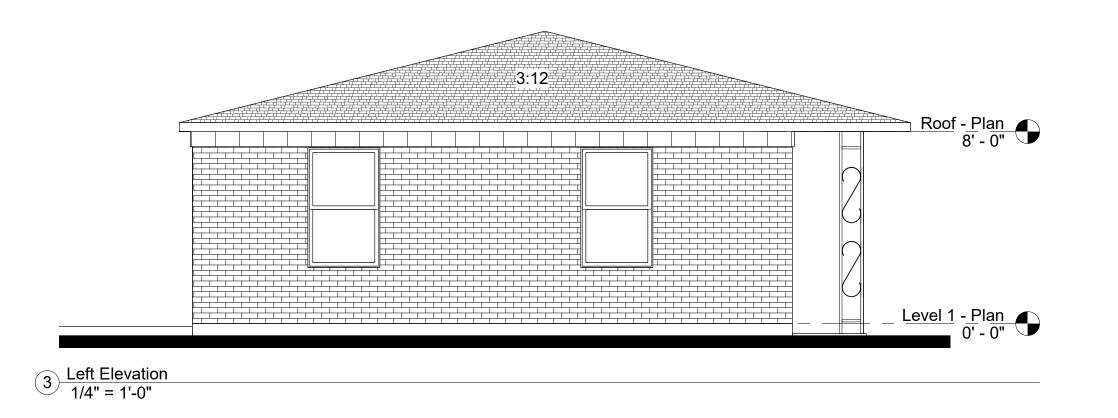
JECT NUMBER: 6507

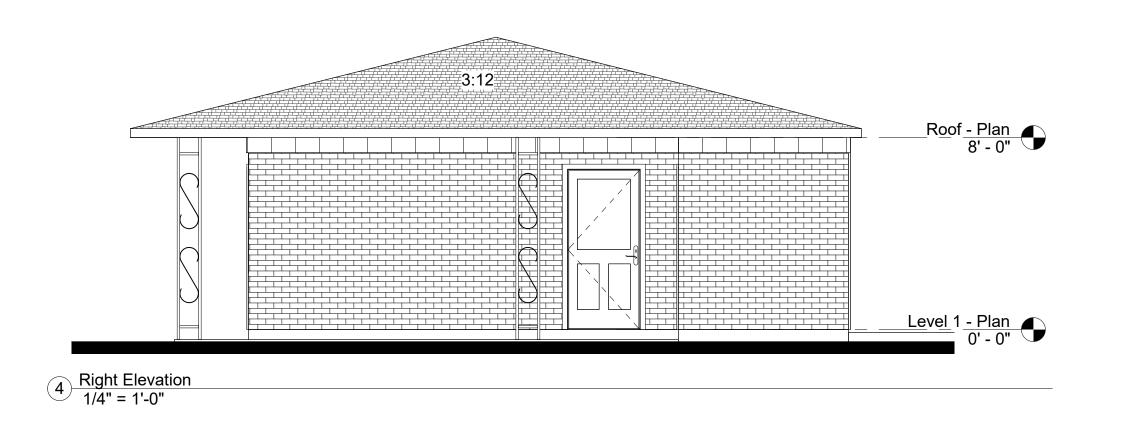
T NUMBER:

A104









ARELLANO
CUSTOM DESIGNS

A I American Institute
B D of Building Design

Office: (830) 201-4586
Email:
info@acustomd.com
WWW.ACUSTOMD.COM

MEMBER

A

B

B

AMERICAN INSTITUTE of
BUILDING DESIGN

The drawings, specifications, ideas, designs, and arrangements presented herein are and shall remain the property of ACD. No part thereof shall be copied, disclosed to others or used in connection with any work or project other than the specific project for which they were prepared and developed without the written consent of ACD. Visual contact with these drawings shall constitute conclusive evidence of acceptance of these restrictions.

lements Remodel Plan 40 Bluff Street

DRAWING TITLE:
Existing Exterior Elevations

FINAL PLANS

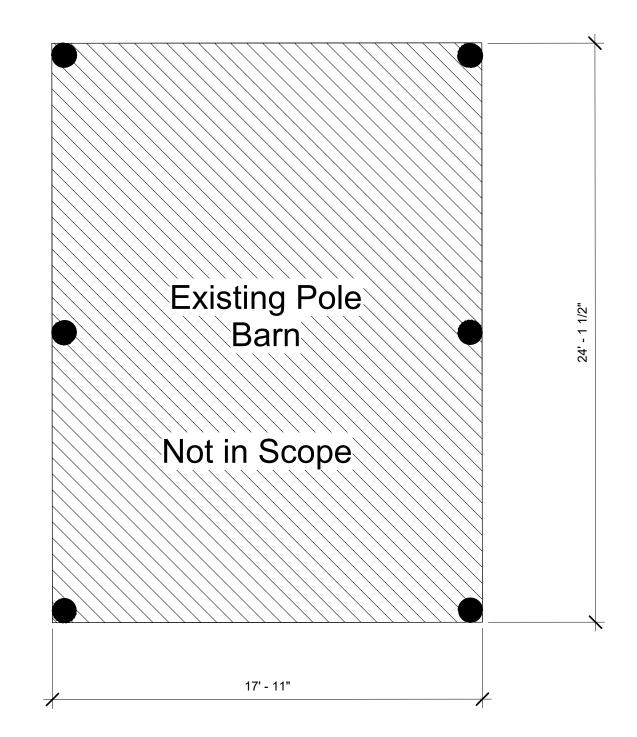
30" x 42" SCALE: 1/4" = 1'-0"

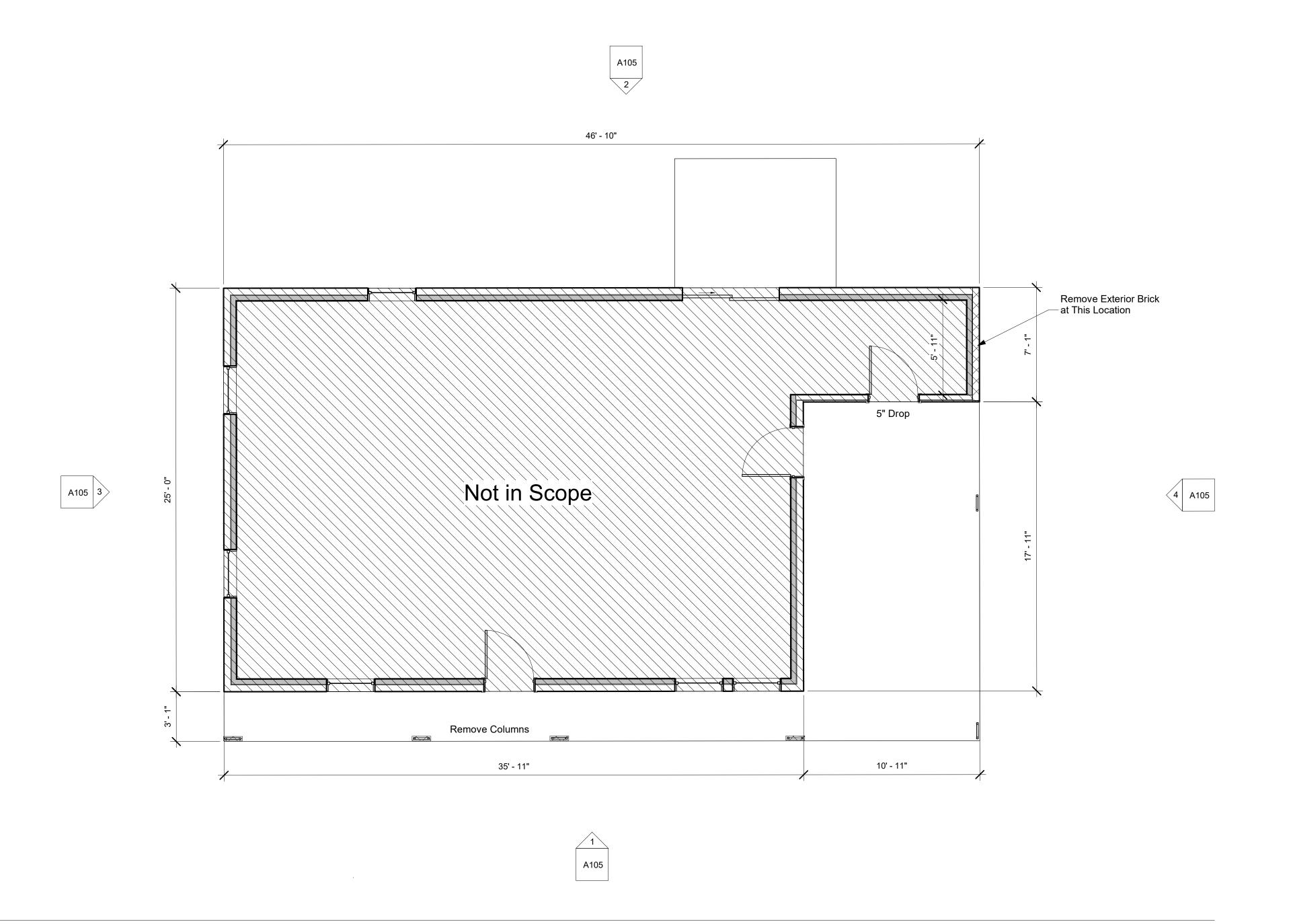
ISSUES DATE:

12/3/2021
DRAWN BY:
RAA
PROJECT NUMBER:
216507

216507

Λ 1 O E





1 Level 1 - Demo Plan 1/4" = 1'-0" ARELLANO
CUSTOM DESIGNS

A I American Institute

of Building Design

Office: (830) 201-4586

Email:
info@acustomd.com

www.ACUSTOMD.COM

MEMBER

A

B

B

AMERICAN INSTITUTE of
BUILDING DESIGN

The drawings, specifications, ideas, designs, and arrangements presented herein are and shall remain the property of ACD. No part thereof shall be copied, disclosed to others or used in connection with any work or project other than the specific project for which they were prepared and developed without the written consent of ACD. Visual contact with these drawings shall constitute conclusive evidence of acceptance of these restrictions.

Clements Remodel Plan 340 Bluff Street Dripping Springs, TX 78620

FINAL PLANS

DRAWING TITLE:

Level 1 - Demo Plan & Notes

30" x 42" SCALE: 1/4" = 1'-0"

12/3/2021
DRAWN BY:
CML
PROJECT NUMBER:

16507

T NUMBER:

A106



2 Rear View From the Side 3D



A | American Institute
B | D | of Building Design

Office: (830) 201-4586

Email:
info@acustomd.com

WWW.ACUSTOMD.COM

MEMBER

A

B

B

AMERICAN INSTITUTE of
BUILDING DESIGN

The drawings, specifications, ideas, designs, and arrangements presented herein are and shall remain the property of ACD. No part thereof shall be copied, disclosed to others or used in connection with any work or project other than the specific project for which they were prepared and developed without the written consent of ACD. Visual contact with these drawings shall constitute conclusive evidence of acceptance of these restrictions.

Slements Remodel Plan 340 Bluff Street

FINAL PLANS

DRAWING TITLE:

Remodel Exterior - 3D Views

30" x 42" SCALE:

DRAWN BY:
AJB
PROJECT NUMBER:
216507

SHEET NI IMBER

Δ107_

Disclaimer

The Owner/Builder is responsible for ensuring compliance with all local codes and ordinances. Before construction begins, the Owner/Builder should thoroughly review these plans and notify Arellano Custom Designs, LLC immediately of any discrepancies or errors in the plans. The Owner/Builder acknowledges and understands the risks associated with adapting the design documents to the local construction site, such as climate, soil conditions, grade, seismic zone, etc. Therefore, the Owner/Builder should consult a local engineer prior to construction in order to establish adequate structural design and construction methods. The Owner/Builder is further responsible for obtaining a local Architect's Seal, if required, to satisfy the local governing authority. The Owner/Builder is responsible for MEP design. Arellano Custom Designs, LLC shall not be held responsible for construction means or methods, construction cost, quality of materials, or workmanship. Arellano Custom Designs, LLC shall not be held responsible for deviations from the design resulting from unreported discrepancies in the plans. It is the Owner/Builder's responsibility to notify Arellano Custom Designs, LLC immediately of any discrepancies before continuing construction. Arellano Custom Designs, LLC hereby grants permission to build only one structure from this set of design documents. Any subsequent construction beyond the structure for which uses these plans for construction unless each sheet is labeled "issued for Construction."

General Notes:

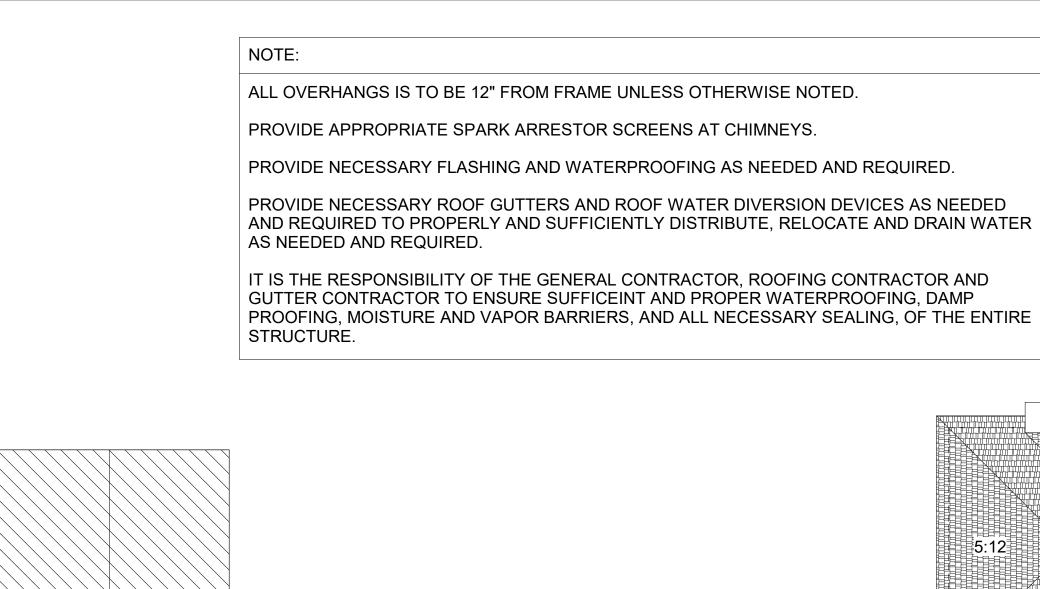
- 1. Written dimensions take precedence over scaled dimensions.
- 2. On Floor Plans, dimensions are to face of frame, or face of masonry u.n.o. (Unless Otherwise Noted).
- 3. All work performed shall be in accordance with all applicable codes, regulation, and ordinances having jurisdiction.
- 4. Any Mechanical, Electrical, or Plumbing shown on these plans are schematic only. Each sub-contractor is responsible to design and install their respective systems and equipment in conformance to state/ municipality/ local
- 5. A/C vents should be located in each room.
- 6. Locate all plumbing and mechanical vent stacks toward the rear of the building when possible, and paint to match roofing color.
- 7. U.N.O., doors shall be located 6" from an adjacent wall, or centered between two adjacent walls.
- 8. Window sizes shown are nominal unit sizes. Coordinate actual rough opening requirements with window manufacturer.
- 9. Provide sound attenuating batts around all bathrooms and mechanical equipment spaces.
- gypsum board.

11. Handrails shall be mounted 32"-34" above nosing of

10. All bath and toilet area walls shall have water resistant

- stirs. Guard rails shall be 36" high.
- 12. Builder shall coordinate all closet shelving requirements with Owner.
- 13. The owner/ builder/ sub-contractor shall consult with appropriate design consultant during final design processes.

	Ab	breviations:
	AFF	ABOVE FINISHED FLOOR
ı	W	WASHER
ı	D	DRYER
ı	DBL	DOUBLE
ı	EQ	EQUAL
ı	HDR	HEADER
ı	MECH	MECHANICAL
I	REF	REFRIGERATOR
I	RM	ROOM
I	WH	WATER HEATER
I	WP	WATERPROOF
I	DW	DISHWASHER
I	REF	REFRIGERATOR
١	1S/1R	ONE SHELF/ ONE ROD
۱	U.C.	UNDER CABINET
I	O.C.	ON CENTER
I	U.N.O.	UNLESS NOTED OTHERWISE
	R.O.	ROUGH OPENING



NOT IN SCOPE

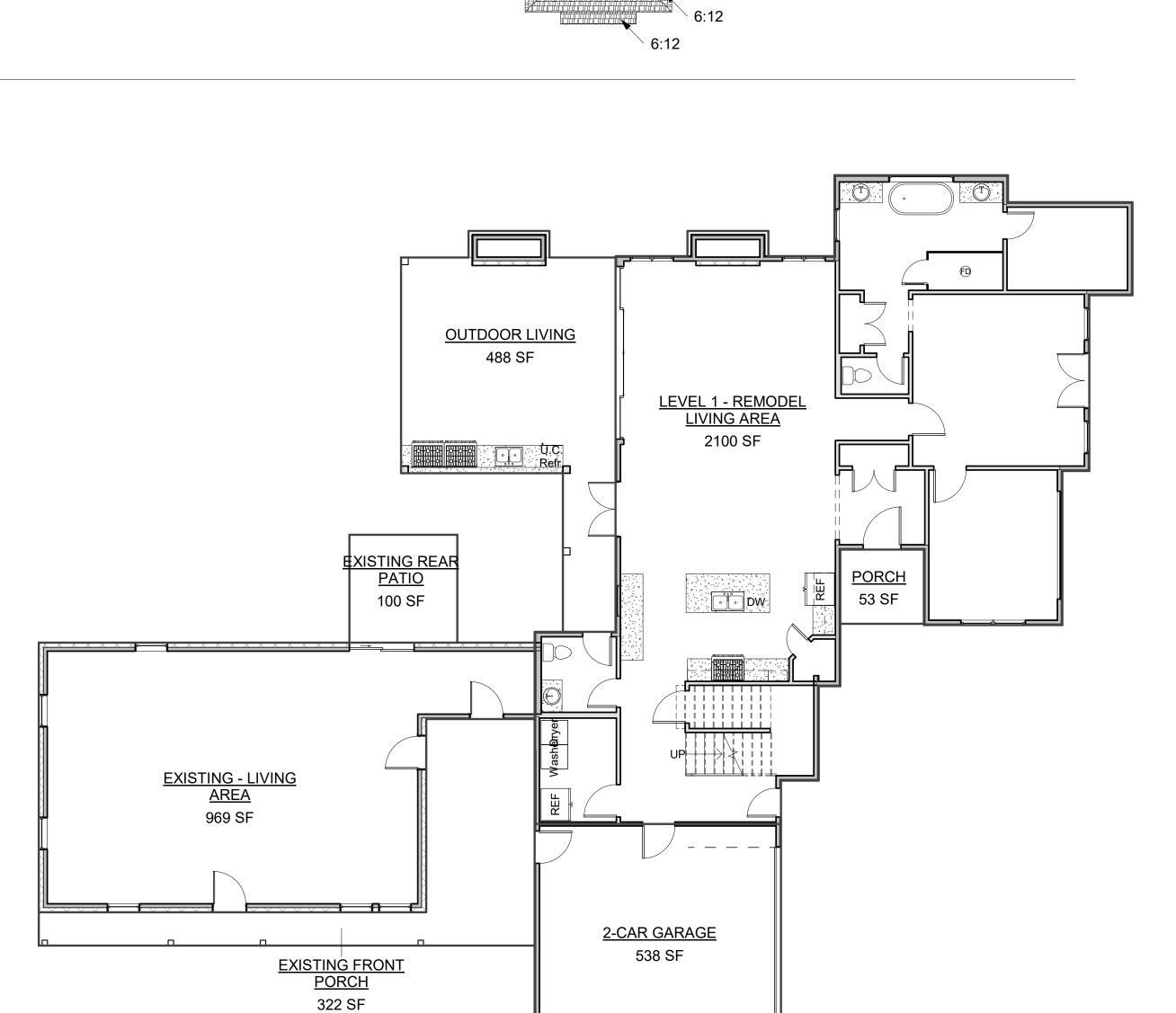
1) Roof - Remodel Plan 1/8" = 1'-0"

EXISTING POLE BARN

432 SF

2 Level 1 - Remodel Area Analysis Plan 1/8" = 1'-0"

POR BARRIERS, AND ALL NECESSARY SEALING, OF THE ENTIRE	5:12
	5:12
Extend Existing Roof NOT IN SCOPE	5:12 5:12 5:12 5:12 5:12 5:12 5:12 5:12 5:12 6:12 6:12
	6:12



Mark	Item Description	Width	Height	Hand	Count	Comments
- IVICALITY	nom Beeenpaen	VVIGUI	i roigitt	riaria	Count	Commonte
Α	2/0 8/0 R	2' - 0"	8' - 0"	R	1	Interior Door
В	2/4 8/0 R	2' - 4"	8' - 0"	R	4	Interior Door
С	2/4 8/0 L	2' - 4"	8' - 0"	L	1	Interior Door
D	2/4 Shwr Dr	2' - 4"	6' - 8"	L	1	Shower Door
Е	2/6 8/0 L	2' - 6"	8' - 0"	L	3	Interior Door
F	2/6 8/0 R	2' - 6"	8' - 0"	R	1	Interior Door
G	2/8 8/0 L	2' - 8"	8' - 0"	L	1	Interior Door
Н	2/8 8/0 L	2' - 8"	8' - 0"	L	2	Exterior Door
ı	3/0 8/0 L	3' - 0"	8' - 0"	L	2	Interior Door
J	3/0 8/0 L	3' - 0"	8' - 0"	L	1	Exterior Door
K	3/0 8/0 R	3' - 0"	8' - 0"	R	1	Exterior Door
L	3/0 8/0 R	3' - 0"	8' - 0"	R	2	Interior Door
М	3/0 8/0 C.O.	3' - 0"	8' - 0"	N	1	Case Opening With Barn Do
N	3/6 8/0 R	3' - 6"	8' - 0"	R	1	Exterior Door
0	(2) 2/0 8/0 BiPart Drs.	4' - 0"	8' - 0"	N	2	Interior Door
Р	(2) 2/6 8/0 Full Lite Drs.	5' - 0"	8' - 0"	N	2	Exterior Door
Q	6/0 8/0 C.O.	6' - 0"	0' - 0"	N	1	Case Opening
R	16/0 8/0 Four Door Sliding Unit	16' - 0"	8' - 0"	N	1	Exterior Door
S	18/0 8/0 O.H. DR.	18' - 0"	8' - 0"	N	1	Garage Door

Window Schedule						
Mark	Width	Height	Count	Туре		
1	2' - 0"	5' - 0"	2	Fixed Glass		
2	2' - 0"	4' - 0"	2	Fixed Glass		
3	2' - 0"	6' - 0"	4	Single Hung		
4	3' - 0"	6' - 0"	5	Single Hung		
5	3' - 0"	5' - 0"	9	Single Hung		
6	4' - 0"	8' - 0"	1	Fixed Glass		
7	6' - 0"	6' - 0"	1	Fixed Glass		

Remodel Area Schedule

LEVEL 1 - REMODEL LIVING AREA Level 1 - Plan | 2100 SF | conditioned space

LEVEL 2 - REMODEL LIVING AREA Level 2 - Plan 818 SF

Level Area Comments

Level 1 - Plan 969 SF conditioned space

Level 1 - Plan | 538 SF | unconditioned space

Level 1 - Plan | 432 SF | unconditioned space

Level 1 - Plan | 322 SF | unconditioned space

Level 1 - Plan | 100 SF | unconditioned space

1933 SF 5821 SF unconditioned space

3888 SF

Level 1 - Plan | 488 SF

Level 1 - Plan 53 SF

Name

conditioned space

conditioned space: 3

unconditioned space

OUTDOOR LIVING

EXISTING POLE BARN

EXISTING REAR PATIO

unconditioned space: 6

Grand total

EXISTING FRONT PORCH

2-CAR GARAGE

EXISTING - LIVING AREA

info@acustomd.com WWW.ACUSTOMD.COM MEMBER AMERICAN INSTITUTE of BUILDING DESIGN

> The drawings, specifications, ideas, designs, and arrangements presented herein are and shall remain the property of ACD. No part thereof shall be copied, disclosed to others or used in connection with any work or project other than the specific project for which they were prepared and developed without the written consent of ACD. Visual contact with these drawings shall constitute conclusive evidence of acceptance of these restrictions.

ARELLANO

A | American Institute

B D of Building Design

Office: (830) 201-4586

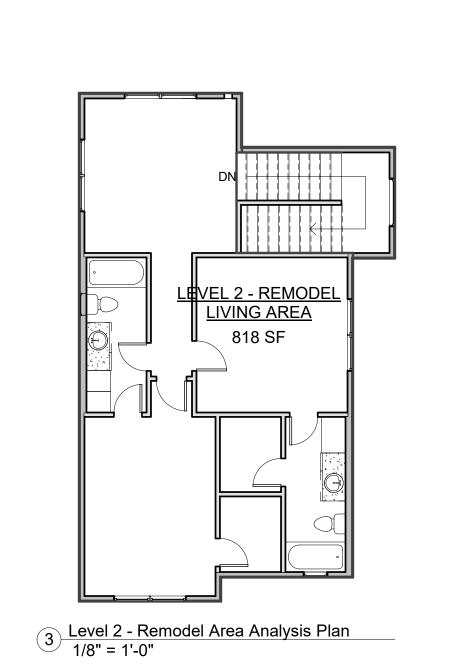
Remod Bluff

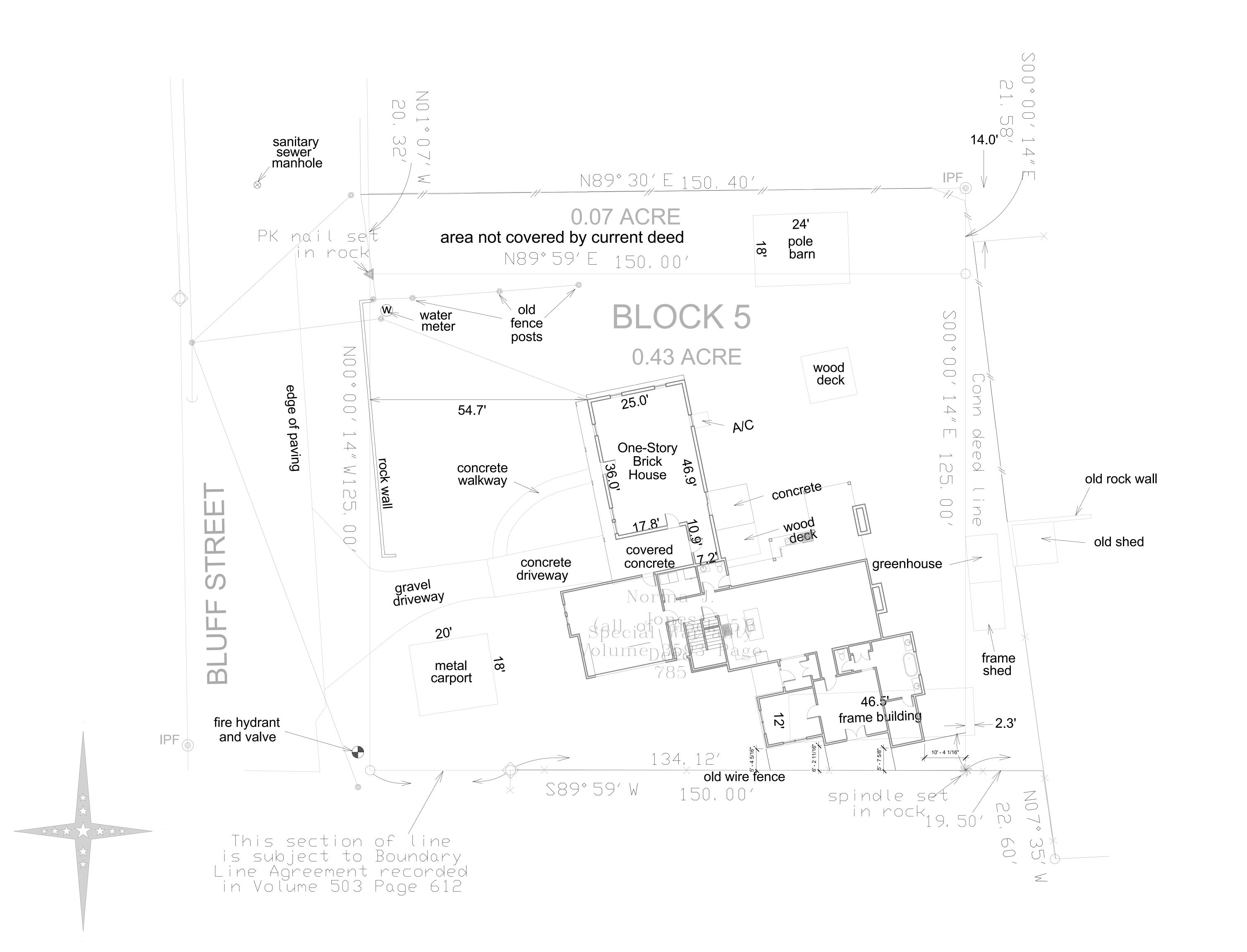
FINAL PLANS DRAWING TITLE: Remodel Area Analysis Plans, Remodel Roof Plan, Door & Window Schedule 30" x 42" SCALE:

ISSUES DATE: 12/3/2021 DRAWN BY: CML PROJECT NUMBER:

As indicated

216507







Office: (830) 201-4586

Email:
info@acustomd.com

WWW.ACUSTOMD.COM

MEMBER

A

B

B

AMERICAN INSTITUTE of
BUILDING DESIGN

The drawings, specifications, ideas, designs, and arrangements presented herein are and shall remain the property of ACD. No part thereof shall be copied, disclosed to others or used in connection with any work or project other than the specific project for which they were prepared and developed without the written consent of ACD. Visual contact with these drawings shall constitute conclusive evidence of acceptance of these restrictions.

ents Remodel Plan luff Street

Clements Re 340 Bluff Stre Dripping Springs, 1

FINAL PLANS
RAWING TITLE:
Remodel Site Plan

Remodel Site Plan

1" = 10'-0"

ISSUES DATE:

12/3/2021

DRAWN BY:

AJB

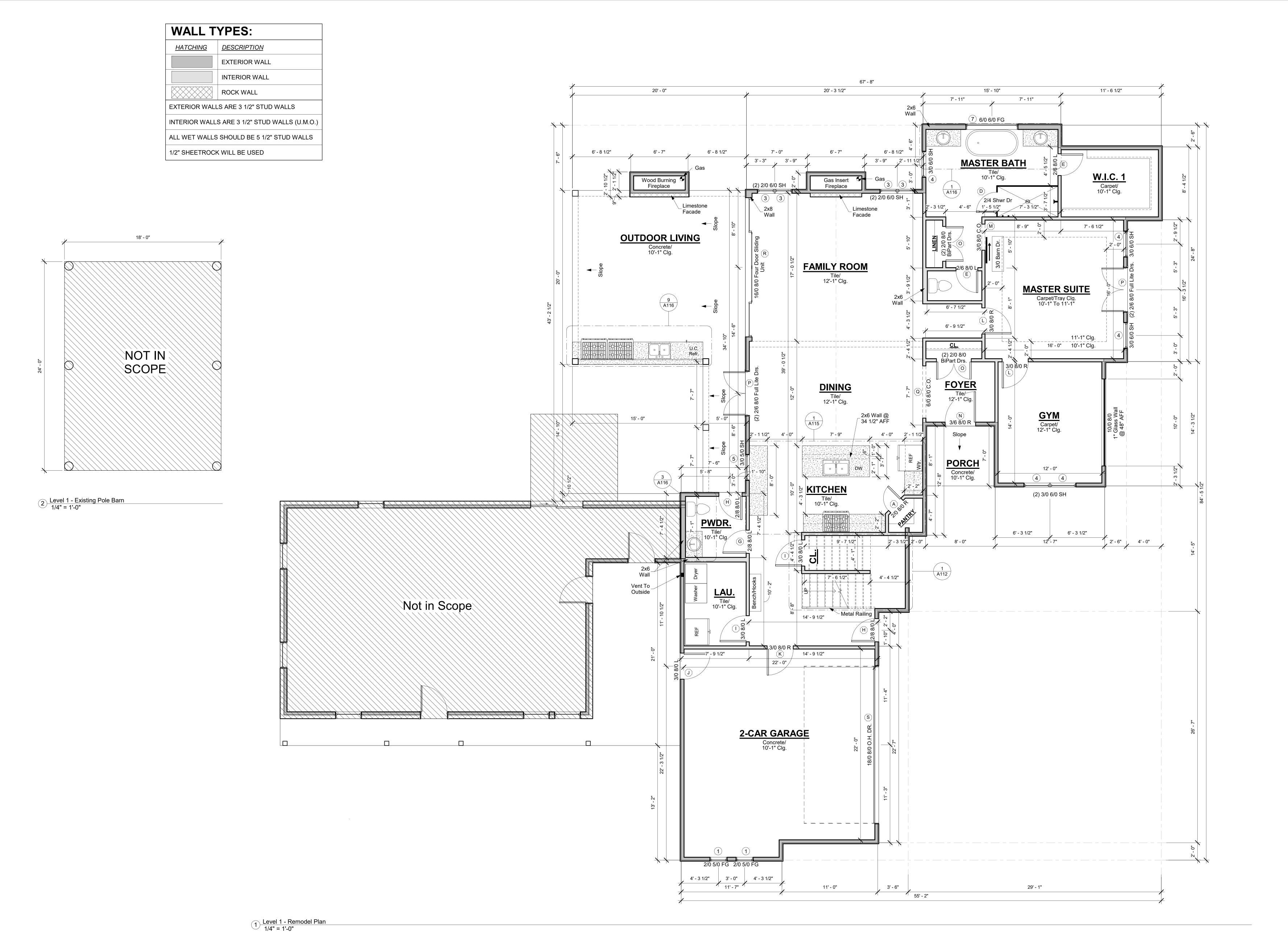
PROJECT NUMBER:

216507

216507

SHEET NUMBER:

A109



ARELLANO A | American Institute
B | D | of Building Design

> Office: (830) 201-4586 info@acustomd.com

> > WWW.ACUSTOMD.COM

MEMBER

AMERICAN INSTITUTE of

BUILDING DESIGN

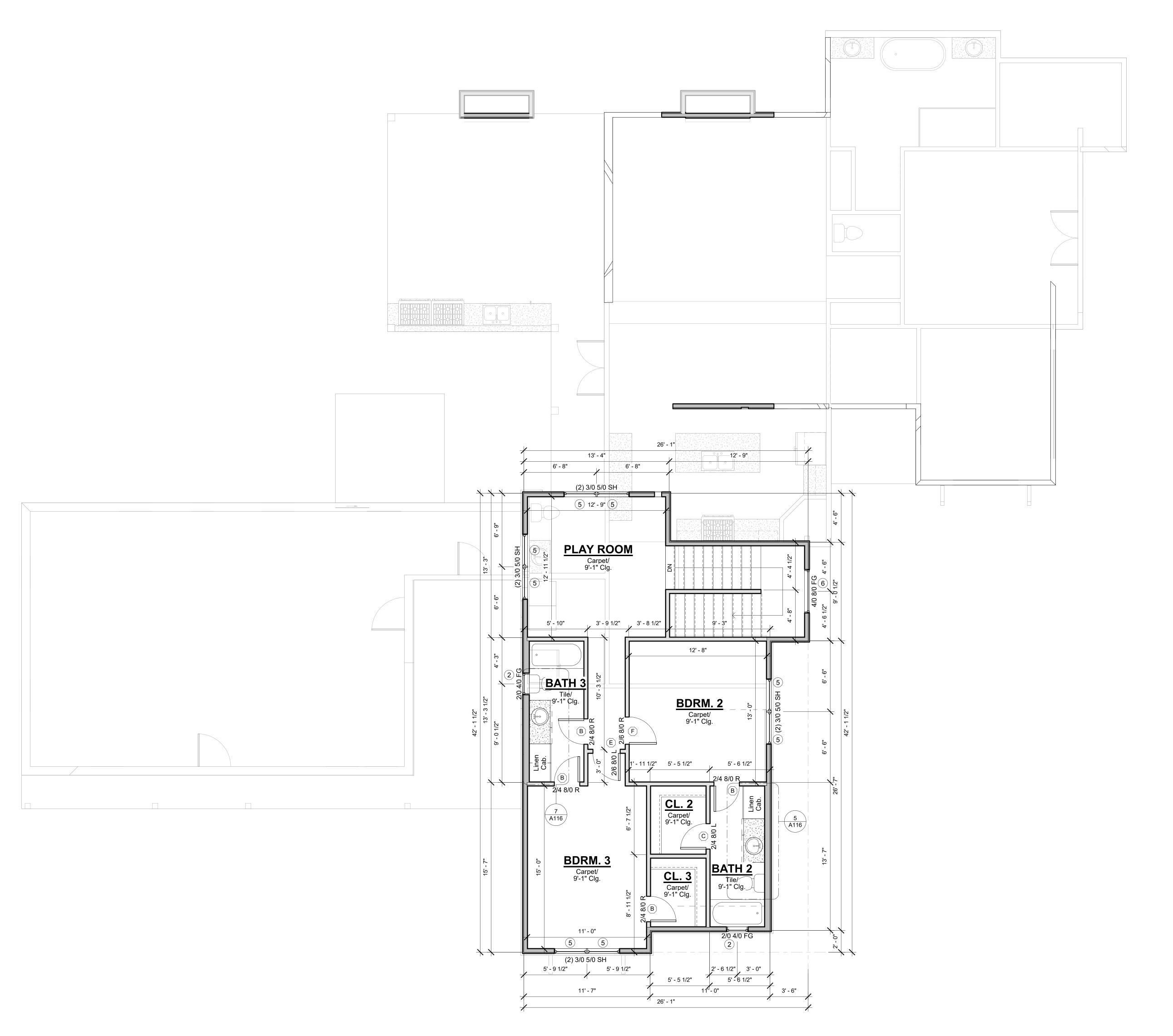
The drawings, specifications, ideas, designs, and arrangements presented herein are and shall remain the property of ACD. No part thereof shall be copied, disclosed to others or used in connection with any work or project other than the specific project for which they were prepared and developed without the written consent of ACD. Visual contact with these drawings shall constitute

conclusive evidence of acceptance of these restrictions.

FINAL PLANS DRAWING TITLE: Level 1 - Remodel Plan

30" x 42" SCALE: As indicated

AJB PROJECT NUMBER: 216507



1 Level 2 - Remodel Plan 1/4" = 1'-0"

WALL TYPES: <u>DESCRIPTION</u> EXTERIOR WALL

INTERIOR WALL ROCK WALL

EXTERIOR WALLS ARE 3 1/2" STUD WALLS

INTERIOR WALLS ARE 3 1/2" STUD WALLS (U.M.O.) ALL WET WALLS SHOULD BE 5 1/2" STUD WALLS 1/2" SHEETROCK WILL BE USED

MEMBER AMERICAN INSTITUTE of

BUILDING DESIGN

ARELLANO

CUSTOM DESIGNS

A | American Institute B | D | of Building Design

Office: (830) 201-4586

info@acustomd.com

WWW.ACUSTOMD.COM

The drawings, specifications, ideas , designs, and arrangements presented herein are and shall remain the property of ACD. No part thereof shall be copied, disclosed to others or used in connection with any work or project other than the specific project for which they were prepared and developed without the written consent of ACD. Visual contact with these drawings shall constitute conclusive evidence of acceptance of these restrictions.

340 Bluff Str Dripping Springs,

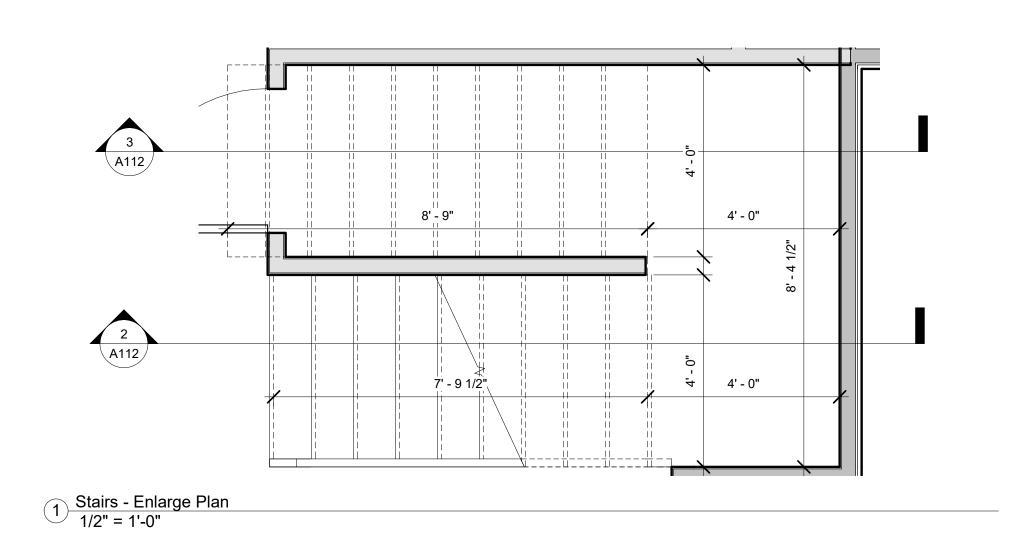
FINAL PLANS

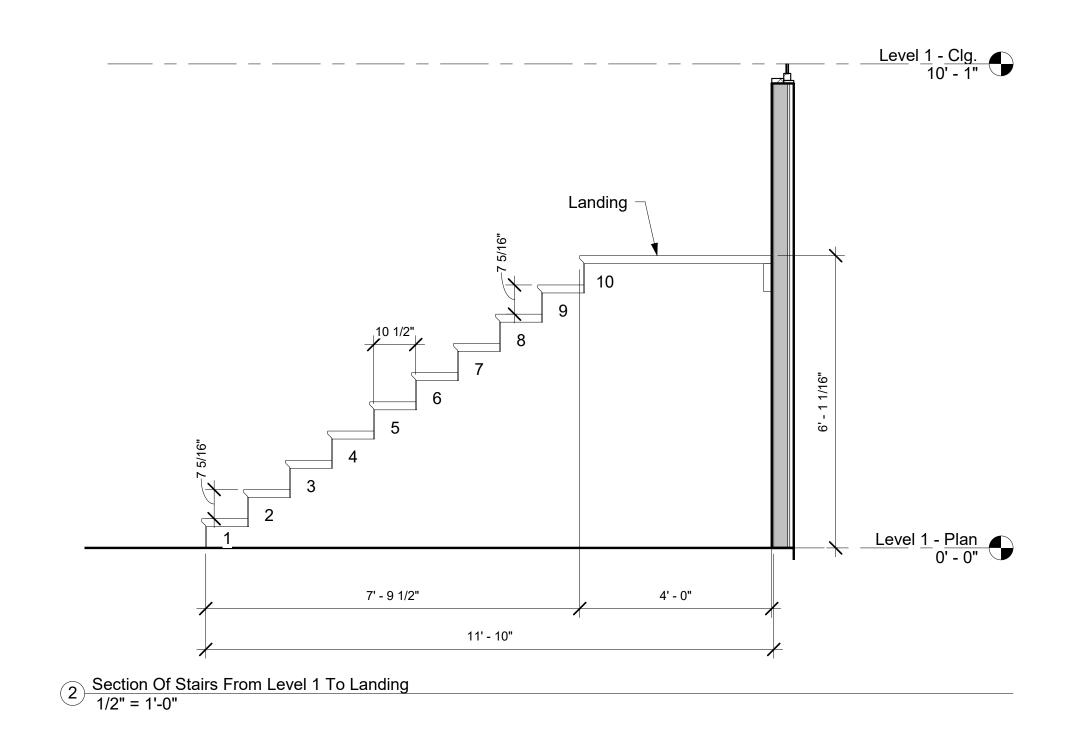
DRAWING TITLE: Level 2 - Remodel Plan

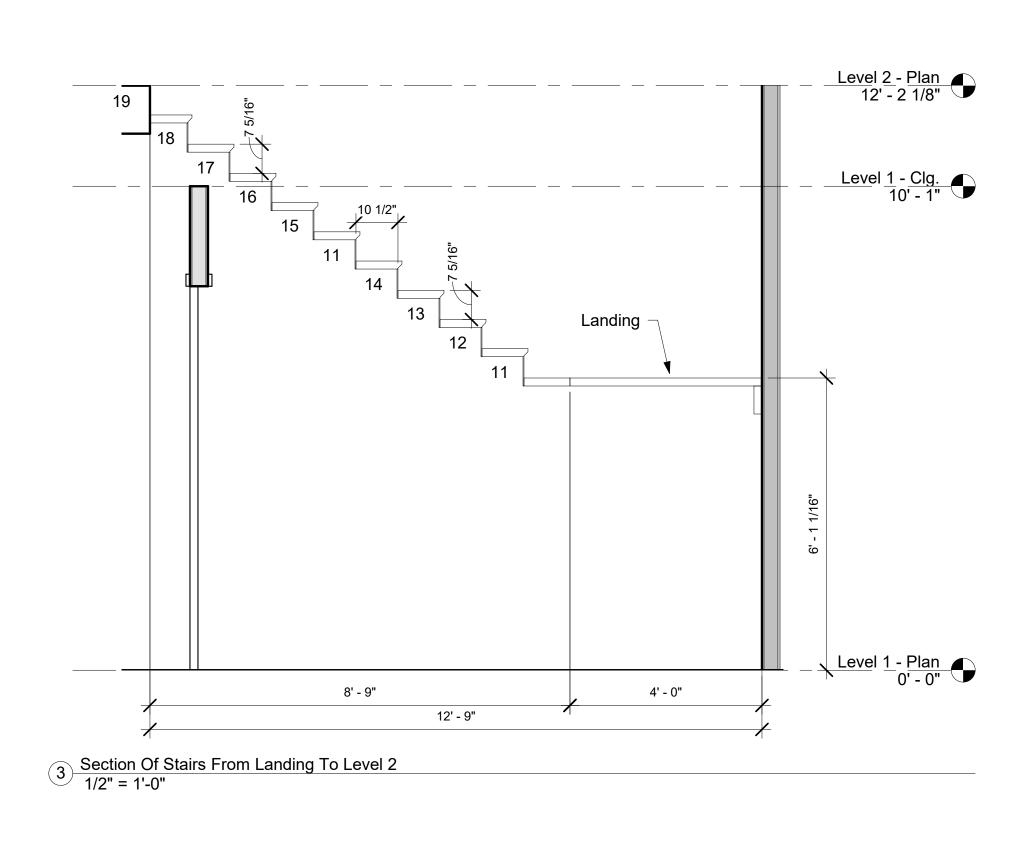
30" x 42" SCALE: As indicated

ISSUES DATE: DRAWN BY: AJB PROJECT NUMBER:

216507







ARELLANO CUSTOM DESIGNS

A | American Institute | of Building Design Office: (830) 201-4586

> Email: info@acustomd.com WWW.ACUSTOMD.COM

MEMBER AMERICAN INSTITUTE of BUILDING DESIGN

The drawings, specifications, ideas, designs, and arrangements presented herein are and shall remain the property of ACD. No part thereof shall be copied, disclosed to others or used in apprection with any work or project connection with any work or project other than the specific project for which they were prepared and developed without the written consent of ACD. Visual contact with these drawings shall constitute conclusive evidence of acceptance of these restrictions.

FINAL PLANS DRAWING TITLE: Stair Plans

30" x 42" SCALE: 1/2" = 1'-0"

CML



ELECTRICAL LEGEND FLUORESCENT FIXTURE **CAN LIGHT** ART LIGHTING WITH DIMMABLE SWITCH SURFACE LIGHTING WALL SCONCE LIGHTING WALL MOUNTED LIGHTING WALL MOUNTED LIGHTING HANGING LIGHT CEILING FAN **CEILING FAN & LIGHT** EMERGENCY LIGHTING SMOKE DETECTOR & CARBON MONOXIDE TO BE CONNECTED TO ELECTRICAL TV TV JACK FAN EXHAUST FAN LIGHT SWITCH THREE WAY SWITCH FOUR WAY SWITCH MOTION SENSOR SWITCH WITH TIMER PUSH BUTTON SWITCH DOOR SENSOR 110V CEILING RECEPTACLE 110V FLOOR RECEPTACLE 110V RECEPTACLE 110V QUADRUPLEX 220V RECEPTACLE 110V GFI RECEPTACLE 110V WATERPROOF GFI RECEPTACLE DATA/INTERNET OUTLET POWER FOR LOW VOLTAGE LIGHT SYSTEM POWER FOR SECURITY CAMERAS ELECTRICAL NOTES: . ALL BATHROOMS TO HAVE THEIR OWN SEPARATE 20 AMP BRANCH CIRCUIT 2. ALL LAUNDRY ROOMS TO HAVE THEIR OWN SEPARATE 20 AMP BRANCH CIRCUIT. . ALL BEDROOM BRANCH CIRCUITS MUST BE PROTECTED BY AN ARC-FAULT CIRCUIT

- INTERRUPTER.
- GFI PROTECTION REQUIRED ON ALL KITCHEN, BATH AND OTHER WET AREAS.
- 5. VERIFY ALL LIGHTING, OUTLET & SWITCH LOCATIONS IN FIELD WITH OWNER & BUILDER. ALL LIGHTING TO BE SELECTED BY OWNER.
- 6. SUPPLIER/CONTRACTOR TO VERIFY ALL ELECTRICAL COMPONENTS ARE SUPPLIED & INSTALLED PER LOCAL CODE.
- 7. VERIFY LOCATION OF ELECTRICAL PANEL WITH OWNER.
- 3. COORDINATE ALL LIGHTING WITH THE GENERAL CONTRACTOR.
- 9. ALL EXTERIOR LIGHTING WITH BE DOWN LIGHTING.
- 10. ALL SMOKE DETECTORS SHOULD BE COMBINED WITH CARBON MONOXIDE DETECTOR AND CONNECTED TO ELECTRICAL.

ARELLANO

CUSTOM DESIGNS

A I American Institute
B D of Building Design

Office: (830) 201-4586

Email:
info@acustomd.com

WWW.ACUSTOMD.COM

info@acustomd.com

WWW.ACUSTOMD.COM

MEMBER

A

B

B

AMERICAN INSTITUTE of

BUILDING DESIGN

The drawings, specifications, ideas, designs, and arrangements presented herein are and shall remain the property of ACD. No part thereof shall be copied, disclosed to others or used in connection with any work or project other than the specific project for which they were prepared and developed without the written consent of ACD. Visual contact with these drawings shall constitute conclusive evidence of acceptance of these restrictions.

lements Remodel Plar 10 Bluff Street

DRAWING TITLE:

Level 1 - Remodel Electrical

Plan 30" x 42" SCALE:

1/4" = 1'-0"

ISSUES DATE:

12/3/2021

DRAWN BY:

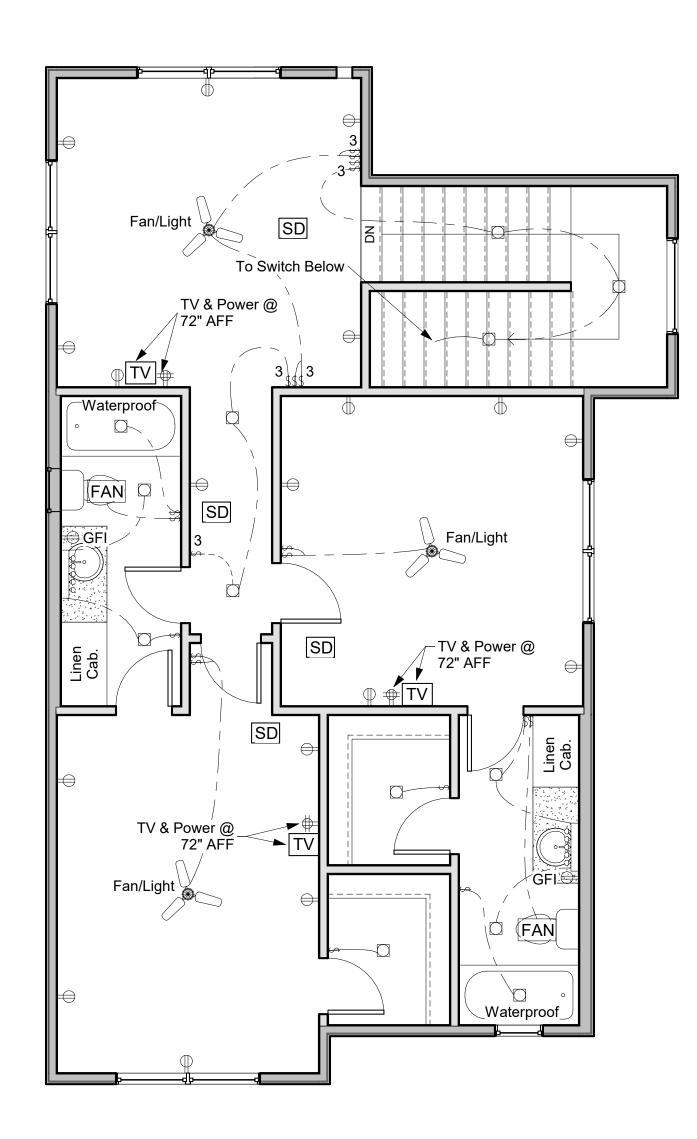
CML

PROJECT NUMBER:

216507

210507


A113



1 Level 2 - Remodel Electrical Plan 1/4" = 1'-0"

	_ECTRICAL LEGEND
	FLUORESCENT FIXTURE
	CAN LIGHT
	ART LIGHTING WITH DIMMABLE SWITCH
0	SURFACE LIGHTING
H	WALL SCONCE LIGHTING
00000	WALL MOUNTED LIGHTING
	WALL MOUNTED LIGHTING
\Diamond	HANGING LIGHT
	CEILING FAN
FAN/LIGHT	CEILING FAN & LIGHT
EM	EMERGENCY LIGHTING
SD	SMOKE DETECTOR & CARBON MONOXIDE TO BE CONNECTED TO ELECTRICAL
TV	TV JACK
FAN	EXHAUST FAN
\$	LIGHT SWITCH
3 \$ 4	THREE WAY SWITCH
\$ M	FOUR WAY SWITCH MOTION SENSOR SWITCH WITH TIMER
\$ \$	PUSH BUTTON SWITCH
Ŷ	DOOR SENSOR
φ	110V CEILING RECEPTACLE
	110V FLOOR RECEPTACLE
<u></u>	110V RECEPTACLE
—	110V QUADRUPLEX
	220V RECEPTACLE
GFI	110V GFI RECEPTACLE
WP/GFI	110V WATERPROOF GFI RECEPTACLE
V	DATA/INTERNET OUTLET
ĹV	POWER FOR LOW VOLTAGE LIGHT SYSTEM
SC	POWER FOR SECURITY CAMERAS

- 1. ALL BATHROOMS TO HAVE THEIR OWN SEPARATE
- . ALL LAUNDRY ROOMS TO HAVE THEIR OWN
- PROTECTED BY AN ARC-FAULT CIRCUIT
- . GFI PROTECTION REQUIRED ON ALL KITCHEN, BATH
- . COORDINATE ALL LIGHTING WITH THE GENERAL
- 9. ALL EXTERIOR LIGHTING WITH BE DOWN LIGHTING.



developed without the written consent of ACD. Visual contact with

these drawings shall constitute

conclusive evidence of acceptance of these restrictions.

© POWER FOR SECURITY CAMERAS ELECTRICAL NOTES:

20 AMP BRANCH CIRCUIT

SEPARATE 20 AMP BRANCH CIRCUIT.

. ALL BEDROOM BRANCH CIRCUITS MUST BE INTERRUPTER.

AND OTHER WET AREAS.

5. VERIFY ALL LIGHTING, OUTLET & SWITCH LOCATIONS IN FIELD WITH OWNER & BUILDER. ALL LIGHTING TO BE SELECTED BY OWNER.

. SUPPLIER/CONTRACTOR TO VERIFY ALL ELECTRICAL COMPONENTS ARE SUPPLIED & INSTALLED PER LOCAL CODE.

. VERIFY LOCATION OF ELECTRICAL PANEL WITH OWNER.

CONTRACTOR.

10. ALL SMOKE DETECTORS SHOULD BE COMBINED WITH CARBON MONOXIDE DETECTOR AND CONNECTED TO ELECTRICAL.

Plan Remodel 340 Bluff Dripping Sprir

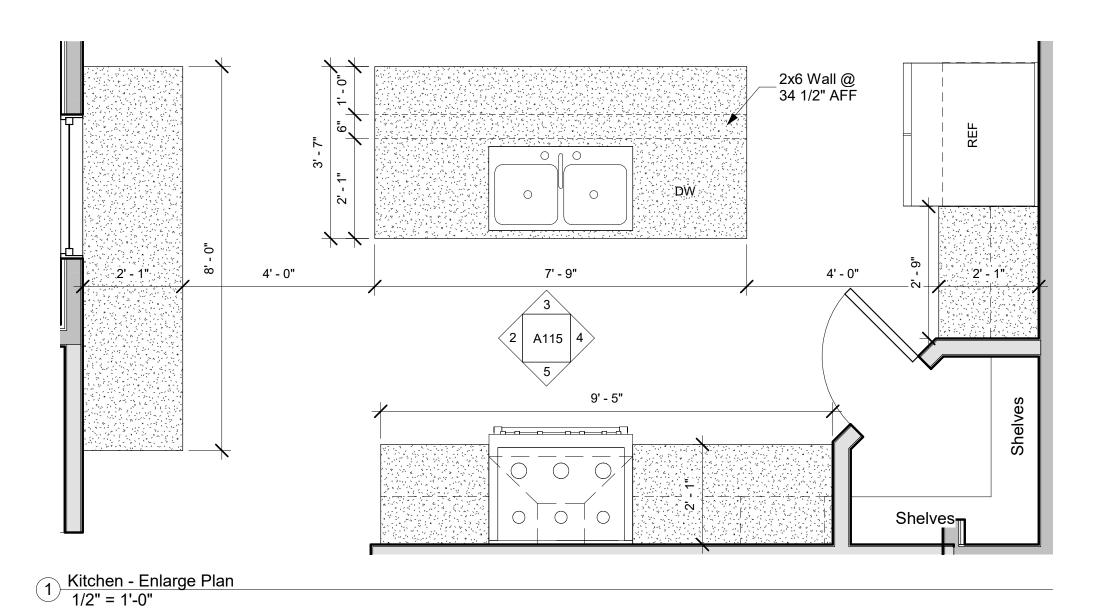
FINAL PLANS Level 2 - Remodel Electrical Plan

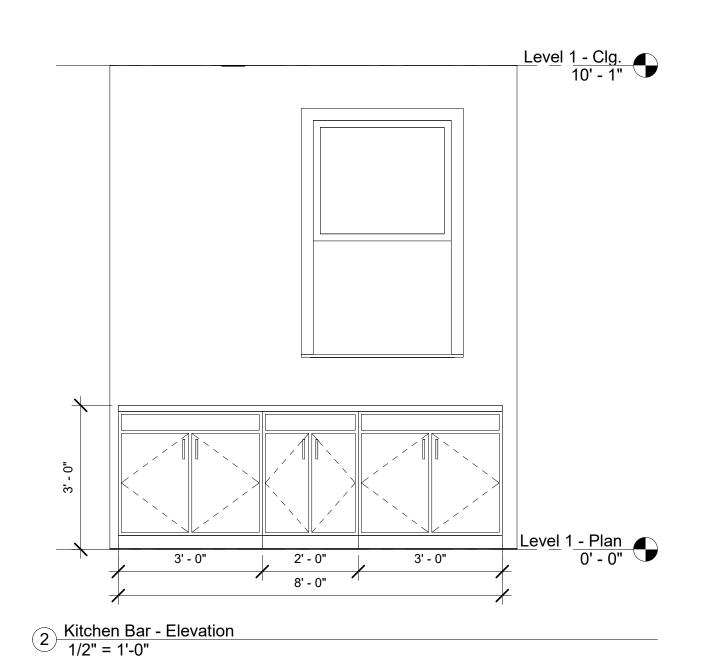
30" x 42" SCALE: 1/4" = 1'-0"

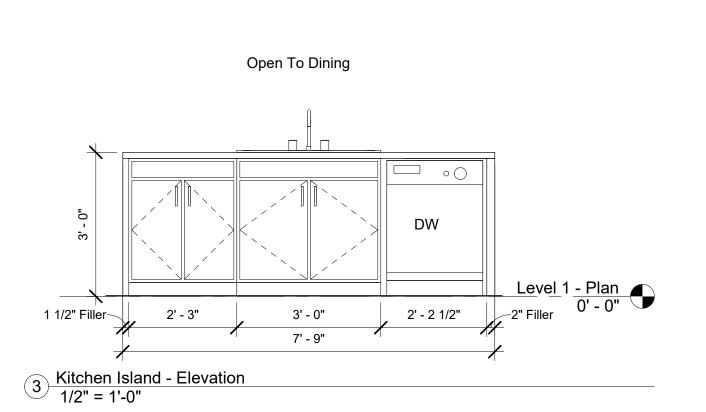
CML

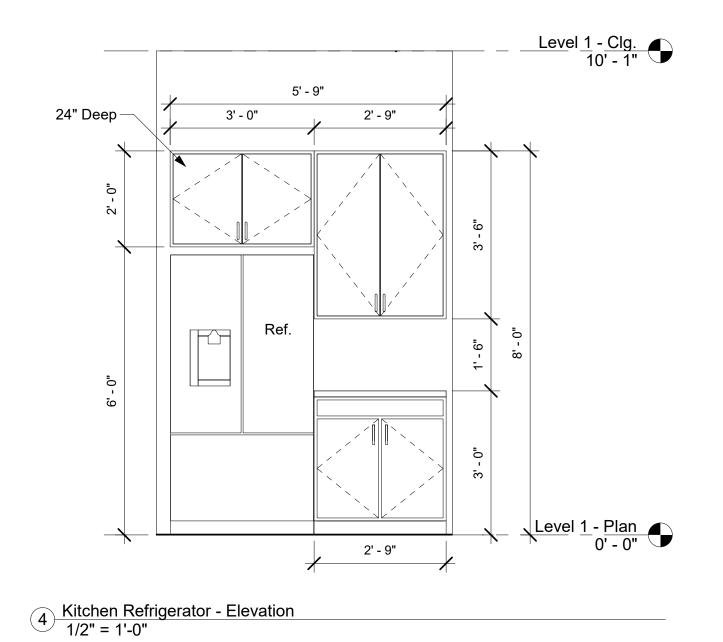
ALL DIMENSIONS ON THIS SHEET ARE TO FACE OF SHEETROCK.

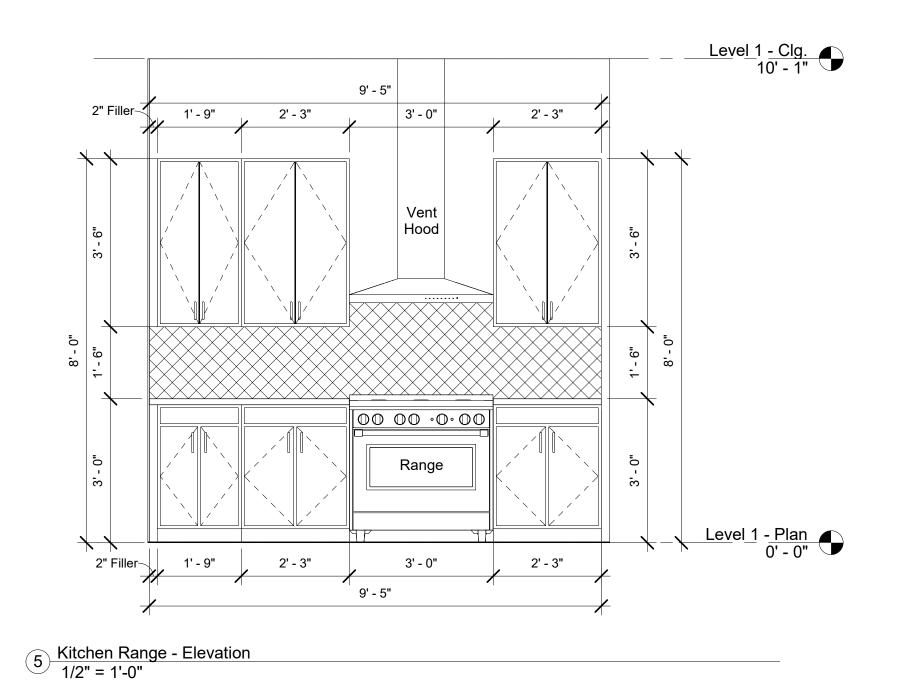
THE OWNER/BUILDER IS RESPONSIBLE FOR CONSTRUCTION MEANS AND METHODS. DRAWINGS ON THIS PAGE IS FOR REFERENCE ONLY. CABINET PLANS SHOULD BE COORDINATE WITH BUILDER AND OWNER WHEN ALL WALLS ARE FRAMED. SO EXACT MEASUREMENTS CAN BE USED.

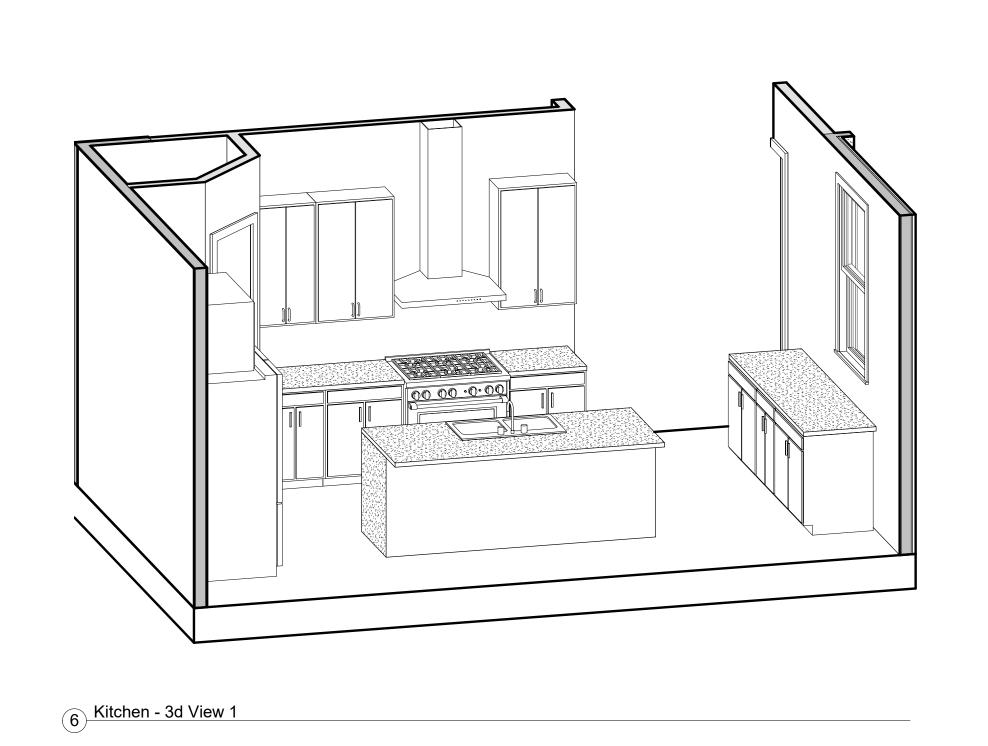


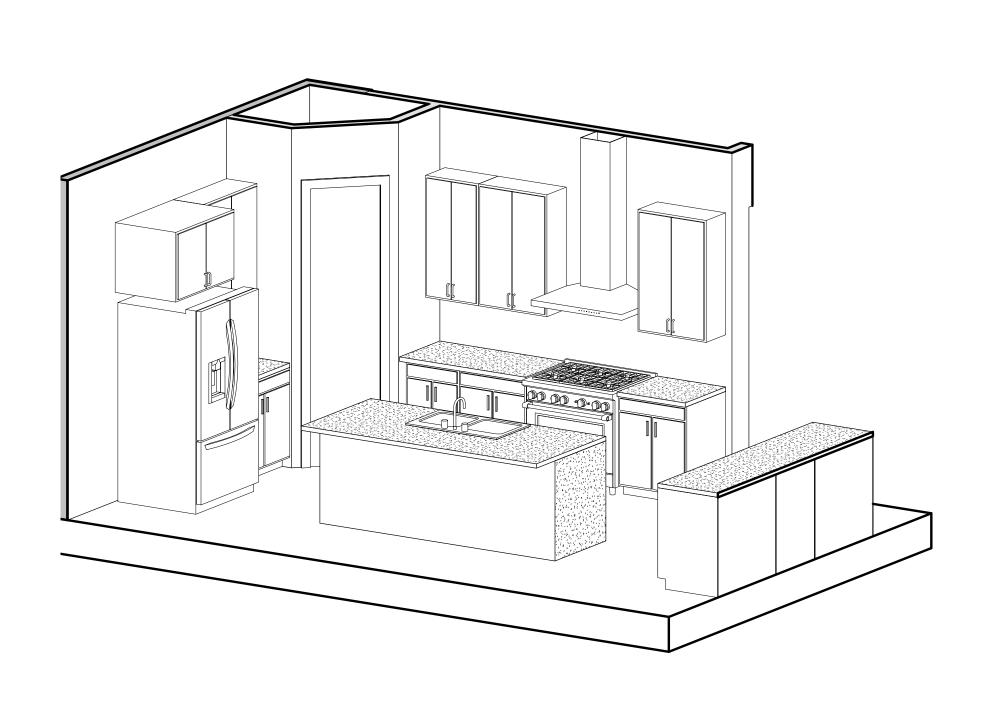












7 Kitchen - 3d View 2

ARELLANO CUSTOM DESIGNS A | American Institute B | D | of Building Design

Office: (830) 201-4586 info@acustomd.com

WWW.ACUSTOMD.COM

MEMBER AMERICAN INSTITUTE of BUILDING DESIGN

The drawings, specifications, ideas, designs, and arrangements presented herein are and shall remain the property of ACD. No part thereof shall be copied, disclosed to others or used in connection with any work or project other than the specific project for which they were prepared and developed without the written consent of ACD. Visual contact with these drawings shall constitute conclusive evidence of acceptance of these restrictions.

> Remodel Plan 340 Bluff Stre

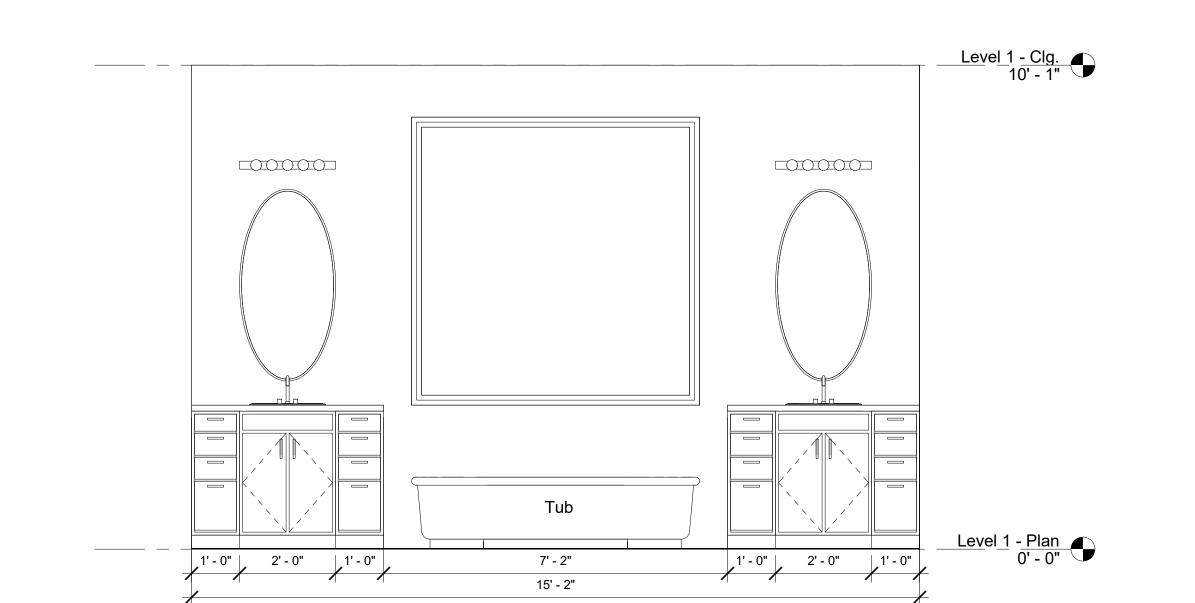
FINAL PLANS

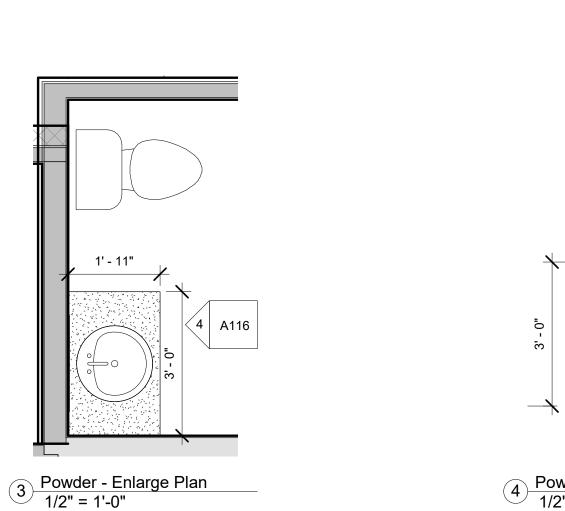
Kitchen Enlarge Plan & Cabinet Elevations

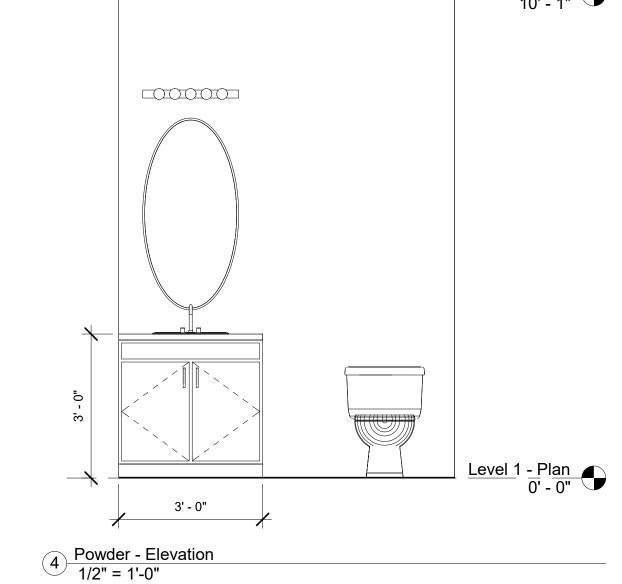
30" x 42" SCALE: 1/2" = 1'-0"

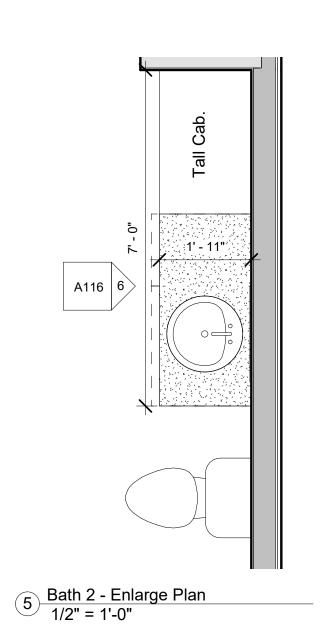
ALL DIMENSIONS ON THIS SHEET ARE TO FACE OF SHEETROCK.

THE OWNER/BUILDER IS RESPONSIBLE FOR CONSTRUCTION MEANS AND METHODS. DRAWINGS ON THIS PAGE IS FOR REFERENCE ONLY. CABINET PLANS SHOULD BE COORDINATE WITH BUILDER AND OWNER WHEN ALL WALLS ARE FRAMED. SO EXACT MEASUREMENTS CAN BE USED.





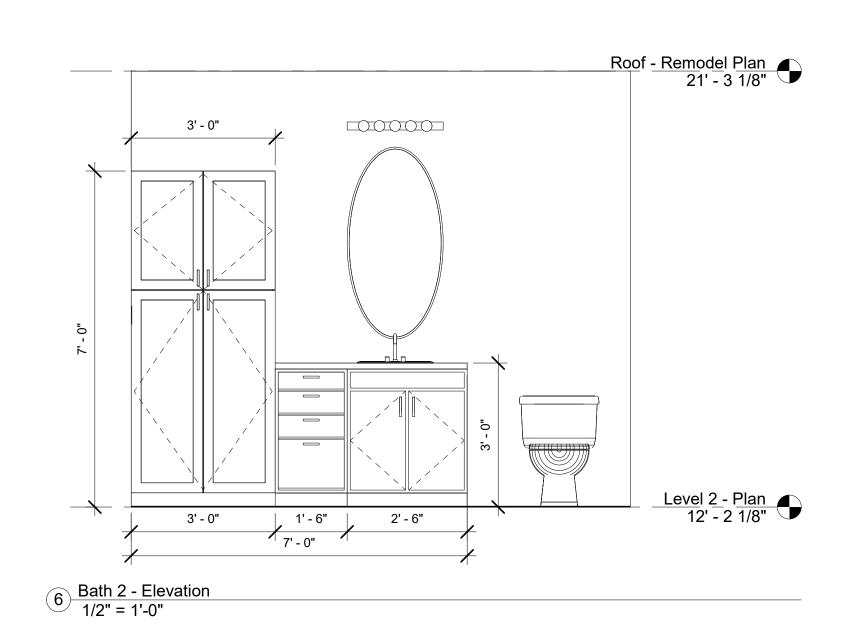




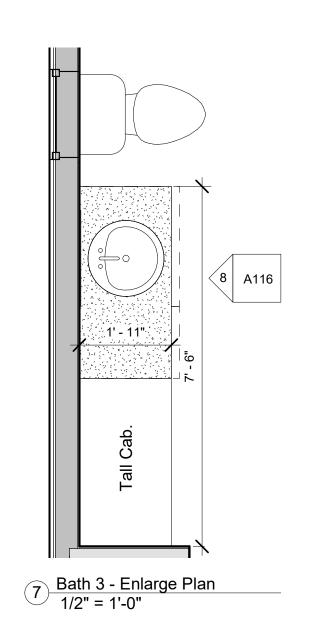
4' - 0"

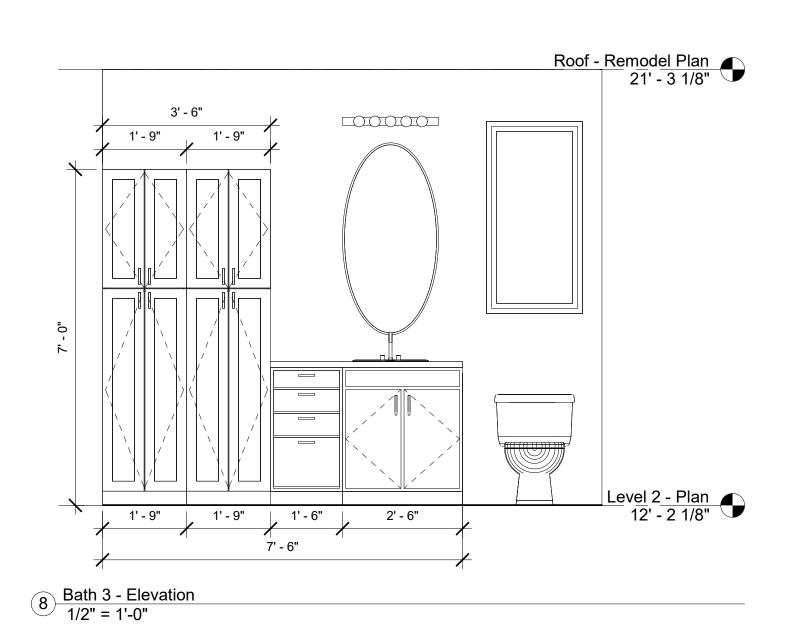
4' - 0"

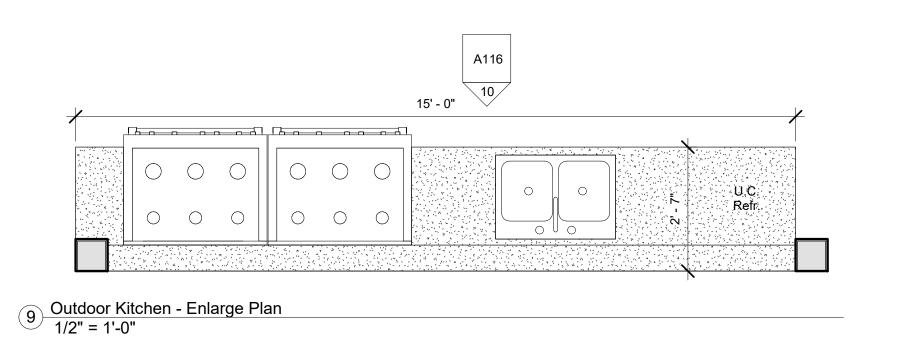
1 Master Bath - Enlarge Plan 1/2" = 1'-0"

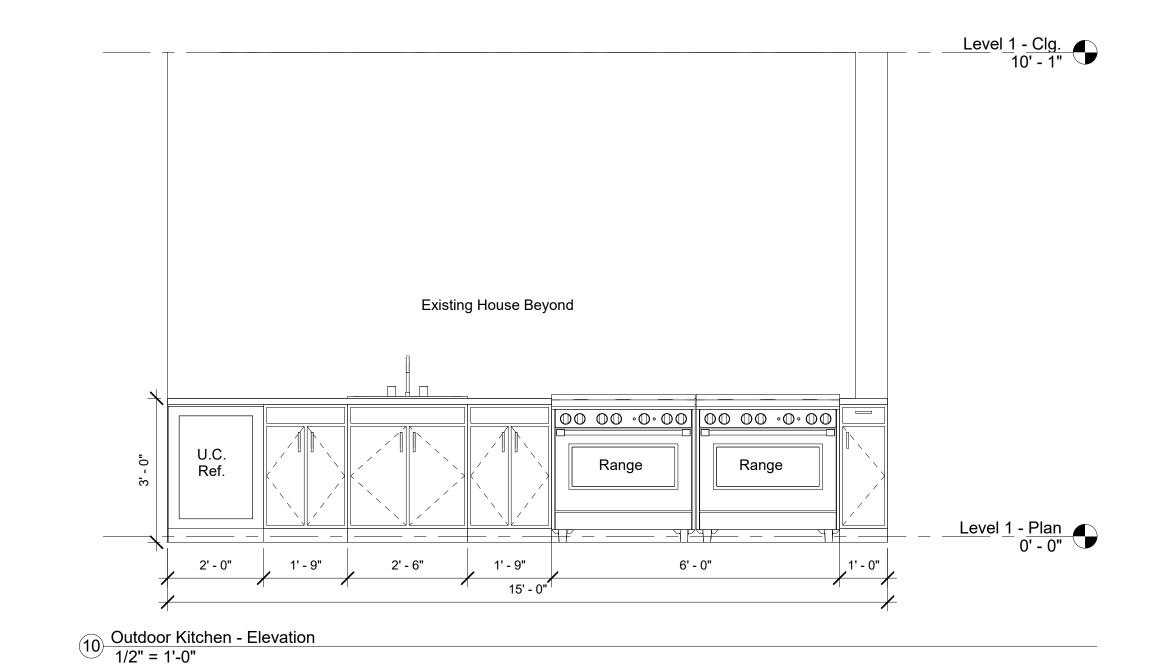


2 Master Bath - Elevation 1/2" = 1'-0"











ISSUES DATE: 12/3/2021 DRAWN BY: CML

PROJECT NUMBER: 216507

ARELLANO

CUSTOM DESIGNS

A | American Institute
B | D | of Building Design

Office: (830) 201-4586

info@acustomd.com

WWW.ACUSTOMD.COM

MEMBER

AMERICAN INSTITUTE of BUILDING DESIGN

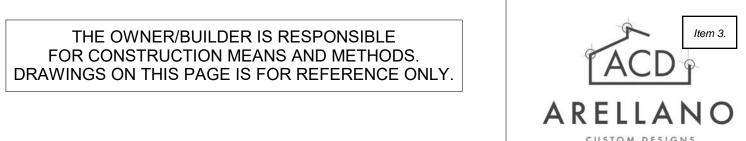
The drawings, specifications, ideas, designs, and arrangements presented herein are and shall

remain the property of ACD. No

part thereof shall be copied, disclosed to others or used in connection with any work or project other than the specific project for

which they were prepared and developed without the written consent of ACD. Visual contact with these drawings shall constitute conclusive evidence of acceptance of these restrictions.

A116



A | American Institute B | D | of Building Design Office: (830) 201-4586

info@acustomd.com WWW.ACUSTOMD.COM **MEMBER**

AMERICAN INSTITUTE of BUILDING DESIGN

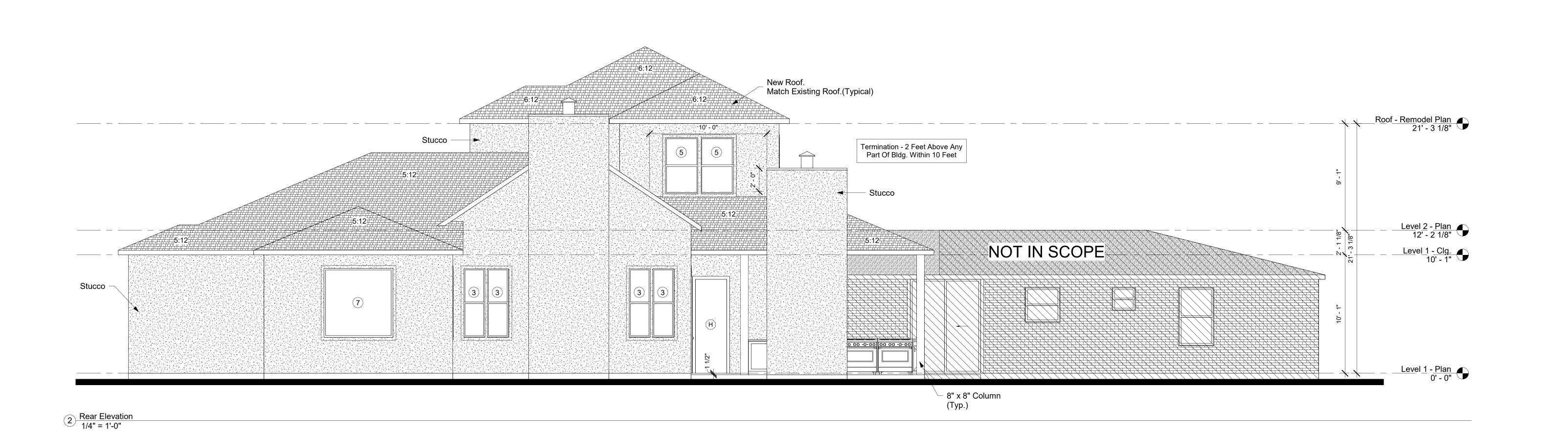
The drawings, specifications, ideas, designs, and arrangements presented herein are and shall remain the property of ACD. No remain the property of ACD. No part thereof shall be copied, disclosed to others or used in connection with any work or project other than the specific project for which they were prepared and developed without the written consent of ACD. Visual contact with these drawings shall constitute conclusive evidence of acceptance of these restrictions.

New Roof.

Match Existing Roof.(Typical) Roof - Remodel Plan 21' - 3 1/8" Termination - 2 Feet Above Any Part Of Bldg. Within 10 Feet Stucco Extend Existing Roof 5:12 5:12 Level 2 - Plan 12' - 2 1/8" 12'-9 1/2" P.L. NOT IN SCOPE <u>Level 1 - Plan</u> _____ 6" x 6" Column (Typ.) _ Stucco

NOT IN SCOPE

1 Front Elevation 1/4" = 1'-0"



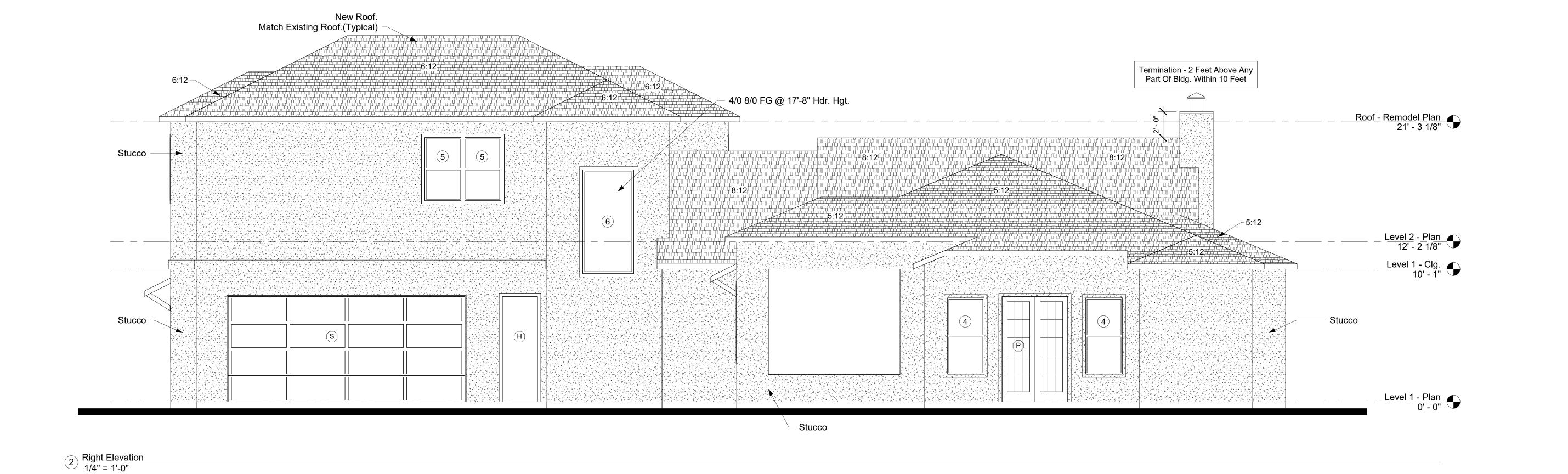
340 Bluff Stre Dripping Springs, T FINAL PLANS

DRAWING TITLE: Remodel Front & Rear Elevations

30" x 42" SCALE: 1/4" = 1'-0"

ISSUES DATE: 12/3/2021 DRAWN BY: CML PROJECT NUMBER: 216507





ARELLANO

A | American Institute | of Building Design

Office: (830) 201-4586
Email:
info@acustomd.com

WWW.ACUSTOMD.COM

MEMBER

A

B

B

AMERICAN INSTITUTE of
BUILDING DESIGN

The drawings, specifications, ideas, designs, and arrangements presented herein are and shall remain the property of ACD. No part thereof shall be copied, disclosed to others or used in connection with any work or project other than the specific project for which they were prepared and developed without the written consent of ACD. Visual contact with these drawings shall constitute conclusive evidence of acceptance of these restrictions.

S40 Bluff Street
Dripping Springs, TX 78620

DRAWING TITLE:

Remodel Left & Right Elevations

30" x 42" SCALE: 1/4" = 1'-0"

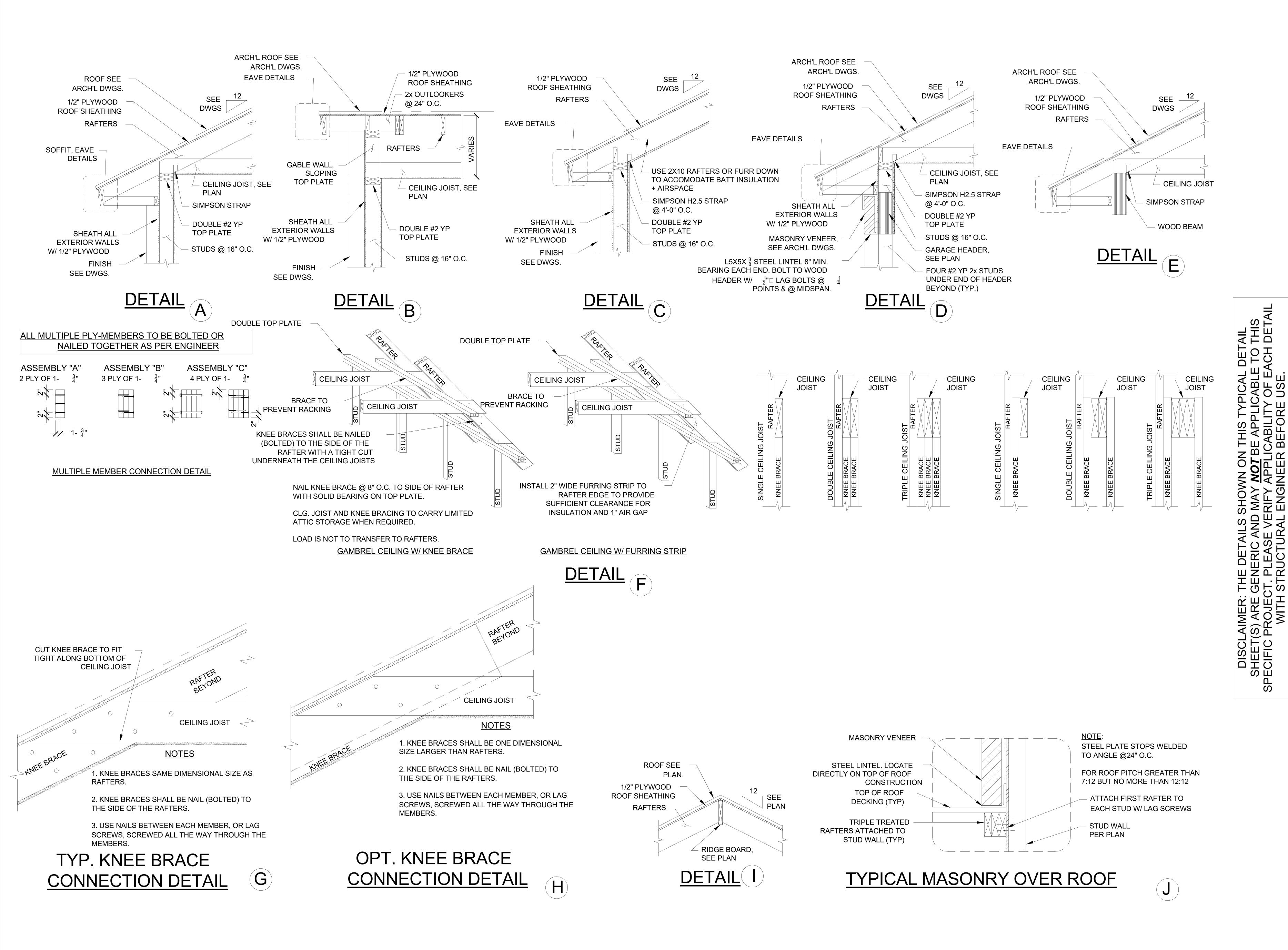
12/3/2021
DRAWN BY:
CML
PROJECT NUMBER:
216507

ISSUES DATE:

216507

NUMBER:

A118 (60)



ARELLANO
CUSTOM DESIGNS

A I American Institute
of Building Design

Office: (830) 201-4586

Email:
info@acustomd.com

WWW.ACUSTOMD.COM

MEMBER

A

B

B

AMERICAN INSTITUTE of
BUILDING DESIGN

The drawings, specifications, ideas, designs, and arrangements presented herein are and shall remain the property of ACD. No part thereof shall be copied, disclosed to others or used in connection with any work or project other than the specific project for which they were prepared and developed without the written consent of ACD. Visual contact with these drawings shall constitute conclusive evidence of acceptance

Slements Remodel Plan 340 Bluff Street

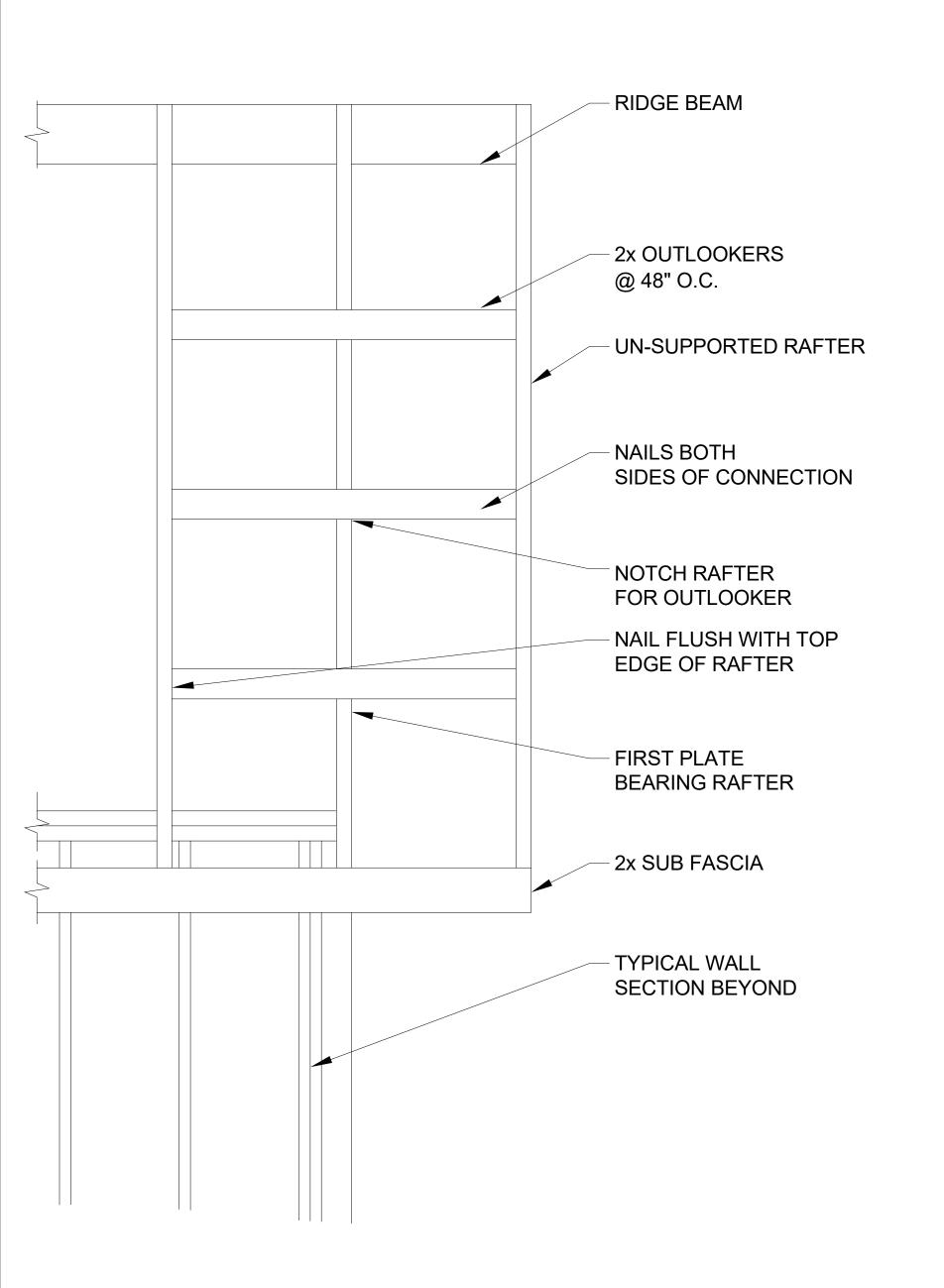
Typical Structural Details

30" x 42" SCALE: 1" = 1'-0"

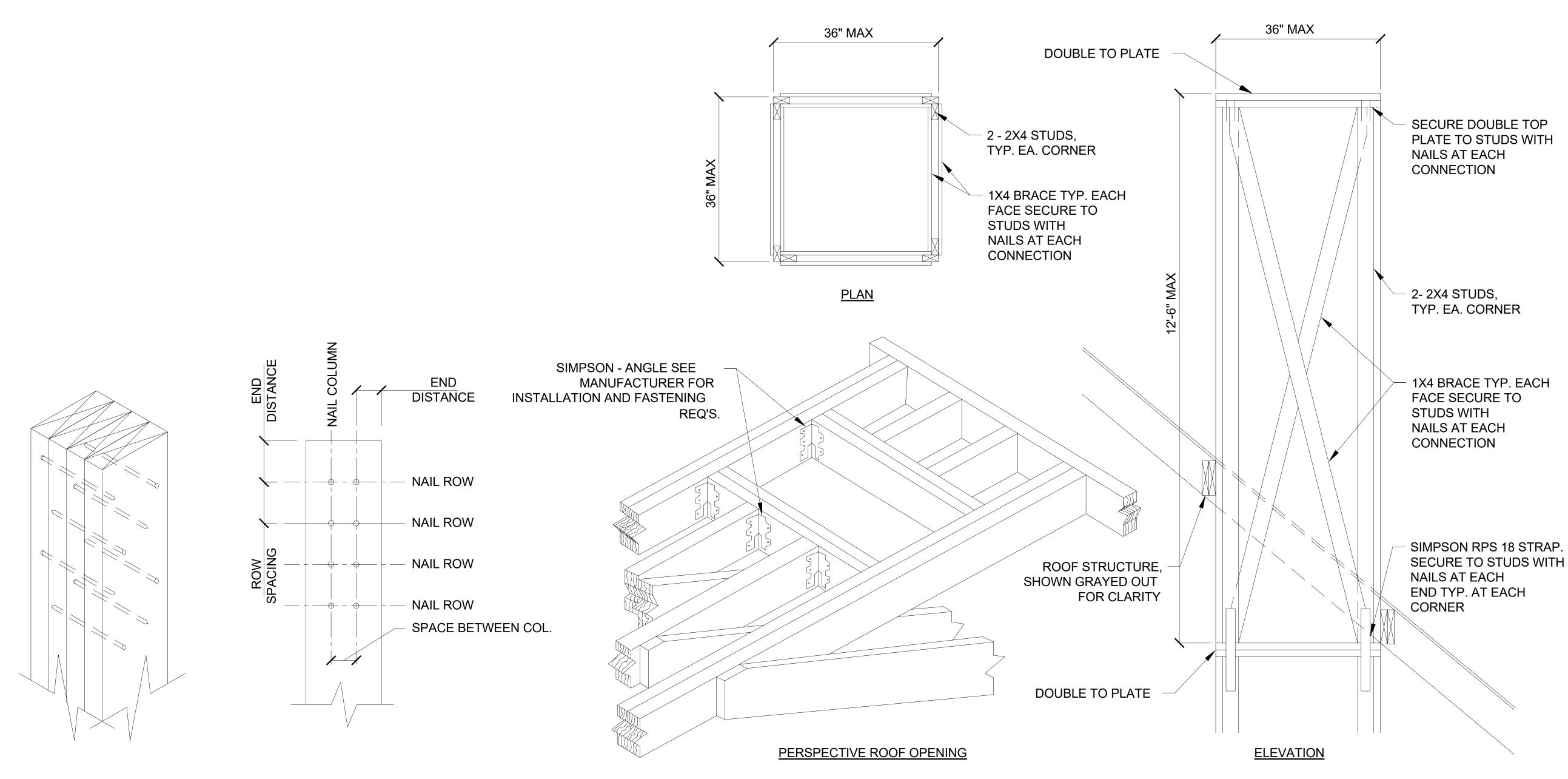
ISSUES DATE:
12/3/2021
DRAWN BY:
CML
PROJECT NUMBER:

216507

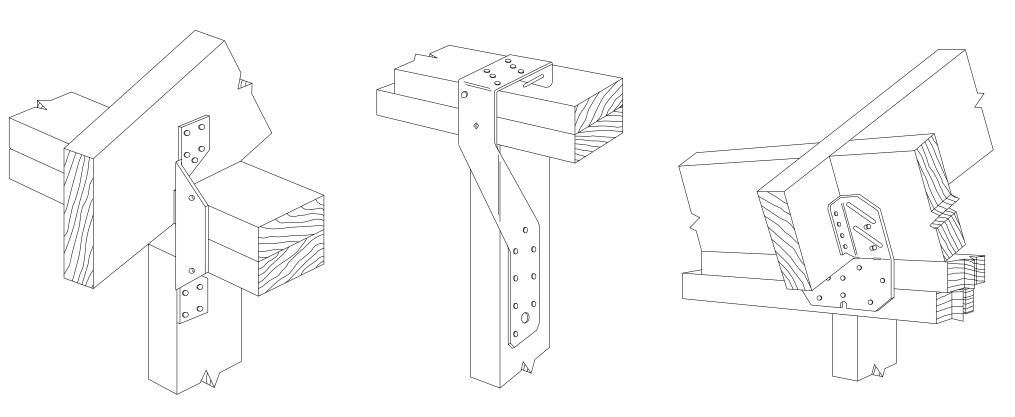
A119 61



TYP. OUTLOOKER DETAIL





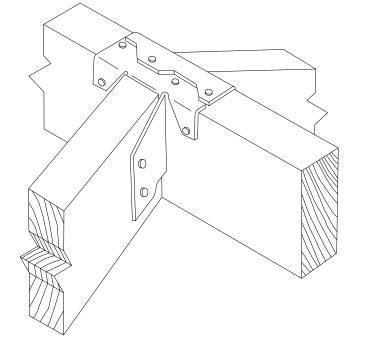


2

SIMPSON STRONG-TIE: H2

SIMPSON STRONG-TIE: H6

SIMPSON STRONG-TIE: H10



SIMPSON STRONG-TIE: RR

STANDARD SIMPSON STRONG-TIE DETAILS PROVIDED BY HTTP://WWW.SIMPSONSTRONGTIE.COM THESE DETAILS SHOULD ONLY BE USED AS REFERENCE OF APPEARANCE AND STYLE NOT FOR INSTALLATION OR FASTENING SPECIFICATIONS. PLEASE REFER TO MANUFACTURER FOR ALL OTHER APPLICABLE INFORMATION REQUIRED FOR THE PROPER INSTALLATION AND FASTENING OF THEIR PRODUCTS.

CHIMNEY FRAMING DETAIL

TOP PLATE FOR GABLE DORMER

STUDS FOR GABLE DORMER

DOUBLE HEADER

TOP PLATE FOR EXTERIOR WALL

CEILING JOISTS, SEE PLAN FOR SIZE AND SPACING

3

DISCLAIMER: THE DETAILS SHOWN ON THIS TYPICAL DETAIL SHEET(S) ARE GENERIC AND MAY **NOT** BE APPLICABLE TO THIS SPECIFIC PROJECT. PLEASE VERIFY APPLICABILITY OF EACH DETAIL WITH STRUCTURAL ENGINEER BEFORE USE.

ARELLANO
CUSTOM DESIGNS

A I American Institute
of Building Design

Office: (830) 201-4586
Email:
info@acustomd.com

WWW.ACUSTOMD.COM

MEMBER

A

B

B

AMERICAN INSTITUTE of
BUILDING DESIGN

The drawings, specifications, ideas, designs, and arrangements presented herein are and shall remain the property of ACD. No part thereof shall be copied, disclosed to others or used in connection with any work or project other than the specific project for which they were prepared and developed without the written consent of ACD. Visual contact with these drawings shall constitute conclusive evidence of acceptance

of these restrictions.

Clements Remodel Plan
340 Bluff Street

ISSUES DATE:

12/3/2021

DRAWN BY:

CML

PROJECT NUMBER:

216507

DRAWING TITLE:

30" x 42" SCALE:

1" = 1'-0"

Typical Structural Details

EET NUMBER:

A120_

ARELLANO
CUSTOM DESIGNS

A I American Institute
B D of Building Design

Office: (830) 201-4586
Email:
info@acustomd.com

WWW.ACUSTOMD.COM

MEMBER

A

B

B

AMERICAN INSTITUTE of
BUILDING DESIGN

The drawings, specifications, ideas, designs, and arrangements presented herein are and shall remain the property of ACD. No part thereof shall be copied, disclosed to others or used in connection with any work or project other than the specific project for which they were prepared and developed without the written consent of ACD. Visual contact with these drawings shall constitute conclusive evidence of acceptance

Clements Remodel Plan
340 Bluff Street

Typical Structural Details

30" x 42" SCALE: 1" = 1'-0"

ISSUES DATE:

12/3/2021

DRAWN BY:

CML

PROJECT NUMBER:

216507

SHEET NUMBER:

A121 63





A | American Institute B | D | of Building Design

> Email: info@acustomd.com WWW.ACUSTOMD.COM

Office: (830) 201-4586

MEMBER

A

B

B

AMERICAN INSTITUTE of
BUILDING DESIGN

The drawings, specifications, ideas, designs, and arrangements presented herein are and shall remain the property of ACD. No part thereof shall be copied, disclosed to others or used in connection with any work or project other than the specific project for which they were prepared and developed without the written consent of ACD. Visual contact with these drawings shall constitute conclusive evidence of acceptance of these restrictions.

Clements Remodel Plan
340 Bluff Street

Dripping Springs, TX 78620

DRAWING TITLE:

Interior Remodel - 3d View

30" x 42" SCALE:

ISSUES DATE:

12/3/2021

DRAWN BY:

CML

PROJECT NUMBER:

216507

A122 64



From: coltclements@gmail.com
Subject: Re: 340 Bluff - Hays District
Date: January 4, 2022 at 12:53 PM
To: keenan@citylightsdesign.com

Hi Keenan,

Yes of course, I was so focused on formula that I neglected to read colors.

Siding - Alabaster White SW 7008 Doors - Iron Ore SW 7069

Thanks! Colt

On Jan 4, 2022, at 12:43 PM, keenan@citylightsdesign.com wrote:

Colt thanks for the speedy quick reply and so sorry for the back n forth...!

I see the paint formulations, but HPC will not know how to read those.... we just need the Mfr's Chip# and a fair representation of the color.

Looks like those are Sherwin Williams paints... do you happen to know the "SW#'s + corresponding Color Name?"

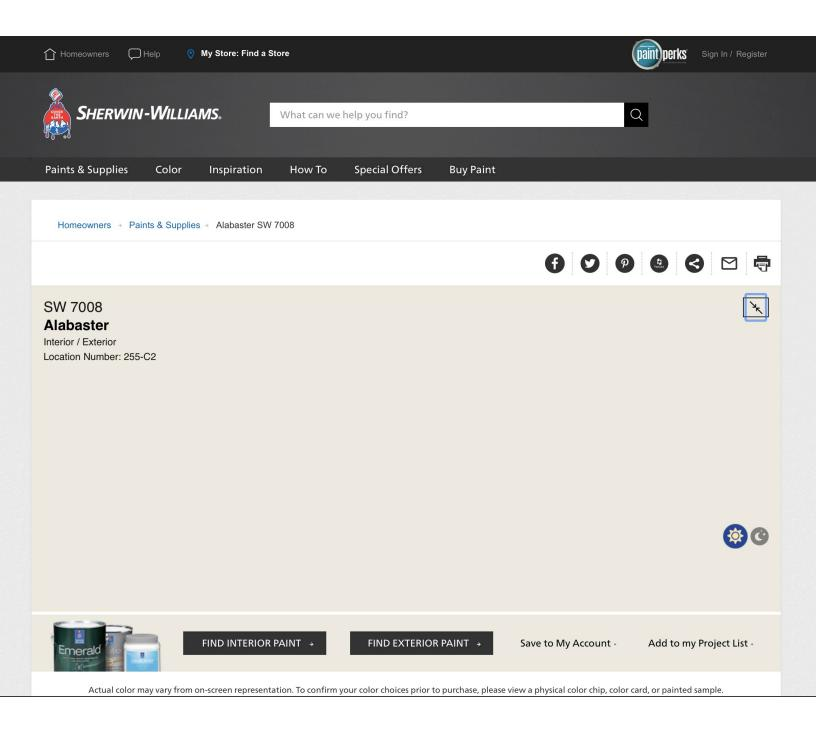
...If so just give them to me and I can easily look them up in my SW color box (also avail. referenced online)...see an example SW color spec from another project attached.

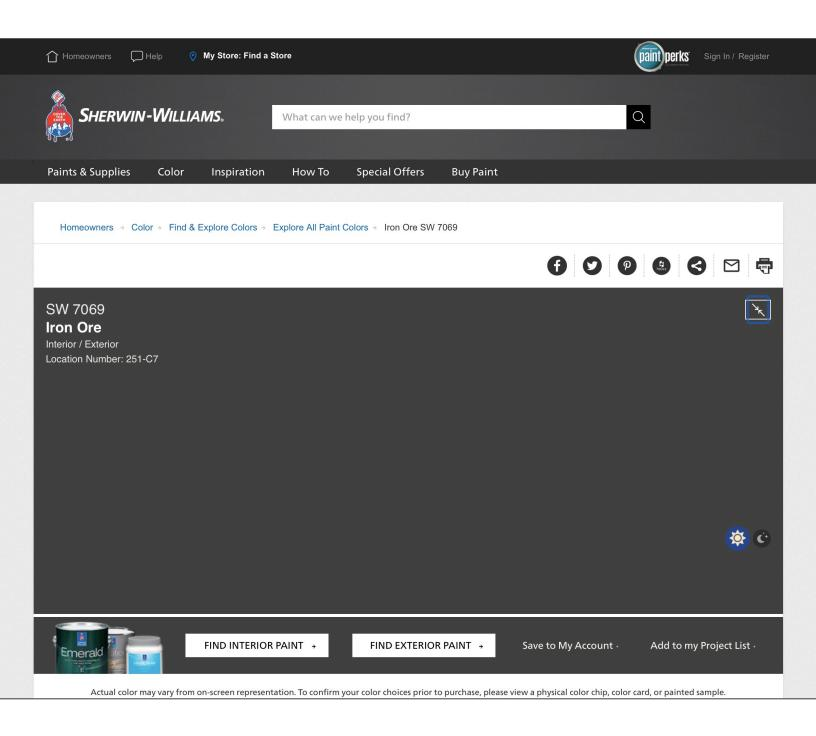
Again apologize, but it will be good to get this in the report.

Thanks for your responsiveness, diligence & patience ... almost there!

Keenan E. Smith, AIA Principal

City Lights Design Alliance P.O. 1166 Dripping Springs, TX 78620 (512) 659-5062 US mobile







HISTORIC PRESERVATION MANUAL CERTIFICATE OF APPROPRIATENESS REVIEW

Date:	January 5, 2022* ("New" #COA2021-0011)					
Project:	Rippy Ranch Supply- Hay Barn Enclosure 345 West Mercer Street, Dripping Springs, TX 78620					
Applicant:	Terry Polk (512) 844-9846 / Pug & Janet Rippy- Owners (512) 656-5902					
Historic Distric	et: Mercer Street Historic District					
2	CS-HO (existing use unchanged)					
Submittals:	Current Photograph Concept Site Plan Color & Materials Samples - Photomontage					
The following re	view has been conducted for the City of Drinning Springs to determine compliance and consistency					

The following review has been conducted for the City of Dripping Springs to determine compliance and consistency with the City of Dripping Springs CODE OF ORDINANCES, Title 2 BUILDING AND DEVELOPMENT REGULATIONS, Chapter 24, BUILDING REGULATIONS, Article 24.07: HISTORIC PRESERVATION, Section 24.07.014: "CRITERIA FOR ISSUANCE OF CERTIFICATE OF APPROPRIATENESS."

Project Type & Description: *Renewal of the Expired #COA2020-0013, with no Changes to the Proposed Scope of Work. "Approval in Concept with Conditions" is recommended.

"Necessary Repairs and Exterior Alterations" Proposed to the "Hay Barn" portion of the existing "Rippy Ranch Supply" building group (F.KA.) "Will Crow Wool & Mohair" (ca. 1939- w/1946 addition). Portions of the group (which are not a part of this COA) are Contributing Resources in the Mercer St. Historic District and the "Dripping Springs Downtown Historic District"- National Register (NRHD).

Review Summary, General Findings: "Approval in Concept With Conditions"

General Compliance Determination- ☐ Compliant ☐ Non-Compliant ☐ Incomplete

City of Dripping Springs
P.O. Box 384
Dripping Springs, Texas 78620
512-858-4725

Staff Recommendations: "Approval in Concept with Conditions"

- 1) **Necessary Permits:** Any and all required and applicable City of Dripping Springs Permits shall be obtained prior to beginning work (including: Building Permit).
- 2) Approval in Concept: Historic Preservation Commission Review & Approval is for Design Concept and COA determination only. City Staff shall review Permit Submittal Construction Documents for consistency with this COA, prior to issuance of Building Permits.

CERTIFICATE OF APPROPRIATENESS:

Historic Resource Background / Survey Information:

(NRHP- Resource #29) "Will Crow Wool and Mohair Building (now Rippy Ranch Supply), ca. 1939 with 1946 addition. Contributing."

"This frame store and warehouse building is ... located in the 300 block of Mercer. The building consists of a frame, one-story front-gabled portion connected to a frame addition by a short hyphen. The older front-gabled building volume has a partial-width wooden front porch with a shed-roofed porch roof. A single entry is located on the porch. The later wooden addition has a concrete porch with a shed-roofed porch roof. This building volume has a non-historic second floor addition clad in corrugated metal.

Will Crow built a wooden building in 1937 for wool and mohair, which were popular agricultural products at that time. Crow also sold hardware from the building. In 1939, the building burned down but Crow soon built a similar structure in its place. He added a wooden addition that faced Mercer Street and outfitted it as the town's first hardware store in 1946. Despite changes over the years, the Will Crow Wool and Mohair building is recognizable to its period of significance."

(Source: US Dept. of the Interior / Mercer Street NRHP Registration #13000504- 5/31/15)

"Rippy Ranch Supply- Hay Barn," the subject of this COA, is a contemporary Pre-Engineered Steel Structure clad with Pre-Finished Metal Panel Siding. It is located on Lots 9, 10 & 11 of Block 7, behind the original buildings described, facing and accessed from Wallace Street. A relatively recent structure, it does not date to the period of historic significance of the older buildings in the Rippy Ranch Supply building group, which face Mercer Street. It does not contain historic material or exhibit distinguishing architectural features, nor display distinctive stylistic and characteristic features and examples of skilled craftsmanship, and is therefore not considered a contributing resource to the Mercer St. Historic District.

City of Dripping Springs
P.O. Box 384
Dripping Springs, Texas 78620
512-858-4725

Page 2 of 6

Staff Review Summary:

"Hay Barn- Enclosure, Necessary Repairs and Exterior Alterations" Rippy Ranch Supply"

The scope of work for this COA proposes repairs and alterations necessary to secure the building envelope, enclose it, and provide improved functionality for the existing feed storage / pickup facility. While not a "Contributing Resource per se" to the Mercer St. Historic District, this utilitarian building plays an integral role in maintaining the ongoing operations of Rippy Ranch Supply, which in and of itself, and continuing to this day, provide a vital service to Dripping Spring's ranching community, contribute to the viability of a "working downtown," give an authentic character to Mercer St, and serve as a "living connection" to the town's agrarian past and the rural heritage of North Hays County.

Proposed repairs include replacement of existing rusted metal siding panels. Exterior alterations include the enclosure of the south (Wallace Street) side, which is now open to the elements and unclad. The new Wallace Street elevation proposes metal panels consistent in type and color to the existing building, and adds series of four (4) new overhead doors to provide feed pickup access, complete the enclosure, and provide security. The visual affect of this work will be to enclose and finish the Wallace Street portion of this Barn consistent with the look and feel of the existing building. An additional result will be to protect and secure the barns' contents, and screen them from view. A new concrete slab is proposed on the interior, replacing the existing dirt floor, providing an improved, more durable working surface for moving palletized feed storage, and facilitating a tight building envelope & wall enclosure detailing.

The older portions of Rippy Ranch Supply, on Lot 3-4 of "Original Town of Dripping Springs, Block 7" will remain unaltered, but will benefit from the proposed Hay Barn improvements by allowing transfer of heavy palletized feed materials into the Hay Barn, relieving structural loads and facilitating the "Protection & Stabilization" program proposed in conjunction with a previously-approved COA.

The end result of the proposed scopes of work for the Hay Barn leaves the existing building footprints unchanged, and preserves it's essential forms, massing, rooflines, and primary building materials, while maintaining the rural and agrarian look, feel & architectural character of this significant group of eclectic, rambling and informal buildings.

Staff Findings & Recommendations:

- 1) **Findings for "Appropriateness."** Staff finds the approach, design concept & proposal to be consistent with the vision, development guidelines and standards established for the Mercer St. Historic District (see detailed Compliance Review below).
- 2) **Approval in Concept** is recommended. Construction Documents shall be reviewed for consistency with this COA prior to issuance of Building Permits (Condition of Approval #2).

* * *

City of Dripping Springs
P.O. Box 384
Dripping Springs, Texas 78620
512-858-4725

"Mercer Street Design and Development Standards"

Compliance Review / Statement: The proposed scope of work as described in the Application and submitted information is found to be appropriate and consistent with applicable design and development standards (Comparative Summary Below), and "Approval with Conditions" is therefore recommended.

Character/Vision: Consistent: "Preserve Historic Resources- Rehab & Adaptive Re-Use; Promote Revitalization."

Design Principles: Consistent: "New Construction shall be compatible with surroundings."

Preferred Uses: Consistent: "Full Mix of Uses Allowed."

Site Planning & Building Placement: N/A- (Existing) Building Placement not affected.

Parking Arrangement: N/A- (Existing) Parking Arrangement not affected.

Building Footprint / Massing / Scale: N/A- (Existing) Building Footprint not affected.

Street Frontage / Articulation: N/A- (Existing) Building Frontage Configuration not affected.

Porches: N/A- (Existing) Building Configuration not affected.

Roofs: N/A- (Existing) Building Roof not affected.

Materials: Consistent: New material (metal siding panels) consistent with Existing Building & context.

Color Palette: Consistent: "Tan Colored Metal Wall Panels" ... to match Existing Building. OK.

Tree Preservation: N/A- No proposed impact to any existing trees.

Landscape Features: N/A- no existing landscape features affected.

* * *

<u>CRITERIA FOR CERTIFICATE OF APPROPRIATENESS</u> (SECTION 24.07.014)

(a)	STANDARDS & DESIGN GUIDELINES OBSERVED:						
	Project is guided by applicable	Historic Preser	vation Standards and l	Design Guidelines.			
	See detailed summary above.	Compliant	☐ Non-Compliant	☐ Not Applicabl			

City of Dripping Springs
P.O. Box 384
Dripping Springs, Texas 78620
512-858-4725

Page 4 of 6

71

(b)	MINIMAL ALTERATION: Reasonable efforts made to adapt property requiring minimal alteration of build structure, object site & environment.			
	ı	Compliant	☐ Non-Compliant	☐ Not Applicable
(c)	ORIGINAL QUALITIES PRESERVED: Distinguishing original qualities or characteristics not destroyed. Removal or alteration of historic material or distinguishing architectural features avoided.			
	I	Compliant	☐ Non-Compliant	☐ Not Applicable
(d)	PERIOD APPROPRIATENESS: Buildings, structures, objects, sites recognized as products of their own time. Alterations without historic basis or creating an earlier appearance discouraged.			
	ı	Compliant	☐ Non-Compliant	☐ Not Applicable
(e)	CUMULATIVE & ACQUIRED SIGNIFICANCE: Cumulative changes with acquired and contributing significance are recognized and			
	respected.	☐ Compliant	☐ Non-Compliant	Not Applicable
(f)	DISTINCTIVE STYLISTIC FEATURES & CRAFTSMANSHIP: Distinctive stylistic and characteristic features and examples of skilled craftsmanship are			
	retained where possible.	☐ Compliant	☐ Non-Compliant	Not Applicable
(g)	DETERIORATED ARCHITECTURAL FEATURES: Deteriorated architectural features repaired rather than replaced. Necessary replacements reflect replaced materials. Repair or replacement based on historical evidence not conjecture or material availability.			
	ı	Compliant	☐ Non-Compliant	☐ Not Applicable
(h)	NON-DAMAGING SURFACE CLEANING METHODS: Surface Cleaning Methods prescribed are as gentle as possible. No sandblasting or other			
	damaging cleaning methods.	☐ Compliant	☐ Non-Compliant	Not Applicable
(i)	ARCHEOLOGICAL RESOURCES PRESERVED: Reasonable efforts made to protect and preserve archeological resources affected by, or adjacent to project.			
	adjacent to project.	☐ Compliant	☐ Non-Compliant	Not Applicable

City of Dripping Springs
P.O. Box 384

Dripping Springs, Texas 78620 512-858-4725

Page 5 of 6

72

(j)	CONTEMPORARY DESIGN- CONTEXT SENSITIVE & COMPATIBLE: Contemporary alterations & additions do not destroy significant historical, architector cultural material and are compatible with the size, scale, color, material and characteristic of the property, neighborhood or environment.		
	☐ Compliant ☐ Non-Compliant ☐ Not Applicable		
(k)	RETROVERSION- ESSENTIAL FORM & INTEGRITY UNIMPAIRED: Future removal of new additions & alterations will leave the essential form & integrity of building, structure, object or site unimpaired.		
	☐ Compliant ☐ Non-Compliant ☐ Not Applicable		
(l)	PAINT COLORS- HISTORICAL BASIS: Paint colors based on duplications or sustained by historical, physical or pictorial evidence, not conjecture.		
	Compliant \square Non-Compliant \square Not Applicable		
(m)	HISTORIC DISTRICT CONTEXT- OVERALL COMPATIBILITY: Construction plans are compatible with surrounding buildings and environment vis. height, gross volume and proportion.		
	☐ Compliant ☐ Non-Compliant ☐ Not Applicable		
<u>APPL</u>	ICATION FOR CERTIFICATE OF APPROPRIATENESS (SECTION 24.07.015)		
(g)	EXPEDITED PROCESS FOR SMALL PROJECTS: ELIGIBILITY = "Not Eligible" Expedited process for small projects (cumulative costs < \$10,000); must be "No" to all:		
	Building Footprint Expansion/Reduction? Façade Alterations facing Public Street or ROW? Color Scheme Modifications? Substantive/Harmful Revisions to Historic District? Yes No No		
Please	* * * contact (512) 659-5062 if you have any questions regarding this review.		
	- film		
By:	Keenan E. Smith, AIA Historic Preservation Consultant		

City of Dripping Springs
P.O. Box 384
Dripping Springs, Texas 78620
512-858-4725



CITY OF DRIPPING SPRINGS

PHYSICAL: 511 Mercer Street • MAILING: PO Box 384

Dripping Springs, TX 78620

• 512.858.4725 • www.cityofdrippingsprings.com

CERTIFICATE OF APPROPRIATENESS APPLICATION

District Located or Landmark: ■ Mercer Street □ Old Fitzhugh Road □ Hays Street			
☐ Individual Landmark (Not in an Historic District)			
CONTACT INFORMATION			
APPLICANT NAME: Terry Polk			
STREET ADDRESS: 1801 Pursley Road Dripping Springs, Texas 78620			
PHONE: 512-844-9846 EMAIL: terrypolk@people.pc.com			
PROPERTY OWNER NAME (if different than Applicant): Pug and Janet Rippy			
STREET ADDRESS: 345 West Mercer Street Dripping Springs, Texas 78620			
PHONE: 512-656-5902 EMAIL: jznetrippy@gmail.com			
PROJECT INFORMATION			
Address of Property (Structure/Site Location): 345 West Mercer Street (subject building is actually on Wallace Street)			
Zoning Classification of Property: CS			
Description of Proposed Use of Property/ Proposed Work:			
Property use will not change - Feed Storage / Enclose open south side of building with matching metal panels, install 4 overhead coiling doors, repair/replace metal siding on rear elevation that has rusted, pour new concrete flatwork floor within the confines of the concrete perimeter beams at edges of building			
Description of How Proposed Work will be in Character with Architectural and/or Historical Aspect of			
Structure/Site and the Applicable Zoning Requirements:			
Building has always been a feed storage/pick-up facility and will continue to be so. Proposed work will now not allow contents of feed storage to be seen from the public road (Wallace Street). Primary reasons for the work are repair of rusted metal panels and to secure the building so that palletized feed now stored in the back portion of the Ranch Supply building can be moved to this building in preparation of stabilization of Ranch Supply building during demo of other project. Gets the weight out of the building. Palletized feed needs to be protected from varmints.			
Estimated Cost of Proposed Work: \$62,000			
Intended Start Date of Work: ASAP Intended Completion Date of Work: 3 weeks			

CERTIFICATE OF APPROPRIATENESS SUBMITTAL CHECKLIST

CHECKLIST				
Staff	Applicant			
	V	Current photograph of the property and adjacent properties (view from street/right-of-way)		
	√	Concept Site Plan: A drawing of the overall conceptual layout of a proposed development, superimposed upon a topographic map or aerial photo which generally shows the anticipated plan of development		
	V	Elevation drawings/sketches of the proposed changes to the structure/site		
	√	Samples of materials to be used		
		Color chips of the colors which will be used on the structure (if applicable)		
		Sign Permit Application (if applicable)		
		Building Permit Application (if applicable)		
		Application for alternative exterior design standards and approach (if applicable)		
		Supplemental Design Information (as applicable)		
		Billing Contact Form		
		Proof of Ownership-Tax Certificate or Deed		

SIGNATURE OF APPLICANT

SIGNATURE OF PROPERTY OWNER AUTHORIZING THE WORK

 $\frac{\frac{12/9}{252}}{\frac{12-9-2021}{2021}}$

Date Received: Received By:
Project Eligible for Expedited Process: ☐ Yes ☐ No
Action Taken by Historic Preservation Officer: Approved Denied
☐ Approved with the following Modifications:
SIGNATURE OF HISTORIC PRESERVATION OFFICER DATE
Date Considered by Historic Preservation Commission (if required):
☐ Approved ☐ Denied
☐ Approved with the following Modifications:
Historic Preservation Commission Decision Appealed by Applicant: ☐ Yes ☐ No
Date Appeal Considered by Planning & Zoning Commission (if required):
☐ Approved ☐ Denied
☐ Approved with the following Modifications:
Planning & Zoning Commission Decision Appealed by Applicant: ☐ Yes ☐ No
Date Appeal Considered by City Council (if required):
☐ Approved ☐ Denied
☐ Approved with the following Modifications:

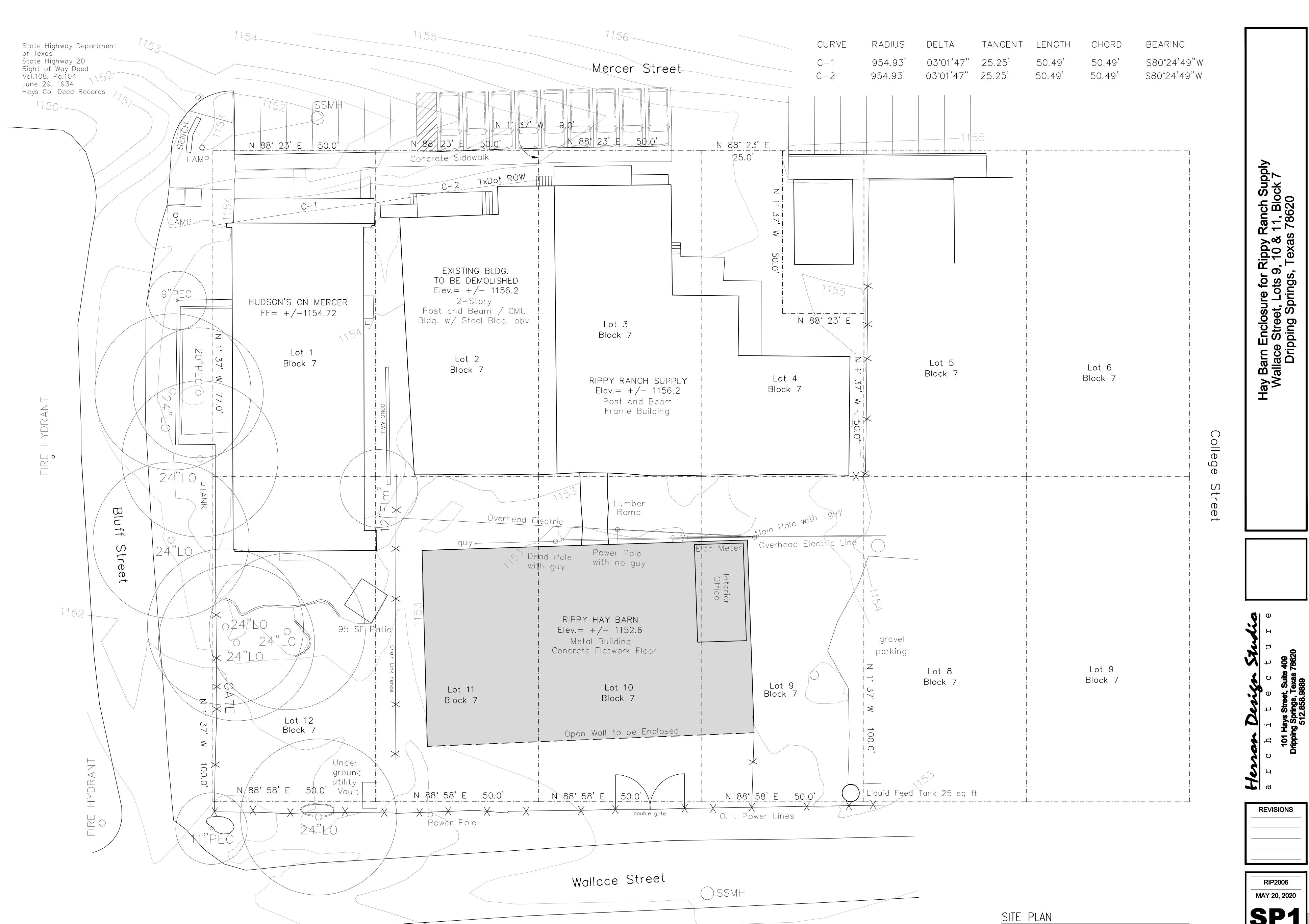
Submit this application to City Hall at 511 Mercer St. /P.O. Box 384, Dripping Springs, TX 78620. Call City Hall at (512)858-4725 if you have questions regarding this application.

Hay Barn Enclosure for Rippy Ranch Supply Wallace Street, Lots 9, 10 & 11, Block 7 Dripping Springs, Texas

Table of Contents

- 1. Cover Sheet
 - 2. Site Plan
- 3. Site Photo
- 4. Site Photo
- 5. Site Photo
- 6. Site Photo
- 7. Site Photo
- 8. Site Photo
- 9. Site Photo
- 10. Floor Plan
- 11. Front & Rear Exterior Elevations
- 12. Left and Right Exterior Elevations
- 13. Color Rendering of Wallace Street Elevation
 - 14. Color and Materials Selections

Herron Design Studio architecture 101 Hays Street, Suite 409 Dripping Springs, Texas 78620 512.858.9889






SCALE : 1" = 10'-0"

1 - Site Photo of Front Elevation (from Wallace Street)



Herron Design Studio architecture 101 Hays Street, Suite 409 Dripping Springs, Texas 78620 512.858.9889

2 - Site Photo of Left Elevation (from Wallace Street)



Herron Design Studio architecture 101 Hays Street, Suite 409 Dripping Springs, Texas 78620 512.858.9889

Item 4

3 - Site Photo of Left Elevation (from NW Corner of Structure)



Herron Design Studio architecture 101 Hays Street, Suite 409 Dripping Springs, Texas 78620 512.858.9889

3 - Site Photo of Rear Elevation (from NW Corner of Structure)



Herron Design Studio architecture 101 Hays Street, Suite 409 Dripping Springs, Texas 78620 512.858.9889

5 - Site Photo of Right Elevation (from NE Corner of Structure)



Herron Design Studio architecture 101 Hays Street, Suite 409 Dripping Springs, Texas 78620 512.858.9889

6 - Site Photo of Right Elevation (from Mazama's Parking Lot)

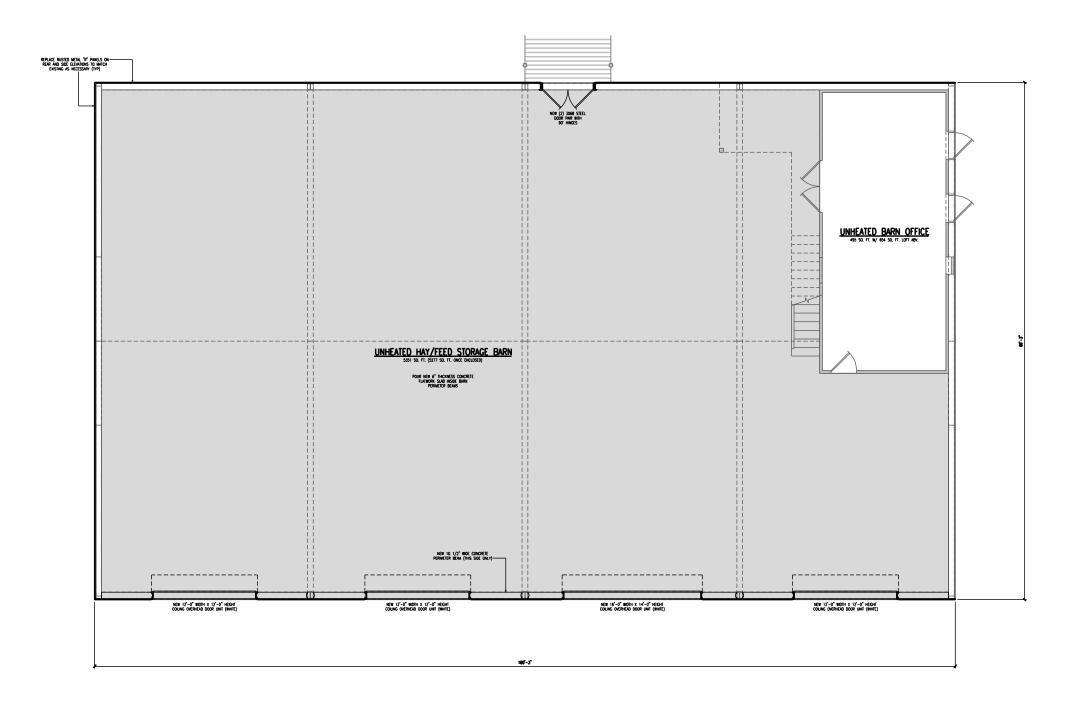


Herron Design Studio architecture 101 Hays Street, Suite 409 Dripping Springs, Texas 78620 512.858.9889

7 - Site Photo of Front Elevation (SE Corner from Wallace Street)



Herron Design Studio architecture 101 Hays Street, Suite 409 Dripping Springs, Texas 78620 512.858.9889



FLOOR PLAN

Hay Barn Enclosure for Rippy Ranch Supply Wallace Street, Lots 9, 10 & 11, Block 7 Dripping Springs, Texas 78620

u r e

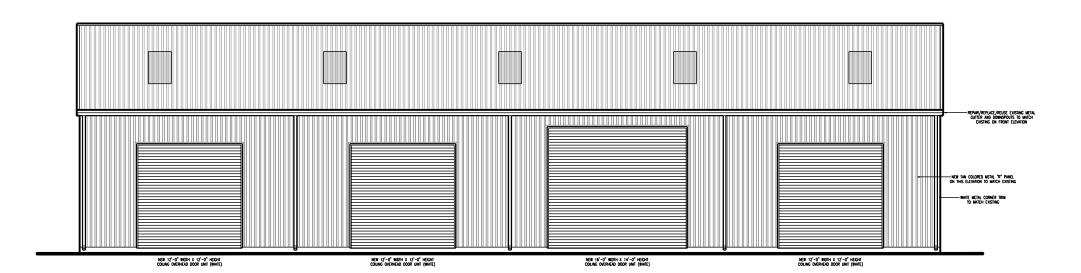
c h i t e c t u r e 101 Haya Street, Suite 409
Dinocha Soninsa. Towas 78500

REVISIONS



The state of the s

REAR ELEVATION FACES MORNING



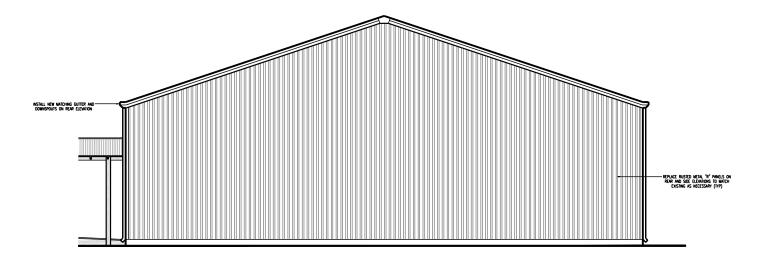
FRONT ELEVATION FACES SOUTH

Hay Bam Enclosure for Rippy Ranch Supply Wallace Street, Lots 9, 10 & 11, Block 7 Dripping Springs, Texas 78620

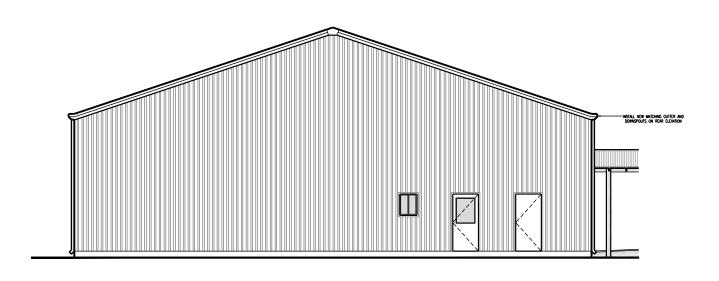
r c h i t e c t u r e
101 Hays Street, Suite 409
Dipping Springs, Texas 78620







LEFT ELEVATION



RIGHT ELEVATION MACE LAST

Hay Barn Enclosure for Rippy Ranch Supply Wallace Street, Lots 9, 10 & 11, Block 7 Dripping Springs, Texas 78620

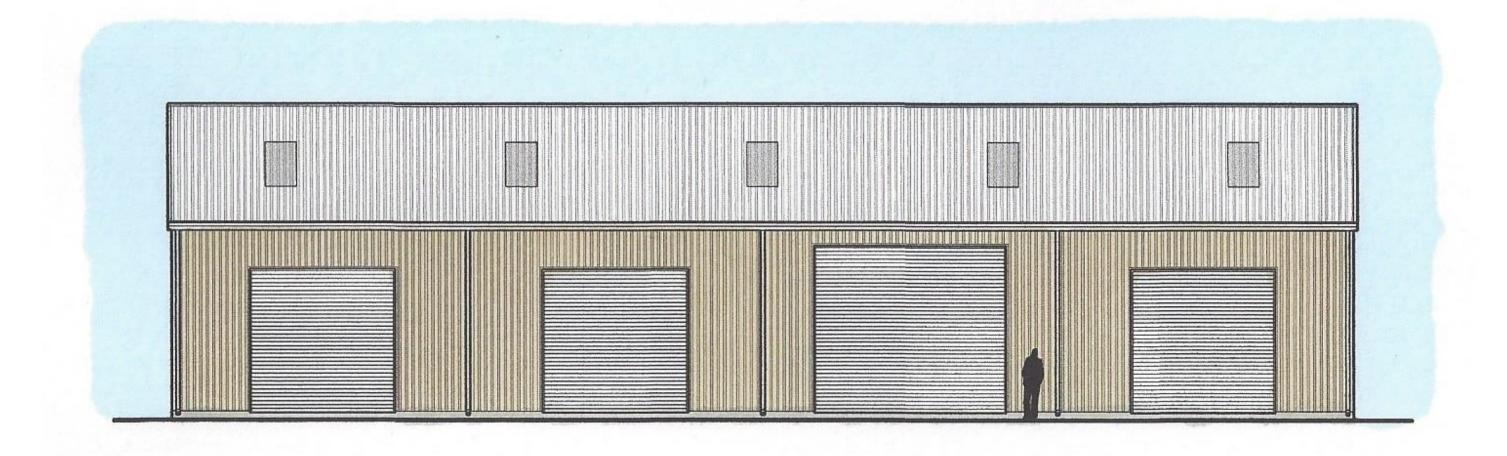
c h i t e c t u r e

101 Haye Street, Suite 409

Dhipping Springs, Texas 78620



Color Rendering of Front Elevation (facing Wallace Street)



Herron Design Studio architecture 101 Hays Street, Suite 409 Dripping Springs, Texas 78620 512.858.9889

Exterior Materials & Colors



Tan Colored Metal Wall "R" Panels to match Existing Metal Wall "R" Panels

Herron Design Studio architecture 101 Hays Street, Suite 409 Dripping Springs, Texas 78620 512.858.9889