

AGENDA CITY OF CEDAR FALLS, IOWA PLANNING AND ZONING COMMISSION MEETING WEDNESDAY, MAY 08, 2024 5:30 PM AT CITY HALL, 220 CLAY STREET

Call to Order and Roll Call

Approval of Minutes

1. Planning and Zoning Commission Regular Meeting Minutes for April 24, 2024

Public Comments

Old Business

None

New Business

 Minor Plat –West Fork Crossing 1st Addition Lot 25 and Lot 26 Minor Subdivision Plat (MP24-001)
 Petitioner: Emsad and Edita Begic, Owners; Nick Brewer, Engineer
 Previous discussion: none

Recommendation: Approval **P&Z Action:** hear public comments and make a recommendation to City Council

3. HWY-1 Site Plan – Boulder Tap House Restaurant on Lot 3 of Pinnacle Prairie Commercial South, Phase V, and Lot 2 of Phase VI Petitioner: L&M Investments, LLC; Oster Partners, LP, Owners; CGA Consultants, Inc, Engineer; Fusion Architects, Inc, Architect Previous discussion: none Recommendation: Approval P&Z Action: hear public comments and make a recommendation to City Council

Commission Updates

Adjournment

Reminders:

- * May 22 and June 12 Planning & Zoning Commission Meetings
- * May 20 and June 3 City Council Meetings

Cedar Falls Planning and Zoning Commission Regular Meeting April 24, 2024 Cedar Falls, Iowa

MINUTES

The Cedar Falls Planning and Zoning Commission met in regular session on April 24, 2024 at 5:30 p.m. at City Hall. The following Commission members were present: Alberhasky, Hartley, Henderson, Johnson, Moser, Sorensen. Grybovych, Leeper and Stalnaker were absent. Karen Howard, Planning and Community Services Manager and Michelle Pezley, Planner III, were also present.

- 1.) Chair Hartley noted the Minutes from the April 10, 2024 regular meeting are presented. Sorenson made a motion to approve the Minutes as presented. Alberhasky seconded the motion. The motion was approved unanimously with 6 ayes (Alberhasky, Hartley, Henderson, Johnson, Moser and Sorensen), and 0 nays.
- 2.) The first item of business was a street vacation for a portion of alley between Longview Street and Cedar Street. Chair Hartley introduced the item and Ms. Pezley provided background information. She explained that the applicant proposes to vacate a portion of an alley that abuts his property. She discussed the three criteria that need to be met for a vacation and noted that all have been met. Staff recommends approval of the vacation.

The petitioner stated that he has spoken to the neighbors and has filled out the appropriate paperwork.

Sorensen made a motion to approve the item. Johnson seconded the motion. The motion was approved unanimously with 6 ayes (Alberhasky, Hartley, Henderson, Johnson, Moser and Sorensen), and 0 nays.

3.) As there were no further comments, Soneson made a motion to adjourn. Alberhasky seconded the motion. The motion was approved unanimously with 6 ayes (Alberhasky, Hartley, Henderson, Johnson, Moser and Sorensen), and 0 nays.

The meeting adjourned at 5:37 p.m.

Respectfully submitted,

Karen Howard Community Services Manager

banne Goodrick

Joanne Goodrich Administrative Assistant



DEPARTMENT OF COMMUNITY DEVELOPMENT

City of Cedar Falls 220 Clay Street Cedar Falls, Iowa 50613 Phone: 319-273-8600 Fax: 319-268-5126 www.cedarfalls.com

MEMORANDUM

Planning & Community Services Division

- TO: Planning and Zoning Commission
- **FROM:** Michelle Pezley, AICP, Planner III

Matthew Tolan, EI, Civil Engineer II

- **DATE:** May 8, 2024
- SUBJECT: Replat of lots 25 and 26 of West Fork Crossing
 - REQUEST: West Fork Crossing 1st Addition Lot 25 and Lot 26 Minor Subdivision Plat (Case # MP24-001)
 - PETITIONER: Emsad and Edita Begic, Owners; Nick Brewer P.E, applicant
 - LOCATION: 1814 and 1830 Breckenridge Street

PROPOSAL

The Begics purchased 1814 and 1830 Breckenridge Street (West Fork Crossing First Addition Lots 25 and 26) to build one large single-family house. After designing their house, they realized that they would only need part of Lot 25. The Begics request a minor plat to increase the size of Lot 26 to accommodate the large house, but maintain Lot 25 as a buildable lot for another house in the future.

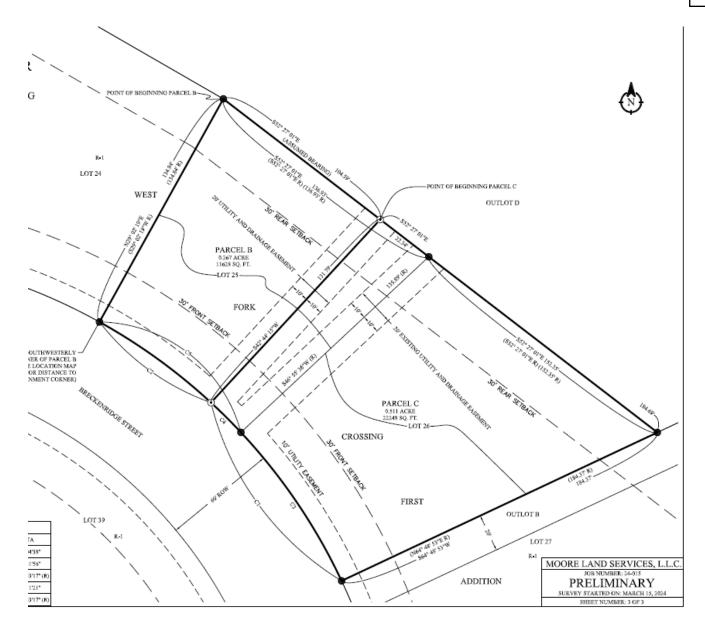
BACKGROUND

1814 and 1830 Breckenridge Street are part of the newly created plat of West Fork Crossings First Addition. The City Council approved the final plat and accepted the improvements in January of 2024. The subdivision is within the R-1 Zoning District. A 20-foot drainage and utility easement straddles the shared property line. There is a storm sewer pipe that was installed within this easement. Stormwater flows from the street through this pipe and outlets into the stormwater basin located to the rear of these lots.

ANALYSIS

The applicant proposes to shift the lot line to increase the size of Lot 26, thus reducing the size of Lot 25. The minimum lot size for a one-unit dwelling in the R-1 Zoning District is 9,000 square feet with a minimum lot width of 75 feet. The proposal meets the minimum lot size requirement as the applicant proposes Parcel B (Lot 25) to be 11,630 square feet and 80 feet wide at the front setback line, while Parcel C (Lot 26) will increase in size to 22,248 square feet.

Item 2.



The existing storm sewer pipe that is located within the easement that currently straddles the shared property line is too costly to move, so the applicant proposes to keep the existing drainage easement, the entirety of which would be located on the enlarged Lot 26. They plan to build a flat driveway over this easement to access a side entry garage (see attached site plan) and have acknowledged in the owner's statement that they understand that if the City ever needs to do maintenance on the storm sewer or other utilities within this easement, such that the driveway needs to be removed, that the owner will have to replace it at their expense.

In addition, the applicant will be required to establish a second drainage easement to convey overland drainage from the street to the storm water management facility. To meet this requirement, the applicant proposes a new 20-foot easement that straddles the new shared lot line between Parcel B and C. The drainage easements must be kept free of any obstruction including landscaping features, fences, berms, regrading, or similar obstructions that can change or alter the drainage patterns.

TECHNICAL COMMENTS

City technical staff, including Cedar Falls Utilities (CFU) personnel, has reviewed the proposed plat. Cedar Falls Utilities (CFU) has reviewed the Minor Plat for Lots 25-26 of the West Fork Crossing development. The existing utility box and stormwater intake will remain in place, so the driveway will have to be constructed in a manner that will not interfere with this infrastructure and will be reviewed with the site plan submitted with the building permit.

The property is located outside the floodplain overlay district.

A courtesy mailing was sent to the neighboring property owners.

STAFF RECOMMENDATION

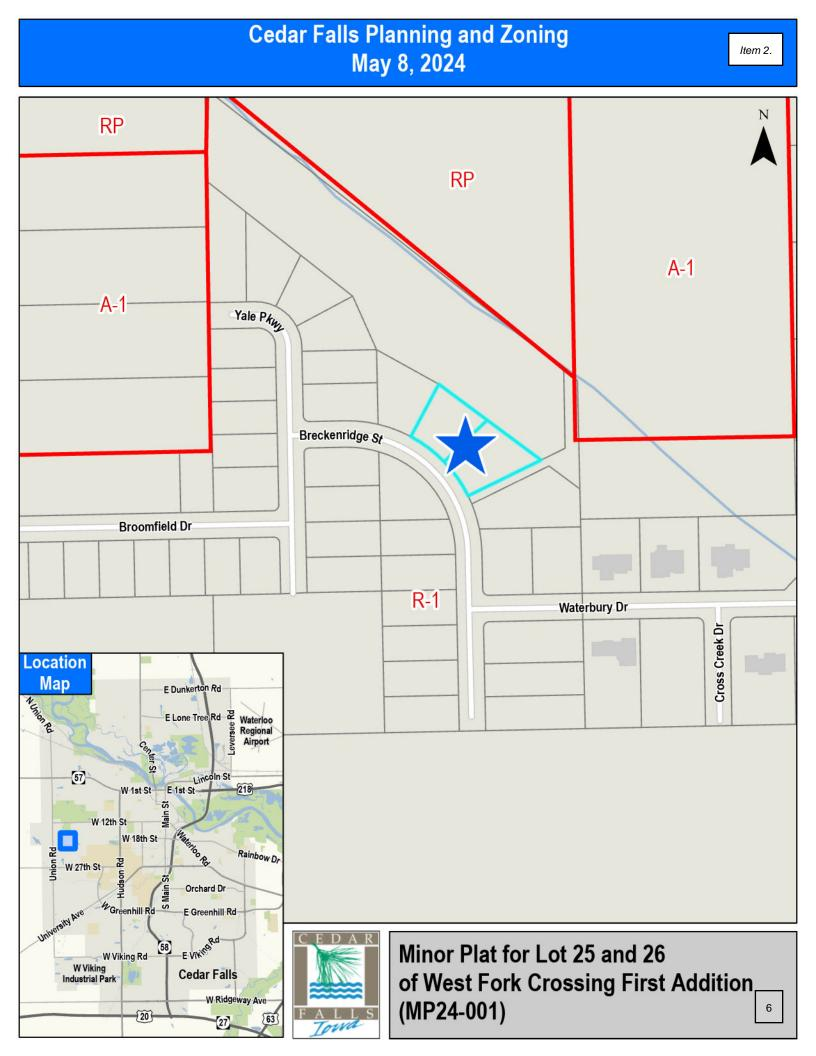
Staff reviewed Minor Plat case #MP24-001, and recommends approval with the following stipulations:

- 1. Any comments or direction specified by the Planning and Zoning Commission.
- 2. Conformance with all city staff recommendations and technical requirements.

Staff recommends that if the Commission has no questions or concerns that require further review, the Commission make a recommendation to the Council.

PLANNING & ZONING COMMISSION

Discussion 5/8/2024



RECORDER'S INDEX
COUNTY: BLACK HAWK
SECTION: 15-T89N-R14W
QUARTER SECTION: NW
CITY: CEDAR FALLS
SUBDIVISION: WEST FORK CROSSING FIRST ADDITION
BLOCK: N/A
LOT(S): PARCEL B AND PARCEL C (IN LOTS 25 AND 26)
PROPRIETORS: EMSAD BEGIC AND EDITA BEGIC
REQUESTED BY: NICK BREWER (BREWER CIVIL, LLC)

FOR RECORDER'S USE ONL

PREPARED BY/RETURN TO: MOORE LAND SERVICES, L.L.C., 13789 DOMINO ROAD, ELKADER, IA 52043 - PH: (563) 329-1051

PLAT OF SURVEY "WEST FORK CROSSING FIRST ADDITION LOT 25 AND LOT 26 MINOR SUBDIVISION PLAT" A REPLAT OF LOT 25 & 26 OF "WEST FORK CROSSING FIRST ADDITION", CEDAR FALLS, IOWA

NOTE: THIS IS A MINOR SUBDIVISION PLAT OF LOT 25 AND 26 OF WEST FORK CROSSING FIRST ADDITION, CEDAR FALLS, IOWA, AS SHOWN ON THE FINAL PLAT RECORDED IN FILE 2024-00009432, ON FILE IN THE BLACK HAWK COUNTY RECORDER'S OFFICE, WATERLOO, IOWA. FOR THIS MINOR SUBDIVISION PLAT, THE BLACK HAWK COUNTY AUDITOR HAS DESIGNATED THESE PARCELS AS "PARCEL B" AND "PARCEL C"

SURVEY DESCRIPTIONS:

PARCEL B

PARCEL B IN LOT 25 OF WEST FORK CROSSING FIRST ADDITION, CEDAR FALLS, IOWA, AND MORE PARTICULARLY DESCRIBED AS FOLLOWS:

BEGINNING AT THE NORTHWESTERLY CORNER OF SAID LOT 25;

THENCE SOUTH 52°27'01" EAST (ASSUMED BEARING), 104.59 FEET ALONG THE NORTHERLY LINE OF SAID LOT;

THENCE SOUTH 42°44'15" WEST, 131.79 FEET TO THE SOUTHERLY LINE OF SAID LOT 25:

THENCE NORTHWESTERLY 72.92 FEET ALONG A NON-TANGENT 305.00 FOOT RADIUS CURVE CONCAVE SOUTHWESTERLY, (SAID CURVE HAVING A LONG CHORD OF NORTH 54°06'43" WEST, 72.75 FEET) ALONG THE SOUTH LINE OF SAID LOT 25 TO THE SOUTHWESTERLY CORNER THEREOF;

THENCE NORTH 29°02'19" EAST, 134.84 FEET, ALONG THE WESTERLY LINE OF SAID LOT 25 TO THE POINT OF BEGINNING;

CONTAINING 0.267 ACRE, SUBJECT TO EASEMENTS, RESTRICTIONS, COVENANTS, ORDINANCES AND LIMITED ACCESS PROVISIONS OF RECORD AND NOT OF RECORD.

PARCEL C

PARCEL C IN LOT 25 AND 26 OF WEST FORK CROSSING FIRST ADDITION, CEDAR FALLS, IOWA, AND MORE PARTICULARLY DESCRIBED AS FOLLOWS:

COMMENCING AT THE NORTHWESTERLY CORNER OF SAID LOT 25:

THENCE SOUTH 52°27'01" EAST (ASSUMED BEARING), 104.59 FEET ALONG THE NORTHERLY LINE OF SAID LOT TO THE POINT OF BEGINNING;

THENCE CONTINUING SOUTH 52°27'01" EAST, 184.69 FEET ALONG THE NORTHERLY LINES OF SAID LOT 25 AND 26 TO THE NORTHEASTERLY CORNER OF SAID LOT 26;

THENCE SOUTH 64°48'53" WEST, 184.37 FEET ALONG THE EASTERLY LINE OF SAID LOT 26 TO THE SOUTHEASTERLY CORNER THEREOF;

THENCE NORTHWESTERLY 117.52 FEET ALONG A NON-TANGENT 305.00 FOOT RADIUS CURVE CONCAVE SOUTHWESTERLY, (SAID CURVE HAVING A LONG CHORD OF NORTH 36°13'26" WEST, 116.80 FEET) ALONG THE SOUTHERLY LINES OF SAID LOT 26 AND LOT 25;

THENCE NORTH 42°44'15" EAST, 131.79 FEET TO THE POINT OF BEGINNING;

CONTAINING 0.511 ACRE, SUBJECT TO EASEMENTS, RESTRICTIONS, COVENANTS, ORDINANCES AND LIMITED ACCESS PROVISIONS OF RECORD AND NOT OF RECORD.

LEGEND

 \odot

(R) OPC GPC - FO -G-- SD SAN —W-– UE - DT · - SSV WSV (\mathbb{S}) Μ

\$-

FOUND 1/2"Ø IRON PIPE W/GPC #19880 SET 1/2"Ø REBAR W/OPC #28139 SURVEY BOUNDARY EXISTING PROPERTY I

PHILLIP J.	I hereby certify that this land surveying document w and the related survey work was performed by me o direct personal supervision and that I am a duly licer Surveyor under the laws of the State of Iowa.	r u
Q: MOORE 28139	PRELIMINARY Phillip J. Moore, P.L.S. License Number: 28139 D	ate
Withhere	My license renewal date is December 31, 2024. Sheets covered by this seal: SHEETS 1 THROUGH	3

hereby certify that this land surveying document was prepared and the related survey work was performed by me or under my direct personal supervision and that I am a duly licensed Land Surveyor under the laws of the State of Iowa.

Date

	REVISIONS	
REV.	DESCRIPTION	DATE
#1	TECH REVIEW UPDATES FROM 4/2/24	4/16/24
#2	ADDED PARCEL SQUARE FEET TO PLAT	4/26/24

	EXISTING PROPERTY LINE
· <u> </u>	EASEMENT LINE
	SETBACK LINE
	PREVIOUSLY RECORDED AS
	ORANGE PLASTIC CAP
	GREEN PLASTIC CAP
	COMMUNICATION LINE
	GAS MAIN
	STORM SEWER PIPE
	SANITARY SEWER PIPE
	WATER PIPE
	UNDERGROUND UTILITY LINE
	DRAINAGE TILE
	SANITARY SEWER SERVICE LINE
	WATER SERVICE LINE
	SANITARY MANHOLE
	WATER VALVE
	FIRE HYDRANT
	STORM SEWER INTAKE
	RCP APRON END SECTION

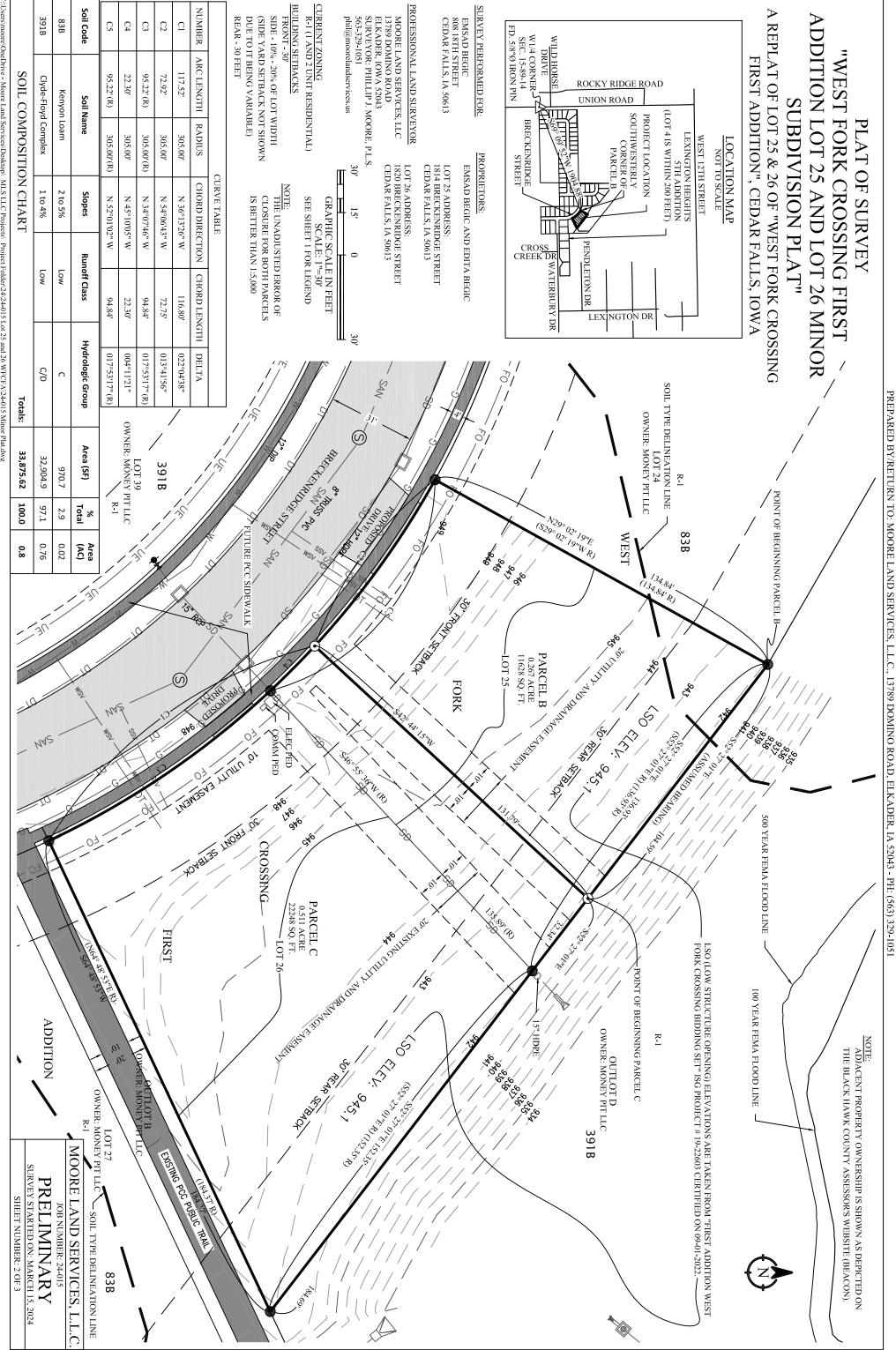
MOORE LAND SERVICES, L.L.C

JOB NUMBER: 24-015

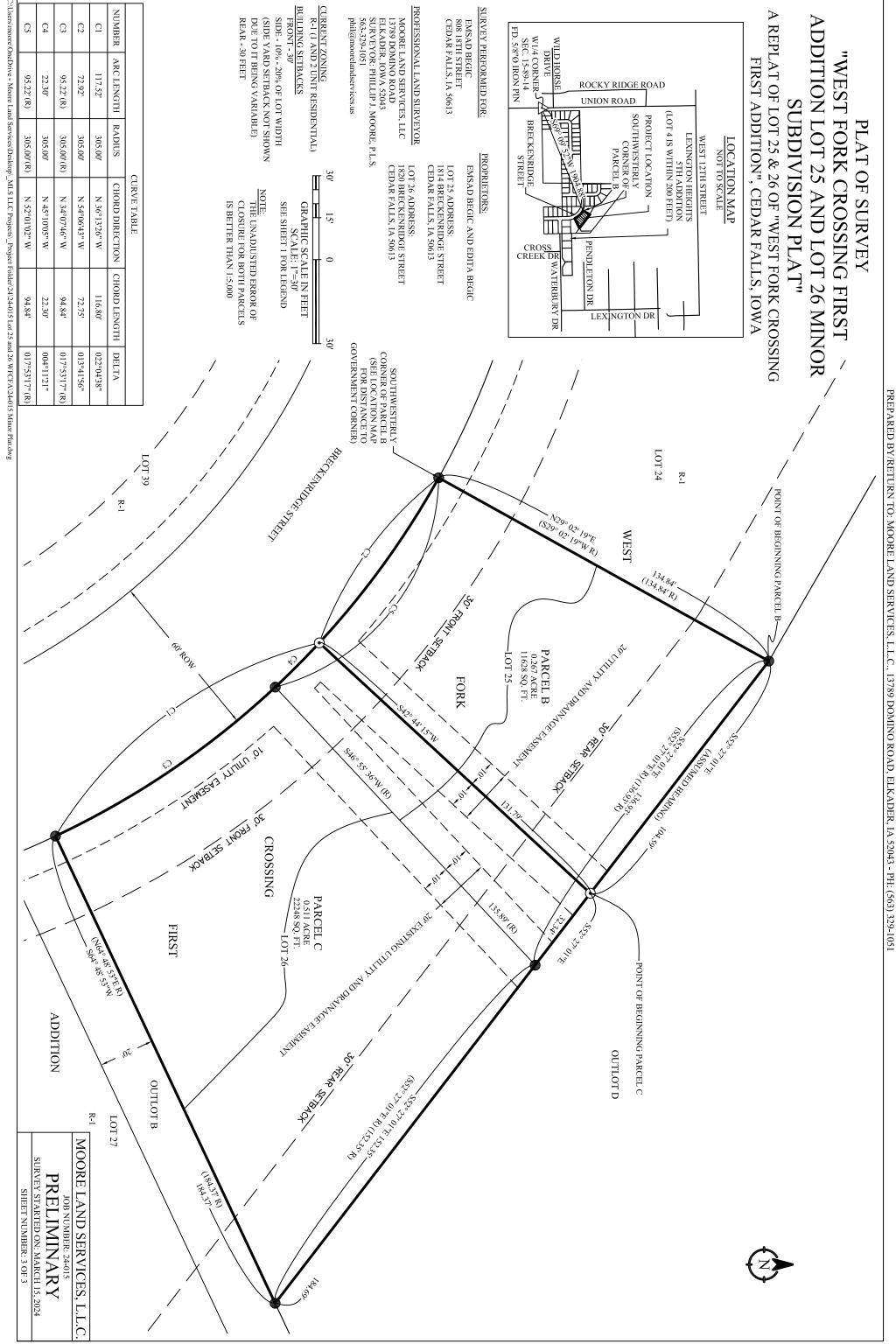
SURVEY STARTED ON: MARCH 15, 2024

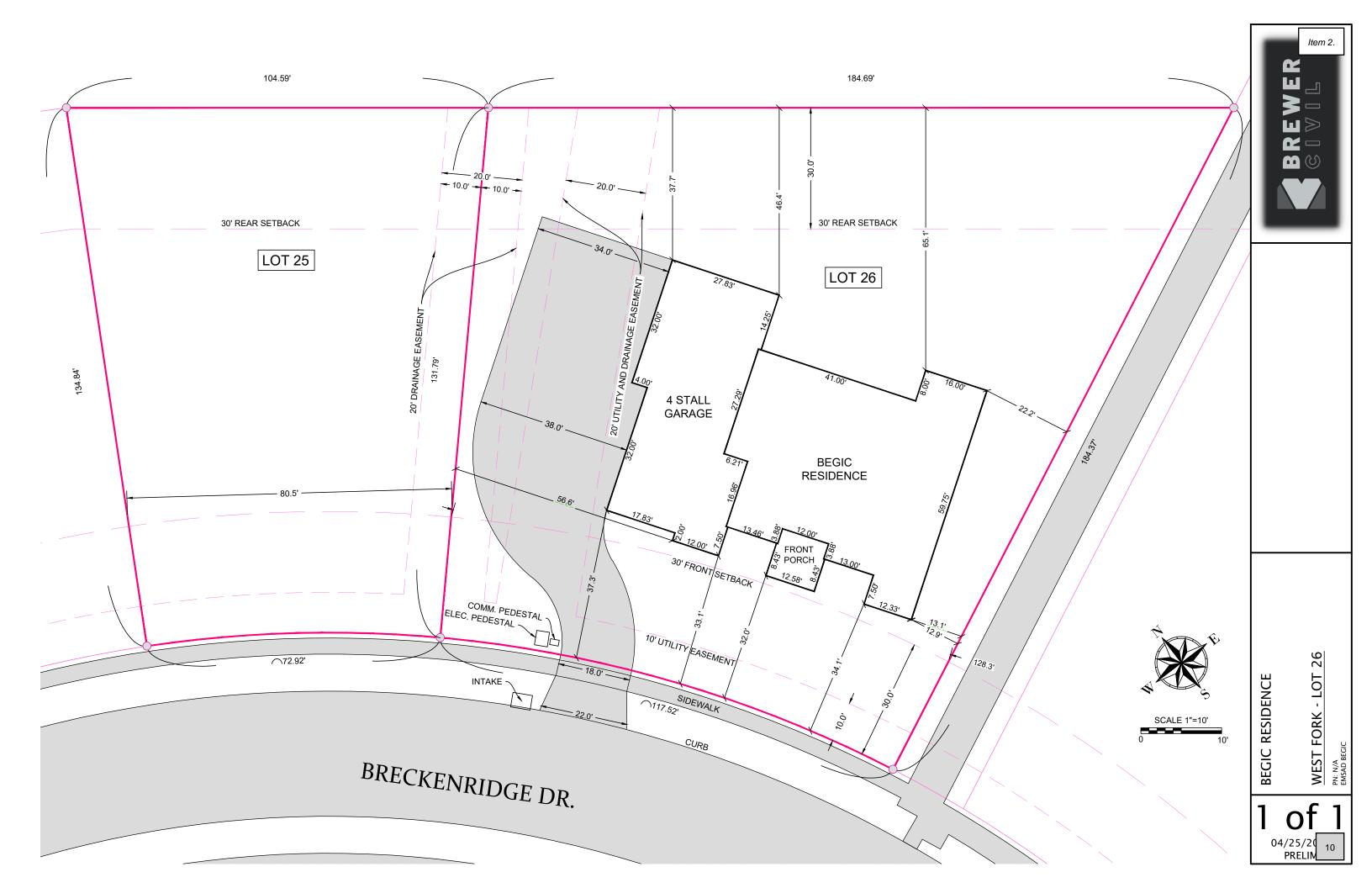
SHEET NUMBER: 1 OF 3

C:\Users\moore\OneDrive - Moore Land Services\Desktop_MLS LLC Projects_Project Folder\24\24-015 Lot 25 and 26 WFCFA\24-015 Minor Plat.dwg



\Users\moore\OneDrive - Moore Land Services\Desktop_MLS LLC Projects_Project Folder\24\24-015 Lot 25 and 26 WFCFA\24-015 Minor Plat.dwg





OWNER'S STATEMENT OF RESTRICTIONS FOR WEST FORK CROSSING FIRST ADDITION LOT 25 AND LOT 26 MINOR SUBDIVISION PLAT

KNOW ALL MEN BY THESE PRESENTS:

That Emsad Begic and Edita Begic, husband and wife, are the owners of the following legally described real estate:

Lots 25 & 26 in "West Fork Crossing First Addition", Cedar Falls, Black Hawk County, Iowa, and being desirous of selling and dividing said real estate into two separate lots upon approval of this West Fork Crossing First Addition Lot 25 and Lot 26 Minor Subdivision Plat, by the City of Cedar Falls, does hereby submit the following statement of proposed easements and restrictions:

EASEMENTS

The undersigned do hereby grant and convey to the City of Cedar Falls, Iowa, its successors and assigns, and to any private corporation, firm or person furnishing utilities for the transmission and/or distribution of water, sanitary sewer, gas, electricity, communication service or cable television, perpetual easements for the erection, laying building and maintenance of said services over, across, on and/or under the property as shown on the attached minor plat.

The utility and drainage easements shall be free of all obstructions and made accessible in order to allow ease of entry and permit repair and maintenance activities as needed within said easement. Flat paving, such as a driveway may be installed in said easement upon condition that said paving shall be replaced at the expense of the property owner if repair, maintenance, installation, or excavation in the easement is necessary, as determined by the City Engineer.

All recorded easements affecting the property prior to this platting shall be recognized as continuing in effect and service and shall not be considered rescinded by this platting.

Any and all drainage easements shall be required to follow the "Stormwater Management Plan" and no building structures, fence structures, landscaping structures, private gardens or any other possible obstruction can be built in and over said drainage easements. All lot owners within the subdivision and/or contractors working on said lots will be responsible to maintain said easements to be free and clear of any physical obstruction(s) so as to allow the conveyance of overland storm water runoff as intended per "Stormwater Management Plan" on record with the City of Cedar Falls Engineer's Office.

RESTRICTIONS

1. All lots in shall be governed by the zoning ordinances of the City of Cedar Falls, Black Hawk County, Iowa, and all buildings thereon shall meet the minimum restrictions of said zoning ordinances.

2. No further subdivisions of the property will be allowed unless the subdivision of the property is approved by the City of Cedar Falls, Iowa.

3. Setbacks for the property are more particularly shown on the Minor Plat.

SIGNED and DATED this _____ day of _____, 2024

Emsad Begic

Edita Begic

STATE OF IOWA, BLACK HAWK COUNTY: ss

This record was acknowledged before me on this _____day of April, 2024, by Emsad Begic and Edita Begic, husband and wife.

Notary Public in and for the State of Iowa



DEPARTMENT OF COMMUNITY DEVELOPMENT

City of Cedar Falls 220 Clay Street Cedar Falls, Iowa 50613 Phone: 319-273-8600 Fax: 319-273-8610 www.cedarfalls.com

MEMORANDUM

Planning & Community Services Division

- TO: Planning and Zoning Commission
- FROM: Thom Weintraut, AICP, Planner III Matthew Tolan, EI, Civil Engineer II
- **DATE:** May 8, 2024
- SUBJECT: HWY-1 District Site Plan for Boulder Tap House
 - REQUEST: HWY-1 District Site plan approval for construction of a new restaurant, Boulder Tap House, on Lot 3 of Pinnacle Prairie Commercial South, Phase V, and Lot 2 of Phase VI (Case # SP24-001)
 - PETITIONER: L&M Investments, LLC, Applicant; Oster Partners, LP, Owner; CGA Consultants, Inc., Engineer; Fusion Architects, INC, Architect LOCATION: South of Brandilynn Boulevard and east of Prairie Parkway.

PROPOSAL

The applicant proposes to construct 6,135 square foot restaurant, Boulder Tap House, south of Brandilynn Boulevard and east of Unity Point Clinic Express, which is located at the intersection of Prairie Parkway and Viking Road (see location map at right). The site is Lot 3 of **Pinnacle Prairie Commercial** South – Phase V and Lot 2 of **Pinnacle Prairie Commercial** South – Phase VI. The proposal includes sitework, landscaping, private access way, parking area, drive-thru area, signage, and a new restaurant building.



The proposed layout of the building sits on about 1.89 acres of land that fronts on Viking Road.

BACKGROUND

The two parcels are in the HWY-1, Highway Commercial Zoning District. The proposal is for a restaurant to be located on Lot 3 of Pinnacle Prairie Commercial South-Phase V, created in 2021, and the parking to be located on Lot 2 of Pinnacle Prairie Commercial South-Phase VI, which was recently recommended for approval by the Planning and Zoning Commission and will be considered for approval at the May 6, 2024, City Council meeting. If approved, the site plan for the restaurant can move forward for approval. The development will have access from the shared private drive established with Pinnacle Prairie Commercial South-Phase V and a continuation of that private drive to the east boundary of development site, including the portion of the drive which will be located on Lot 1, north of this site.



Pinnacle Prairie Commercial South-Phase VI, a replat of Lot 3 Final Plat

ANALYSIS

The proposed development is in the HWY-1 Highway Commercial Zoning District. The HWY-1 District is intended to promote and facilitate comprehensively planned commercial developments located adjacent to major transportation corridors and interchanges. The HWY-1 regulations are to encourage high standards of building architecture, and site planning that will foster commercial development to maximize

pedestrian convenience, comfort, and pleasure. The ordinance requires a detailed site plan review before approval to ensure that the development site satisfies the specific standards of this zoning district. Attention to details such as parking, open green space, landscaping, signage, building design, and other similar factors help to ensure orderly development in the entire area.

Following is a review of the zoning ordinance requirements for the proposed development:

- 1) <u>Use:</u> The proposed use, a restaurant, is permitted in the HWY-1 District. **This** use is allowed.
- 2) <u>Building Location and Access:</u> Even though there is not direct access to Viking Road, the proposed building will be oriented to Viking Road with one row of parking located between the required 20-foot perimeter landscape buffer and the building. The required 20-foot buffer from the private access drive to the north has also been met.

The primary entrance will face the east where most of the parking is proposed. There is a sidewalk and marked access route provided from the Viking Road Trail to the main entrance of the building. Staff and delivery access is provided on the west side of the building from the parking lot.

There will be two vehicular access points from the shared private drive: one on the west side of the building and one on the east side of the site which will be provided through the extension of the private drive to the lot line of Lot 3. There will be no direct access to Viking Road. The building and parking lot setbacks and the access to the property are satisfied.

- 3) <u>Parking:</u> The parking requirement for a standard eat in restaurant is one space for every 150 square feet of gross floor area plus one space for every two employees. The plan shows 125 parking spaces meeting the commercial space requirement with five marked as accessible. The total area of the building is 6,135 square feet, which would require 41 spaces leaving 84 additional spaces, which will satisfy the employee parking requirement and provide additional parking for patrons beyond the requirement. **The parking requirement has been met.**
- 4) <u>Open Space Requirements:</u> The HWY-1 District requires that open space/landscaping requirements be provided at the rate of 10% of the total development site area excluding the perimeter setback area. Following is a summary of the landscape plan that details how this provision is met.

Development Site Area	83,043 SF	
Required Open/Green Space	8,305 SF	10%
Provided Open/Green Space	13,780 SF	16.6%

Landscaping is shown throughout the site, both around the building as well as within the parking lot, and along the streets within required setbacks. **The open green space exceeds the minimum requirement and is well distributed.**

5) <u>Landscaping</u>: The HWY-1 District requires minimum landscaping at the rate of 0.02 points per square foot of the total development site area. This can be achieved through planting a combination of trees and shrubbery. A minimum of 0.75 points per linear foot of street frontage shall be planted with street trees. In addition, parking lot landscaping requirements must be met, including peripheral landscape screening and parking lot trees according to City Code Section 26-220(i).

The total required site landscaping points are 1,660 points for the site and 750 points for street trees. The site plan shows the total points for the street trees has been met and the total points for the site as 2060 points, exceeding the minimum required number of points by 400 points. Planting point details can be seen in the attached landscaping plan for review.

Peripheral landscaping requirements for parking lots include placement of continuous landscaped strip not less than 5 feet in width and at least three feet in height, and one tree for every 50 lineal feet of landscaping barrier to screen the parking areas from the public streets and abutting lots. The internal landscaping requirement includes placement of one overstory tree for every 21 parking stalls to shade the parking areas.

The applicant has provided 6 parking lot trees and 15 peripheral trees meeting the requirements. The applicant has provided boxwood shrubs to screen the parking lot from Viking Road, the private access street, and the neighboring properties. In addition, the applicant will be providing prairie grass scattered throughout the site. The landscaping is well distributed on the site and exceeds the minimum required number of points. Landscaping requirements have been met.

 <u>Building Design</u>: The HWY-1 District requires a design review of various elements to ensure a high quality of design and materials and compatibility with nearby buildings. These are noted below with a review on how each element is addressed.

Proportion: The relationship between the width and height of the front elevations of adjacent buildings shall be considered in the construction or alteration of a building; the relationship of width to height of windows and doors of adjacent buildings shall be considered in the construction or alteration of a building.

The Boulder Tap House shows a 30-foot tall "tower" standing proud of the building with a front gable marking the entrance to the building on the east elevation. The "tower" asymmetrically divides the east façade of the building. The north elevation has a center wall dividing the façade in two. Each of the two sections have a rhythm established by using windows in the dining area and

Bahama Shutter in the kitchen area of equal proportions. The south façade uses the same rhythm as the north wall; however, there is a covered and screened seating area on the western portion of the facade. The west elevation is the service entrance of the building. The exterior finish of the building uses the same finish materials and proportions as the other sides



with an extension of the screened area wrapping around the building; however, other than the door, this side lacks the rhythm that was established along the north side of the building with the use of the Bahama Shutters. Staff finds this is acceptable as this is not a street-facing façade and provides for the service functions of the building.

The scale and proportion of the proposed new building is similar to the Veridian Credit Union. Veridian has a building footprint, including drive-thru canopy, of 5,364 square feet and includes a tower denoting the main entrance to the building. The three elevations with no drivethru have large expanses of windows with the main entrance is also denoted by a tower on the



southwest corner and an employee entrance on the north facade. The Veridian building also has a tower marking the main entrance.

Directly to the west is the Unity Point Clinic Express which has a smaller footprint of 4,310 square feet. The height to the top of the parapet is 19.5 feet; however, as with the proposal for the Boulder Tap House and Veridian, the northwest corner where the entrance is located, is slightly taller at 21 feet. The main street façade, facing Prairie Parkway, has two banks of floor to ceiling



windows, the north (parking lot) façade has doors with a sidelight and transom

light above similar to the portion of the windows on the west façade; however, since this is a medical facility and privacy of concern, the windows in the examination areas are aligned with and have the same height as the transom window above the entrance. The south façade has two "examination" sized windows, and the east (rear) has an employee entrance and a single "examination" window.

Staff finds that the proposal is consistent with neighboring buildings and with the height allowances in the zoning district.

Roof shape, pitch, and direction: The similarity or compatibility of the shape, pitch, and direction of roofs in the immediate area shall be considered in the construction or alteration of a building.

The adjacent buildings utilize flat roofs with a parapet around the edge. The proposed new building will likewise utilize a flat roof, except for the gabled roof for the main entrance tower. The proposed building will feature additional height at the entrances to provide roof height changes. Staff finds that the proposed design is similar to the design of the neighboring buildings.

Pattern: Alternating solids and openings (wall to windows and doors) in the front facade and sides and rear of a building create a rhythm observable to viewers. This pattern of solids and openings shall be considered in the construction or alteration of a building.

The design of the building established both a horizontal and vertical rhythm to viewers. The placement of windows and pilasters create a strong vertical rhythm on the three public views, while also creating a horizontal layering on each façade. The windows are well-distributed across the primary street-facing facades.

Materials and texture: Materials and texture. The similarity or compatibility of existing materials and textures on the exterior walls and roofs of buildings in the immediate area shall be considered in the construction or alteration of a building. A building or alteration shall be considered compatible if the materials and texture used are appropriate in the context of other buildings in the immediate area.

The exterior finish of Boulder Tap House will be constructed using a mixture of materials and earthtone colors. The corners of the building, the entrance tower, base and pilasters, and the trash enclosure are constructed using ashen stone veneer. Between the pilasters above the window areas on all the north, east, and south sides of the building, a chestnut engineered wood siding is used, and a similar gray siding is used adjacent to the windows establishing a rhythm. This pattern continues around the to the west side of the building adhering to the horizontal pattern established on the other sides. The facia and roofing will be clad with matte black metals.

Unity Point Clinic Express uses a combination of three panel materials of contrasting colors to establish a horizontal pattern: a gray fiber cement block panel, redwood color fiber cement horizontal patterned panel, and a horizontal corrugated metal panel.

Veridian Credit Union uses a pattern similar to Boulder Tap House. The base uses random ashlar limestone veneer laid horizontally on all sides and alternate sections of brick, simulated wood horizontal fiber cement panels, and gray fiber cement panels with horizontal and vertical lines to add rhythm.

Color: The similarity or compatibility of existing colors of exterior walls and roofs of buildings in the area shall be considered in the construction or alteration of a building.

The Boulder Tap house uses an earthy color palette of gray and woodsy brown materials for the main facades. The fascia and roofing material will be matte black. The varied use of materials and color will enhance the architectural elements of the building.

The Boulder Tap House colors are compatible with both the Unity Point Clinic Express use of gray and redwood as well as Veridians use of gray stone and wood tone panels.

Architectural features: Architectural features, including but not limited to, cornices, entablatures, doors, windows, shutters, and fanlights, prevailing in the immediate area, shall be considered in the construction or alteration of a building. It is not intended that the details of existing buildings be duplicated precisely, but those features should be regarded as suggestive of the extent, nature, and scale of details that would be appropriate on new buildings or alterations.

The design of the building is a rustic timber frame style with a balance of horizontal and vertical elements, both with materials and colors. With the timber frame is in contract with the modern style of the clinic, the use of colors and materials should complement the neighboring buildings. The roof is primarily flat like the neighboring buildings, but like Veridian Credit Union the entrance location is marked by a tower.

In summary, the proposed restaurant demonstrates a high quality of design and materials and compatibility with nearby buildings. Staff finds the architectural standards of the HWY-1 Zone are met.

7) <u>Trash Dumpster Site:</u> The dumpster enclosure is located at the northwest corner behind the building away from Viking Road. Trash enclosure is about 6.6 feet in height and will use the same stone veneer as the main building, including stone masonry in the lower area and brick masonry on the upper areas of the enclosure separated by stone band. The dumpster enclosure will have metal gates for

openings. The placement of the dumpster and its design meet City standards.

- 8) <u>Lighting:</u> The HWY-1 District regulations do not have specific lighting design guidelines. The applicant has proposed sconces on each side of both the entrances and parking lot lighting at seven locations of the site. The lights will be LED luminaires with a single head and are downcast and fully shielded to prevent spillover light on to adjacent properties. A photometric plan has been submitted for review. **Lighting is acceptable.**
- 9) <u>Signage:</u> For the proposed new building, two wall signs are illustrated on the building; one on the east wall above the main entrance from the parking lot and the other on the south wall facing Viking Road. As per code, wall sign areas cannot exceed 20 percent of the surface area of the single wall to which it is affixed. No more than two wall surfaces of any single structure may be utilized for sign displays. Both wall sign areas meet the code requirement (see elevations included in packet). The applicant will need to obtain a sign permit for each sign prior to installation.

There is no freestanding sign proposed. **Proposed Signage is acceptable.**

10) <u>Sidewalks:</u> There is a 5-foot-wide PCC sidewalk proposed in the site plan which will connect to the Viking Road Trail to provide pedestrian access to the building.

<u>Storm Water Management:</u> All storm water will be collected by a private storm sewer which ties into the public storm sewer along Viking Road and flows to the regional detention pond approximately 300 feet east of the project site. No on-site detention will be required since this development falls within the area the regional detention facility was originally designed to accommodate.

TECHNICAL COMMENTS

Cedar Falls Utilities (CFU) has reviewed the Hwy 1 Site Plan for the proposed Boulder Tap House restaurant. Water, electric, gas, and communications utility services are available in accordance with the service policies of CFU. Water is available from the north side of Viking Road. Natural gas is available from the south side of Brandilynn Blvd or the south side of Viking Road. Cedar Falls Utilities will install and own the gas main and services. Developer must coordinate gas meter location and building gas load with CFU Gas & Water Operations.

Major technical comments from the City's Technical Review Committee have been addressed by the applicant.

A courtesy notice to surrounding property owners was mailed on April 29, 2024.

<u>STAFF RECOMMENDATION</u> The Community Development Department has reviewed the proposed site plan for Boulder Tap House and recommends approval, provided the final plat for Pinnacle Prairie Commercial South, Phase VI has been approved by City Council and subject to the following conditions:

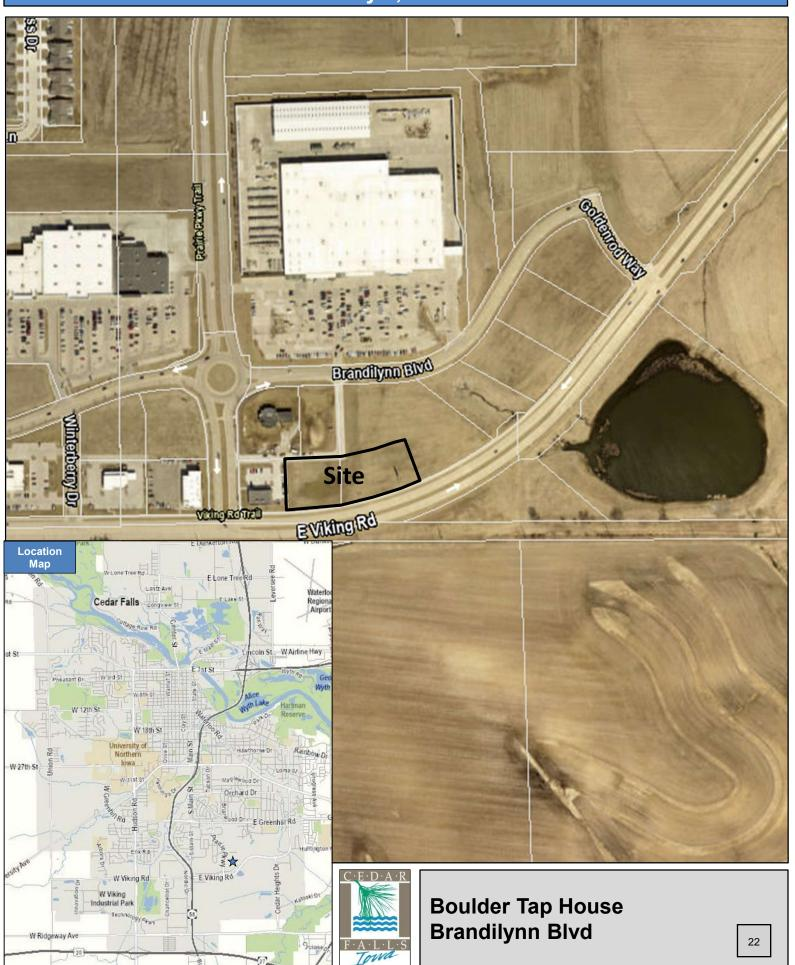
- 1. Any comments or direction specified by the Planning and Zoning Commission.
- 2. Conformance with all city staff recommendations and technical requirements.

PLANNING & ZONING COMMISSION

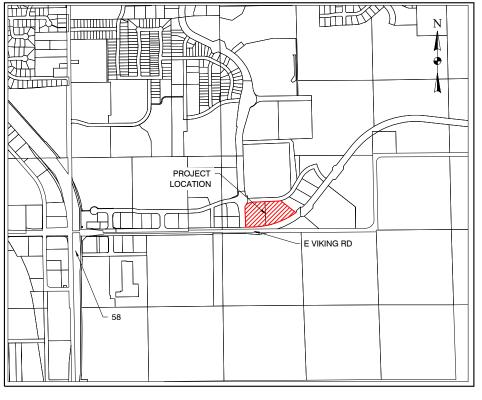
Introduction & Discussion 5/8/2024

Cedar Falls Planning and Zoning Commission May 8, 2024

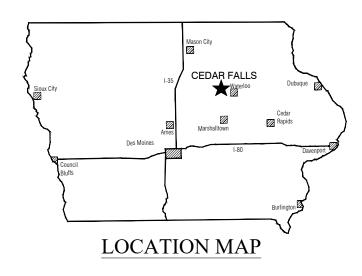
Item 3.



THE BOULDER TAP HOUSE CEDAR FALLS, IOWA 2023



VICINITY MAP



GRADING, PAVING & UTILITIES CONSTRUCTION

WORK AND MATERIALS SHALL BE IN ACCORDANCE WITH THE IOWA STATEWIDE URBAN STANDARD SPECIFICATIONS FOR PUBLIC IMPROVEMENTS, CURRENT EDITION (SUDAS) AND THE CITY OF CEDAR FALLS STANDARD SPECIFICATIONS AND SUPPLEMENTAL SPECS



Clapsaddle-Garber Associates, Inc 5106 Nordic Dr. Cedar Falls, Iowa 50613 Phone 319-266-0258 www.cgaconsultants.com

INDEX OF SHEETS

SHEET NO.

DESCRIPTION

C.001	TITLE SHEET
C.002	SYMBOLS, LEGEND AND GENERAL INFORMATION
C.100	EXISTING CONDITIONS & DEMOLITION
C.200	LAYOUT & UTILITY PLAN
C.300	GRADING PLAN
C.310	STORM WATER POLLUTION PREVENTION PLAN
C.400	LANDSCAPE PLAN
C.500-C.501	TYPICAL DETAILS

PLAN SET DATE: 3/21/24 I hereby certify that this engineering document was prepared by me or under my direct personal supervision and that I am a duly licensed Professional Engineer under the laws of the State of Iowa. High the state of Iowa. High the state of Iowa. Pages or sheets covered by this seal:		
CGA PROJECT NO. 23-DS-0214 SHEET C.00	1	23

LEGEND

LEGEND								
EXISTING	PROPOSED		EXISTING	PROPOSED		EXISTING	PROPOSED	
	*	EVERGREEN TREE	W (*)	w	WATERLINE			- SECTION/R.O.W. LINE
**	*	DECIDUOUS TREE	\bowtie		WATER VALVE			BOUNDARY LINE
(F)	(F)	FRUIT TREE	A		FIRE HYDRANT			- PROPERTY LINE
(58)	(93)	SHRUBS (BUSHES)	0	0	WATER METER			- EASEMENT LINE
\sim		TREE LINE	Þ		CURB STOP			- SETBACK LINE
A		STUMP	φ	•	YARD HYDRANT		■	R.O.W. RAIL OR LOT CORNER
		SWAMP	FDC	FDC	FIRE DEPT. CONNECTION			CONCRETE MONUMENT
†		CEMETERY	PIV		POST INDICATOR VALVE	▲	Δ	GOVERNMENT CORNER MONUMENT
G		GRAVE	•	-	SANITARY SEWER LINE	•	0	PARCEL OR LOT CORNER MONUMENT
		CAVE			STORM SEWER LINE		o	TEMP. CONSTRUCTION EASEMENT CORNER
) E		SINK HOLE		DT		٠		SURVEY CONTROL POINT
© ®		WELL				ABBREVIATIONS		
Ŵ		WINDMILL		SD		PCC	PORTLAND C	EMENT CONCRETE
C		CISTERN	())	0	MANHOLE	ACC	ASPHALT CE	
		SEPTIC TANK	©	O	CLEANOUT	STM INT	STORM SEWE	
(ST)					INTAKE	INT-MH STCO		ER INTAKE WITH MANHOLE ER CLEANOUT
		LP GAS TANK	\circledast	\circledast	BEEHIVE INTAKE	FES		ER FLARED END SECTION
UET		UNDERGROUND STORAGE TANK	®	®	ROOF DRAIN	STP STFM	STORM SEW	ER PIPE ER FORCE MAIN
P		SATELLITE DISH	©	0	ROOF DRAIN (SURFACE)	SMH		WER MANHOLE
SIGN		SIGN (TYPE AS NOTED)	0	0	ROOF DRAIN (UNDERGROUND)	SACO SAP	SANITARY SE SANITARY SE	
þ		FLAGPOLE	G (*)	G	GAS LINE	SAFM		WER FORCE MAIN
6		SOIL BORING	\bowtie	M	GAS VALVE	FH YH		IT ASSEMBLY NT ASSEMBLY
۲		MONITORING WELL	©	G	GAS METER	WV	WATER VALV	
0	٥	PARKING METER	OH E	OH E	OVERHEAD ELECTRICAL LINE	CS PIV	CURB STOP POST INDICA	TOB VALVE
+		MAILBOX	E (*)	E	BURIED ELECTRICAL LINE	FDC	FIRE DEPT. C	
Ø	ø	POST	Ø	ø	POWER POLE	RCP CMP		OCONCRETE PIPE
8	8	BOLLARD	©	٩	ELECTRICAL METER	HDPE		Y POLYETHYLENE PIPE
SPH		SPRINKLER HEAD	=⊠=	=⊠=	ELECTRICAL HIGHLINE TOWER	PVC DI	POLYVINYL C	HLORIDE PIPE N PIPE
SPV		SPRINKLER HEAD VALVE	*	*	TRAFFIC SIGNAL	CP	SURVEY CON	ITROL POINT
0-0-0-0		GUARDRAIL (BEAM OR CABLE)	*	-Ķ-	STREET LIGHT	BM SB	SURVEY BEN SOIL BORING	
—X———X—	-00-	FENCE	\$	÷	LUMINAIRE	MW	MONITORING	
-0	- o	TILE OUTLET			ELECTRICAL BOX/TRANSFORMER	PM SH	PARKING ME SPRINKLER H	
>	>	DRAINAGE WAY	F0(*)	F0	FIBER OPTICS LINE	GV	GAS VALVE	
		EDGE OF WATER	FO	FO	FIBER OPTICS BOX	GM PP	GAS METER POWER POLE	1
	<u></u>	SILT FENCE	Ē	Ð	FIBER PEDESTAL	EM		
,105		CONTOUR LINE	T(*)	T	TELEPHONE LINE	TS LP	TRAFFIC SIGI	NAL STREET LIGHT
*00.00	*00,00	SPOT ELEVATION	.(,) Ф		TELEPHONE POLE	EB		BOX/TRANSFORMER S BOX/PEDESTAL
*	*~	BUILDING				FB TB		BOX/PEDESTAL
			\square	0 E	TELEPHONE PEDESTAL	TP		
						CB AC	CABLE/TELE	
				\odot	CABLE TELEVISION LINE	CBU	CLUSTER MA	ILBOX UNIT
			TV(*)	TV	TELEVISION PEDESTAL			
	OW		TV	TV	TELEVISION BOX			
0	NE (CALL	AC	AC	AIR CONDITIONER			
1-800	-292-89	89						
	vaonecall.c							

LEGAL DESCRIPTION

LOT 3, PINNACLE PRAIRIE COMMERCIAL SOUTH - PHASE V, CEDAR FALLS, BLACK HAWK COUNTY, IOWA, CONTAINING 0.79 ACRES MORE OR LESS, SUBJECT TO EASEMENTS AND RESTRICTIONS

AND

LOT 2, PINNACLE PRAIRIE COMMERCIAL SOUTH - PHASE VI, CEDAR FALLS, BLACK HAWK COUNTY, IOWA, CONTAINING 1.11 ACRES MORE OR LESS, SUBJECT TO EASEMENTS AND RESTRICTIONS.

CONTROL POINTS:

NUMBER	NORTHING	EASTING	ELEV.	DESCRIPTION
502	8840134.478	15450701.200	936.910	MAG NAIL
405	8839814.032	15450244.60	947.083	CUT X IN DRIVE
413	8839817.415	15450411.25	943.04	MAG NAIL IN CUT X
4002	8839630.466	15450414.96	942.62	1/2IN RBR RPC 13842

PROPOSED USE RESTAURANT

ZONING:

APPLICANT:

BRANDILYNN BLVD, CEDAR FALLS IOWA

OWNER OF RECORD:

LMM INVESTMENTS, LLC 137 SOUTH SECOND AVENUE WAITE PARK, MN 56387

SURVEY PREPARED BY:

CLAPSADDLE-GARBER ASSOCIATES, INC 5106 NORDIC DRIVE CEDAR FALLS, IOWA 50613 PH 319-266-0258 WWW.CGACONSULTANTS.COM

HWY-1, HIGHWAY COMMERCIAL DISTRICT

SITE PLAN PREPARED BY: PROJECT MANAGER: ADAM DATERS CLAPSADDLE-GARBER ASSOCIATES, INC 16 EAST MAIN STREET MARSHALLTOWN, IOWA 50158 PH 641-752-6701 WWW.CGACONSULTANTS.COM

ARCHITECT FUSION ARCHITECTS, INC. 1950 BOYSON BOAD HIAWATHA, IOWA 52233

DATE OF PREPARATION: JULY 19, 2023

FIELD WORK COMPLETED: MAY 26, 2023

PROPERTY ADDRESS:

OSTER PARTNERS LP 3957 75TH STREET AURORA, ILLINOIS 60504

NOTES:

2.

- ALL BEARINGS ARE THE RESULT OF G.P.S. OBSERVATIONS. 1.
- ALL UNDERGROUND UTILITIES ON THIS SITE HAVE BEEN LOCATED AT ASCE LEVEL C OR D SURVEY QUALITY.
- UTILITY LINETYPES WITH A QUALITY LEVEL INDICATOR (*) HAVE BEEN LOCATED PER THE FOLLOWING ASCE STANDARD GUIDELINE FOR THE COLLECTION & DEPICTION OF EXISTING SUBSURFACE UTILITY DATA" : З.
 - (A) PRECISE HORIZONTAL & VERTICAL LOCATION OF UTILITIES OBTAINED BY THE ACTUAL EXPOSURE (OR VERIFICATION OF PREVIOUSLY EXPOSED & SURVEYED UTILITIES) & SUBSEQUENT MEASUREMENT OF SUBSURFACE UTILITIES, USUALLY AT A SPECIFIC POINT. MINIMALLY INTRUSIVE EXCAVATION EQUIPMENT IS TYPICALLY USED TO MINIMIZE THE POTENTIAL FOR UTILITY DAMAGE. A PRECISE HORIZONTAL & VERTICAL LOCATION, AS WELL AS OTHER UTILITY ATTRIBUTES, IS SHOWN ON PLAN DOCUMENTS. ACCURACY IS TYPICALLY SET TO 15- MM VERTICAL & TO APPLICABLE HORIZONTAL SURVEY & MAPPING ACCURACY AS DEFINED OR EXPECTED BY THE PROJECT OWNER.
- (B) -INFORMATION OBTAINED THROUGH THE APPLICATION OF APPROPRIATE SURFACE GEOPHYSICAL METHODS TO DETERMINE THE EXISTENCE & APPROXIMATE HORIZONTAL POSITION OF SUBSURFACE UTILITIES, QUALITY LEVEL B DATA SHOULD BE REPRODUCIBLE BY SURFACE GEOPHYSICS AT ANY POINT OF THEIR DEPICTION. THIS INFORMATION IS SURVEYED TO APPLICABLE TOLERANCES DEFINED BY THE PROJECT & REDUCED ONTO PLAN DOCUMENTS.

(C) -INFORMATION OBTAINED BY SURVEYING & PLOTTING VISIBLE ABOVE-GROUND UTILITY FEATURES & BY USING PROFESSIONAL JUDGEMENT IN CORRELATING THIS INFORMATION TO QUALITY LEVEL D INFORMATION.

(D) - INFORMATION DERIVED FROM EXISTING RECORDS OR ORAL RECOLLECTIONS.

NO.	REVISION	BY	DATE	N0.	REVISION	BY	DATE	$CC \wedge$	Clapsaddle-Garber Associates, Inc	DESIGNED: DATE:	DOLUDED TAD HOUSE
								UGA	5106 Nordic Drive	DRAWN: DATE:	BOULDER TAP HOUSE
									Ph 319-266-0258	CHECKED: DATE:	CEDAR FALLS, IOWA
									www.cgaconsultants.com	APPBOVED: DATE:	CEDAR FALLS, IOWA

UTILITY COMPANIES

THE FOLLOWING UTILITIES ARE PRESENT ON THIS PROJECT

MEDIACOM BRIAN KADNER

845-544-9656

CENTURYLINK SADIE HULL

918-547-0147

CEDAR FALLS UTILITIES JERALD LUKENSMEYER 319-268-5330

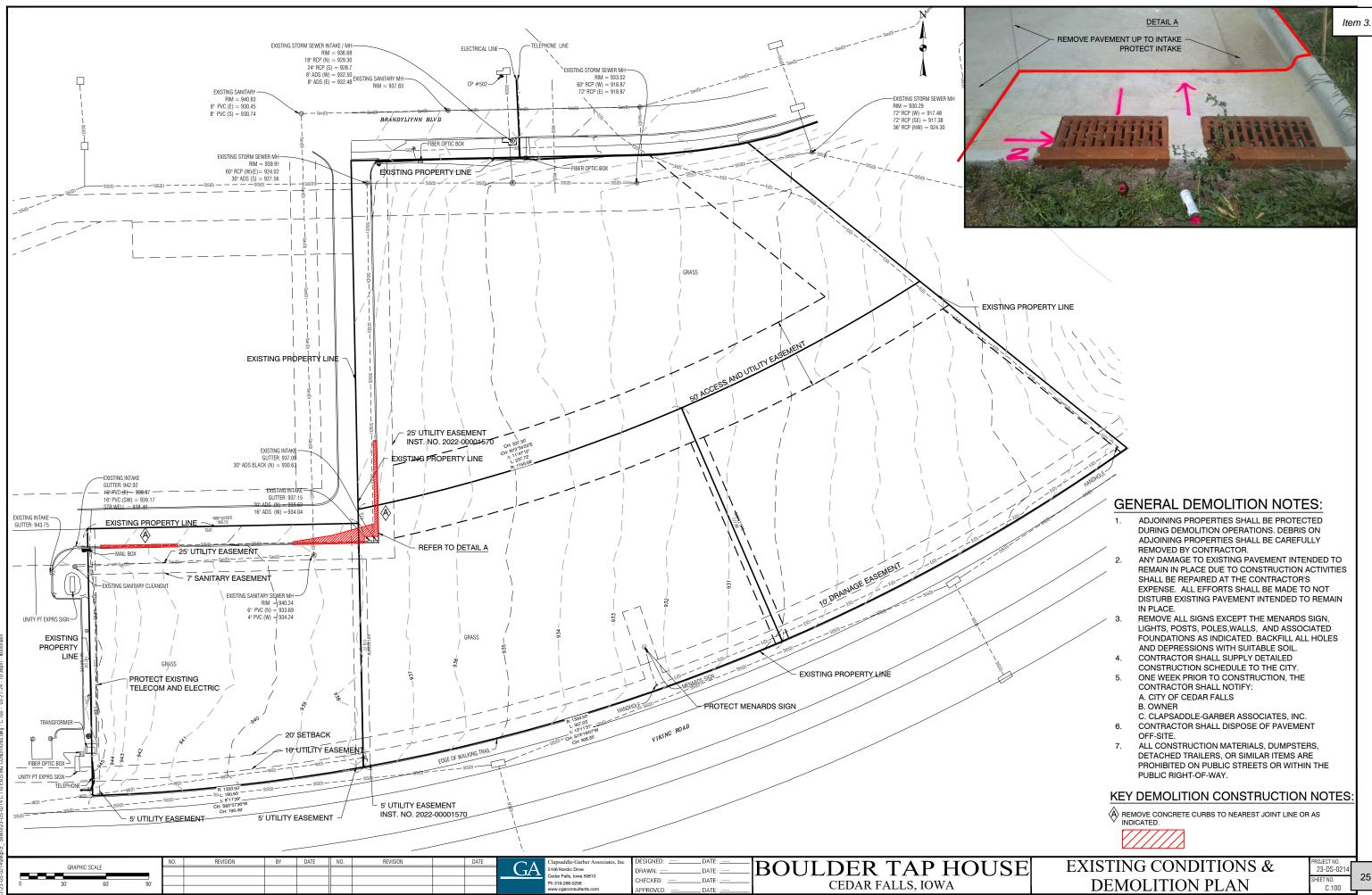
CITY OF CEDAR FALLS TYLER GRIFFEN

319-273-8600

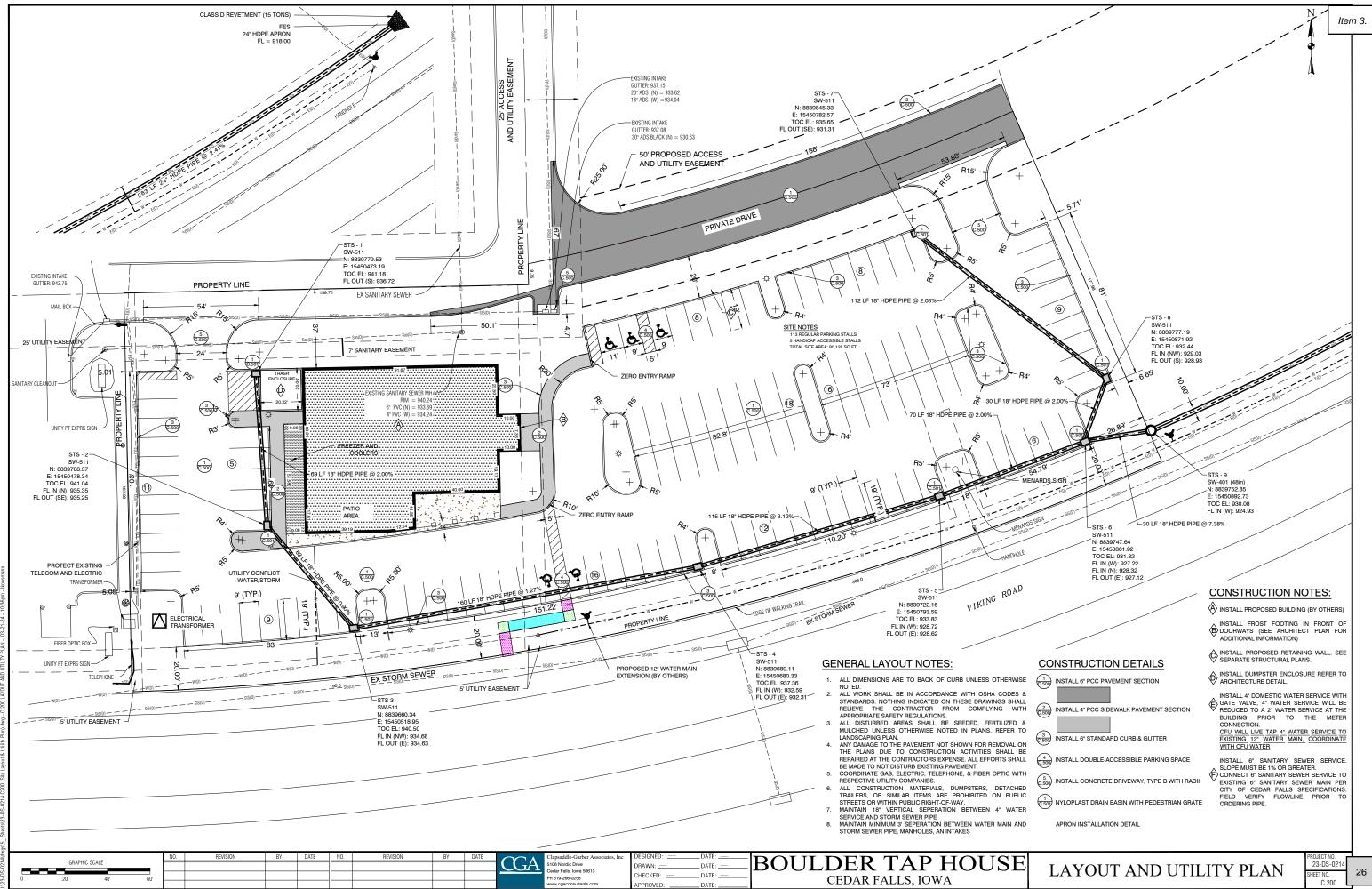
NOTE: TYPICAL DEPTH OF COVER ON WATERMAIN PIPE IN CEDAR FALLS IS 5.5 FT.

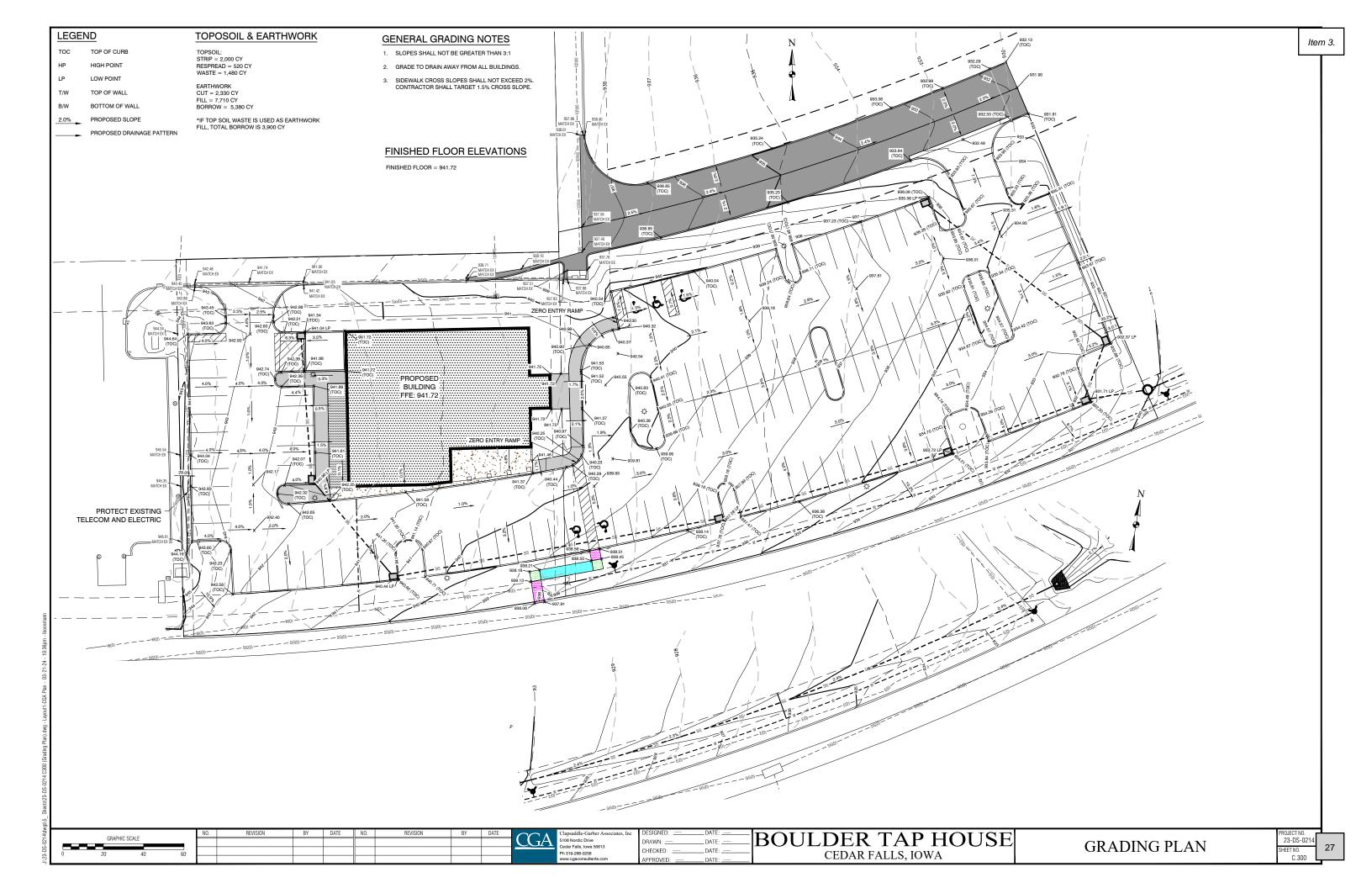
UNDERGROUND STRUCTURES, FACILITIES, AND UTILITIES HAVE BEEN PLATTED FROM AVAILABLE SURVEYS, RECORDS AND DEEDS. THEREFORE THEIR LOCATIONS MUST BE CONSIDERED APPROXIMATE ONLY. THERE MAY BE OTHERS, THE EXISTENCE OF WHICH IS PRESENTLY NOT KNOWN.

SYMBOLS, LEGEND, AND GENERAL INFORMATION



PROJECT NO. 23-DS-0214
C.100





BLACK HAWK COUNTY, CITY OF CEDAR FALLS POLLUTION PREVENTION PLAN

ALL CONTRACTORS/SUBCONTRACTORS SHALL CONDUCT THEIR OPERATIONS IN A MANNER THAT MINIMIZES EROSION AND PREVENTS SEDIMENTS FROM LEAVING THE PROJECT SITE. THE PRIME CONTRACTOR SHALL BE RESPONSIBLE FOR COMPLIANCE AND IMPLEMENTATION OF THE POLLUTION PREVENTION PLAN (PPP) FOR THEIR ENTIRE CONTRACT. THIS RESPONSIBILITY SHALL BE FURTHER SHARED WITH SUBCONTRACTORS WHOSE WORK IS A SOURCE OF POTENTIAL POLLUTION AS DEFINED IN THIS PPP.

. SITE DESCRIPTION

THIS POLLUTION PREVENTION PLAN (PPP) IS FOR PINNACLE PRAIRIE IN CEDAR FALLS, IOWA INCLUDING XXXXX. THIS PPP COVERS APPROXIMATELY 1.86 ACRES WITH AN ESTIMATED 1.85 ACRES BEING DISTURBED. THE PORTION OF THE PPP COVERED BY THIS CONTRACT HAS 1.86 ACRES BEING DISTURBED.

THE PPP IS LOCATED IN AN AREA OF AREDALE LOAM-CLYDE-FLOYD COMPLEX-KENYON LOAM SOIL ASSOCIATION. THE ESTIMATED AVERAGE CURVE NUMBER FOR THIS PPP AFTER COMPLETION WILL BE XXXXXX.

REFER TO THIS SHEET, AND THE GRADING SHEETS FOR LOCATIONS OF TYPICAL SLOPES, DITCH GRADES, AND MAJOR STRUCTURAL AND NONSTRUCTURAL CONTROLS. A COPY OF THIS PLAN WILL BE ON FILE AT THE PROJECT ENGINEER'S OFFICE. RUNOFF FROM THIS WORK WILL FLOW INTO XXXXXXX.

2. POTENTIAL SOURCES OF POLLUTION

SITE SOURCES OF POLLUTION GENERATED AS A RESULT OF THIS WORK RELATE TO SILTS AND SEDIMENT WHICH MAY BE TRANSPORTED AS A RESULT OF A STORM EVENT. HOWEVER, THIS PPP PROVIDES CONVEYANCE FOR OTHER NON-PROJECT RUNOFF THAT IS BEYOND THE CONTROL OF THIS PPP. POTENTIALLY THIS RUNOFF CAN CONTAIN VARIOUS POLLUTANTS RELATED TO SITE-SPECIFIC LAND USES. EXAMPLES ARE:

RURAL AGRICULTURAL ACTIVITIES - RUNOFF FROM AGRICULTURAL LAND USE CAN POTENTIALLY CONTAIN CHEMICALS INCLUDING HERBICIDES, PESTICIDES, FUNGICIDES, AND FERTILIZERS.

COMMERCIAL AND INDUSTRIAL ACTIVITIES - RUNOFF FROM COMMERCIAL, INDUSTRIAL, AND COMMERCE LAND USE MAY CONTAIN CONSTITUENTS ASSOCIATED WITH THE SPECIFIC OPERATION. SUCH OPERATIONS ARE SUBJECT TO POTENTIAL LEAKS AND SPILLS WHICH COULD BE COMMINGLED WITH RUNOFF FROM THE FACILITY. POLLUTANTS ASSOCIATED WITH COMMERCIAL AND INDUSTRIAL ACTIVITIES ARE NOT READILY AVAILABLE SINCE THEY ARE TYPICALLY PROPRIETARY

3. CONTROLS

PRIOR TO BEGINNING GRADING. EXCAVATION. OR CLEARING AND GRUBBING OPERATIONS. SILT FENCE SHALL BE PLACED ALONG THE PERIMETER OF THE AREAS TO BE DISTURBED AT LOCATIONS WHERE RUNOFF CAN MOVE OFFSITE. VEGETATION IN AREAS NOT NEEDED FOR CONSTRUCTION SHALL BE PRESERVED. AS AREAS REACH THEIR FINAL GRADE, ADDITIONAL SILT FENCE, SILT BASINS, COMPOST FILLED SOCKS, INTERCEPTING DITCHES, SOD FLUMES, LETDOWNS, BRIDGE EDGE DRAINS, AND EARTH DIKES SHALL BE INSTALLED AS SPECIFIED IN THE PLANS AND/OR AS REQUIRED BY THE PROJECT ENGINEER. THIS WILL INCLUDE USING SILT FENCE OR EQUIVALENT AS DITCH CHECKS AND TO PROTECT INTAKES. TEMPORARY STABILIZING MULCH SHALL BE COMPLETED AS THE DISTURBED AREAS ARE CONSTRUCTED. IF CONSTRUCTION ACTIVITY IS NOT PLANNED TO OCCUR IN A DISTURBED AREA FOR AS LEAST 14 DAYS, THE AREA SHALL BE STABILIZED BY TEMPORARY MULCHING IMMEDIATELY. OTHER STABILIZING METHODS SHALL BE USED OUTSIDE THE SEEDING PERIOD.

THIS WORK SHALL BE DONE IN ACCORDANCE WITH THE SPECIFICATIONS.

AS THE WORK PROGRESSES, ADDITIONAL EROSION CONTROL ITEMS SUCH AS STRAW BALE BARRIER, SEDIMENT TRAPS, AND OTHER APPROPRIATE MEASURES SHALL BE INSTALLED BY THE PRIME OR SUBCONTRACTOR AS DETERMINED BY THE ENGINEER AFTER FIELD INVESTIGATION. THE CONSTRUCTION WILL BE COMPLETED WITH THE ESTABLISHMENT OF PERMANENT PERENNIAL VEGETATION OF ALL DISTURBED AREAS.

4. OTHER CONTROLS

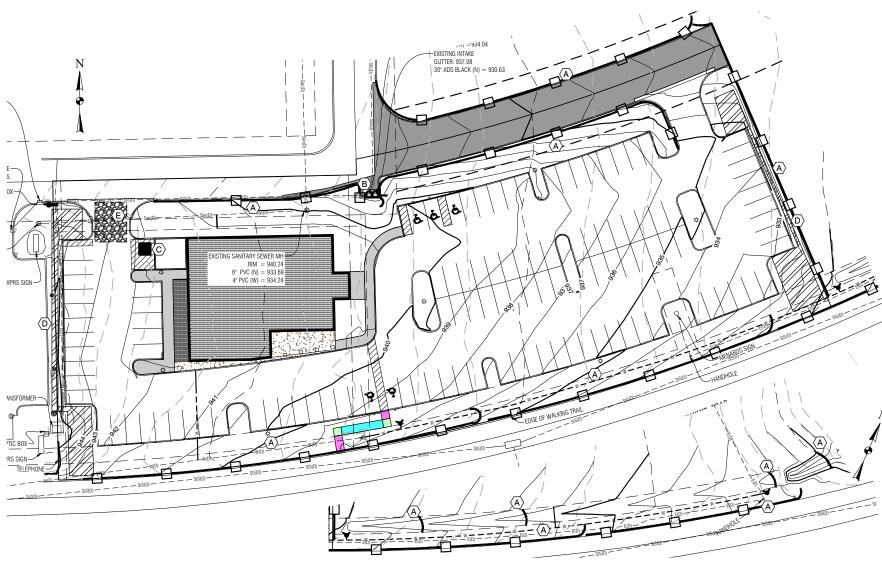
CONTRACTOR DISPOSAL OF UNUSED CONSTRUCTION MATERIALS AND CONSTRUCTION MATERIAL WASTES SHALL COMPLY WITH APPLICABLE STATE AND LOCAL WASTE DISPOSAL, SANITARY SEWER, OR SEPTIC SYSTEM REGULATIONS. IN THE EVENT OF A CONFLICT WITH OTHER GOVERNMENTAL LAWS, RULES AND REGULATIONS, THE MORE RESTRICTIVE LAWS, RULES OR REGULATIONS SHALL APPLY.

5. APPROVED STATE OR LOCAL PLANS

DURING THE COURSE OF THIS CONSTRUCTION, IT IS POSSIBLE THAT SITUATIONS WILL ARISE WHERE UNKNOWN MATERIALS WILL BE ENCOUNTERED. WHEN SUCH SITUATIONS ARE ENCOUNTERED, THEY WILL BE HANDLED ACCORDING TO ALL FEDERAL, STATE AND LOCAL REGULATIONS IN EFFECT AT THE TIME.

6. MAINTENANCE

THE CONTRACTOR IS REQUIRED TO MAINTAIN ALL TEMPORARY EROSION CONTROL MEASURES IN PROPER WORKING ORDER, INCLUDING CLEANING, REPAIRING, OR REPLACING THEM THROUGHOUT THE CONTRACT PERIOD. CLEANING OF SILT CONTROL DEVICES SHALL BEGIN WHEN THE FEATURES HAVE LOST 50% OF THEIR CAPACITY.



7. INSPECTION
INSPECTIONS SH
APPLICABLE) EVE
CORRECTIVE ACT
RECORDED IN TH
FINDINGS OF THE

B. NON-STORM DISCHARGES THIS INCLUDES SUBSURFACE DRAINS (I.E. LONGITUDINAL AND STANDARD SUBDRAINS), SLOPE DRAINS AND BRIDGE END DRAINS. THE VELOCITY OF THE DISCHARGE FROM THESE FEATURES MAY BE CONTROLLED BY THE USE OF PATIO BLOCKS, CLASS A STONE OR EROSION STONE.

9. GENERAL NOTES

- COMPENSATION.

F. THE COST FOR THIS WORK SHALL BE INCLUDED IN THE CONTRACTOR'S BASE BID.

10. CONSTRUCTION NOTES:

- THE PROJECT.

4 M 4		NO.	REVISION	BY	DATE	N0.	REVISION	BY	DATE		Clapsaddle-Garber Associates, Inc	DESIGNED: DATE:	DOULDED TAD LIQUE
- 17	GRAPHIC SCALE									UGA	5106 Nordic Dr. Cedar Falls, Iowa 50613	DRAWN: DATE:	BOULDER TAP HOUSE
2	0 30' 60' 90'										Ph 319-266-2058	CHECKED: DATE:	CEDAR FALLS, IOWA
9											www.cgaconsultants.com	APPROVED: DATE:	CEDAR FALLS, IOWA

HALL BE MADE JOINTLY BY THE CONTRACTOR AND THE CONTRACTING AUTHORITY (IF ERY SEVEN CALENDAR DAYS. THE CONTRACTOR SHALL IMMEDIATELY BEGIN TION ON ALL DEFICIENCIES FOUND. THE FINDINGS OF THIS INSPECTION SHALL BE HE SWPPP BOOKLET OR PROJECT DIARY. THIS PPP MAY BE REVISED BASED ON THE IE INSPECTION. THE CONTRACTOR SHALL IMPLEMENT ALL REVISIONS. ALL CORRECTIVE ACTIONS SHALL BE COMPLETED WITHIN 3 CALENDAR DAYS OF THE INSPECTION.

A. THE ABOVE PLAN IS NOT THE COMPLETE STORM WATER PREVENTION PLAN (SWPPP), BUT RATHER A PART OF THE SWPPP THAT IS TO BE UPDATED REGULARLY BY THE CONTRACTOR. IT IS PRIME CONTRACTORS RESPONSIBILITY TO DEVELOP AND UPDATE THE SWPPP PLAN AS NEED AS WELL AS CONDUCT ANY NECESSARY INSPECTIONS IN ACCORDANCE WITH IOWA DNR, EPA, AND JURISDICTION GUIDELINES. THE CONTRACTOR SHALL BE RESPONSIBLE FOR IDENTIFYING ANY DEFICIENCIES, CORRECTING THOSE DEFICIENCIES IMMEDIATELY AND DOCUMENTING SUCH WITH THE SWPPP. ALL EROSION CONTROL ITEMS EXCEPT THE TURF REINFORCEMENT MAT SHALL BE REMOVED AT THE END OF THE PROJECT.

B. ALL STOCK PILES NOT INTENDED TO BE REDISTRIBUTED IN 14 DAYS MUST BE SEEDED OR OTHERWISE CONTROLLED WITH EROSION CONTROL FEATURES IMMEDIATELY AFTER STOCK PILING. STOCK PILE LOCATIONS SHALL BE APPROVED BY THE OWNER.

C. THE GENERAL CONTRACTOR SHALL PROVIDE CONTAINMENT OF ALL SOURCES OF POTENTIAL POLLUTION INCLUDING FUELING AREA, PORTABLE SANITARY FACILITIES, WASTE DEPOSITORY AREAS (DUMPSTER LOCATIONS), AND OTHER POLLUTION SOURCES. ALL AREAS WHERE CONCRETE TRUCKS ARE WASHED OUT SHALL BE DEFINED AND CONTAINED ON SITE. CONCRETE WASHOUT AREA SHALL BE CLEARLY MARKED AND THE CONTRACTOR SHALL CLEAN OUT THIS AREA PRIOR TO FINALIZING THE PROJECT (INCIDENTAL). ALL EROSION CONTROL DEVICES MUST BE MAINTAINED AS STATED IN THE POLLUTION PREVENTION PLAN.

D. CONTRACTOR SHALL TAKE PRECAUTIONS TO INSURE THAT EQUIPMENT, VEHICLES, AND PLANTING OPERATIONS DO NOT DISTURB OR DAMAGE EXISTING GRADES, WALLS, DRIVES, PAVEMENT, UTILITIES, PLANTS, LAWNS, IRRIGATION SYSTEMS, AND OTHER FACILITIES. REPAIR, REPLACE, AND/OR RETURN TO ORIGINAL CONDITION ANY DAMAGED ITEM, WITHOUT ADDITIONAL

E. THE CONTRACTOR SHALL PREVENT ACCUMULATION OF EARTH, SILTATION, OR DEBRIS ON ADJOINING PUBLIC OR PRIVATE PROPERTY FROM THE PROJECT SITE. REMOVE ANY ACCUMULATION OF EARTH OR DEBRIS IMMEDIATELY AT NO COST TO THE OWNER. TAKE REMEDIAL ACTIONS FOR PREVENTION, REPAIR, REPLACE, AND/OR RETURN TO ORIGINAL CONDITION, WITHOUT ADDITIONAL COMPENSATION

A INSTALL SILT FENCE OR COMPOST FILLED SOCK - TO BE REMOVED AT THE END OF THE PROJECT.

 $\langle B \rangle$ INSTALL INLET PROTECTION - TO BE REMOVED AT THE END OF THE PROJECT.

C INSTALL CONCRETE WASH OUT AREA - TO BE REMOVED & RESTORED AT THE END OF

 $\left< \overline{D} \right> \,$ Rolled mulch or Rolled Straw matt per sudas

(E) INSTALL STABILIZED CONSTRUCTION ENTRANCE

STORM WATER POLLUTION PREVENTION PLAN



CITY ORDINANCE:

- IF THE DEVELOPMENT SITE INCLUDES INTERNAL STREETS OR PRINCIPAL 1. ACCESSWAYS A 20-FOOT SETBACK CONSISTING OF LANDSCAPE MATERIAL SHALL BE PROVIDED ADJACENT TO SAID STREET RIGHT-OF-WAY OR PRINCIPAL ACCESSWAY. NO STRUCTURE OR PARKING AREAS WILL BE ALLOWED WITHIN THIS SETBACK AREA. ALL SIGNAGE 2. SHALL PROVIDE A TEN-FOOT SETBACK FROM THE PROPERTY LINE ALONG ALL PUBLIC RIGHTS-OF-WAY AND PRINCIPAL ACCESSWAYS. ALL SIGNAGE INSTALLED PRIOR TO SEPTEMBER 19, 2016, SHALL BE CONSIDERED 3. CONFORMING SIGNS
- 2. LANDSCAPING/OPEN SPACE REQUIREMENTS. THE MINIMUM REQUIRED OR MOST RECENT EDITION. LANDSCAPE AREA SHALL BE TEN PERCENT OF THE TOTAL DEVELOPMENT 4. THE CONTRACTOR SHALL REPORT SUBSURFACE SOIL OR SITE AREA OF THE REQUIRED DISTRICT EXCLUDING THE PERIMETER DRAINAGE PROBLEMS TO THE ENGINEER. THE CONTRACTOR SHALL SHOW PROOF OF PROCUREMENT. SETBACK AREA AS SPECIFIED HEREIN. IT IS THE INTENT OF THIS 5. REGULATION THAT IN LARGER DEVELOPMENT SITES OPEN SPACE AND SOURCES. QUANTITIES AND VARIETIES FOR ALL SHRUBS. LANDSCAPE AREAS SHOULD BE DISTRIBUTED THROUGHOUT THE PERENNIALS. ORNAMENTAL GRASSES WITHIN 21 DAYS DEVELOPMENT SITE RATHER THAN ISOLATED IN ONE AREA OF THE SITE. FOLLOWING THE AWARD OF CONTRACT. TIMELY PROCUREMENT A MINIMUM OF 0.02 POINTS PER SQUARE FOOT OF TOTAL DEVELOPMENT OF ALL PLANT MATERIAL IS ESSENTIAL TO THE SUCCESSFUL SITE AREA SHALL BE ACHIEVED WITH PLANTING OF A COMBINATION OF COMPLETION AND INITIAL ACCEPTANCE OF THE PROJECT. TREES AND SHRUBBERY. IF, IN THE JUDGMENT OF THE PLANNING AND 6. SUBSTITUTIONS SHALL ONLY BE ALLOWED WHEN THE ZONING COMMISSION THE REQUIRED NUMBER OF POINTS RESULT IN AN CONTRACTOR HAS EXHAUSTED ALL SOURCES FOR THE EXCESSIVE NUMBER OF PLANTINGS, UP TO TEN PERCENT OF THE TOTAL SPECIFIED MATERIAL, AND HAS PROVEN THAT THE SPECIFIED REQUIRED POINTS CAN BE ASSIGNED TO OPEN GREEN SPACE AT THE MATERIAL IS NOT AVAILABLE. THE CONTRACTOR MUST PROVIDE RATE OF ONE POINT FOR EACH 500 SQUARE FEET OF OPEN GREEN NAME AND VARIETY OF SUBSTITUTION TO THE ENGINEER FOR SPACE. APPROVAL PRIOR TO TAGGING OR PLANTING. SUBSTITUTIONS STREET TREE PLANTING. A MINIMUM OF 0.75 POINTS PER LINEAR FOOT OF SHALL BE NEAREST EQUIVALENT SIZE OF VARIETY OF PLANT STREET FRONTAGE SHALL BE REQUIRED. HAVING SAME ESSENTIAL CHARACTERISTICS.
- PARKING AREAS. IN ADDITION TO THE OPEN SPACE AND LANDSCAPING 7. ALL PLANT MATERIAL SHALL BE NURSERY GROWN, SOUND, HEALTHY, VIGOROUS AND FREE FROM INSECTS, DISEASE AND REQUIREMENTS SPECIFIED HEREIN. TREE PLANTINGS AND OTHER LANDSCAPE TREATMENTS SHALL BE REQUIRED WITHIN DESIGNATED INJURIES, WITH HABIT OF GROWTH THAT IS NORMAL FOR THE PARKING AREAS. THE INTENT OF THIS REQUIREMENT SHALL BE TO SPECIES. SIZES SHALL BE EQUAL TO OR EXCEEDING SIZES INDICATED ON THE PLANT SCHEDULE. THE CONTRACTOR SHALL PROVIDE SHADE AND VISUAL RELIEF IN LARGE PARKING AREAS. IT IS RECOMMENDED THAT AT LEAST ONE OVERSTORY TREE BE ESTABLISHED SUPPLY PLANTS IN QUANTITY AS SHOWN ON DRAWINGS. FOR EVERY 15 PARKING STALLS OR 2,500 SQUARE FEET OF HARD 8. STAKE OR PLACE ALL PLANTS IN FIELD AS INDICATED ON THE SURFACED PARKING SPACE AREA. SAID TREES SHALL BE PROVIDED WITH DRAWINGS OR AS DIRECTED BY THE ENGINEER FOR APPROVAL A PROTECTED ISLAND AND ADEQUATE PERMEABLE SURFACE AREA TO BY THE OWNER PRIOR TO PLANTING. PROMOTE GROWTH AND FULL MATURITY, SHRUBBERY, UNDERSTORY TREES, OR LANDSCAPE BERMS ARE TO BE REQUIRED AROUND THE LANDSCAPE CONSTRUCTION NOTES: PERIMETER OF ALL PARKING AREAS CONTAINING TEN OR MORE PARKING STALLS. TYPE 1 LAWN MIXTURE (HYDROSEED OR SOD)
- MEASURED COMPLIANCE. THE POINT SCHEDULE BELOW AND CONDITIONS APPLY TO REQUIRED LANDSCAPING IN ALL ZONES AND SHALL BE USED IN DETERMINING ACHIEVED POINTS FOR REQUIRED PLANTING:

KEY	BOTANICAL NAME	ANICAL NAME COMMON NAME QTY. SIZ									
		Overstory Trees									
GD	GYMNOCLADUS DIOICA 'ESPRESSO'	ESPRESSO KENTUCKY COFFEE	9	2" CALIPER							
GB	GINKO BILOBA	GINKO (MALE ONLY)	21	2" CALIPER							
		Shrubs									
BGM	BUXUS X 'GREEN MOUNTAIN'	GREEN MOUNTAIN BOXWOOD	76	#3 CNT							
	<u>c</u>	Ornamental Grasses									
CA	CALAMAGROSTIS X ACUTIFLORA 'KARL FOERSTER'	KARL FOERSTER GRASS	80	#1 (12" TALL X 6" WIDE							
		· · ·									

POINT SCHEDULE										
DESCRIPTION	POINTS / UNIT	PROPOSED STREET	PROPOSED ENTIRE SITE							
OVERSTORY TREES										
4" CALIPER OR GREATER	100									
3" CALIPER OR GREATER	90									
2" CALIPER OR GREATER	80	9	21							
UNDERSTORY TREES										
2" CALIPER OR GREATER	40									
1.5" CALIPER OR GREATER	30									
1" CALIPER OR GREATER	20									
SHRUBS										
5 GALLON OR GREATER	10									
2 GALLON OR GREATER	5		76							
CONIFERS										
10' HEIGHT OR GREATER	100									
8' HEIGHT OR GREATER	90									
6' HEIGHT OR GREATER	80									
5' HEIGHT OR GREATER	40									
4' HEIGHT OR GREATER	30									
3' HEIGHT OR GREATER	20									
TOTAL POINTS		960	2060							
REQUIRED (0.02 X 83,043 SF AREA)	1661									
REQUIRED (0.75 X 934LF STREET)	701									
REQUIRED (1 OVERSTORY TREE PER 2500 SF PARKING) 45,500 SF PARKING LOT	19									
Overall Combined Points		3020								

	NO.	REVISION	BY	DATE	NO.	REVISION	BY	DATE	$\cap \cap \land$	Clapsaddle-Garber Associates, Inc		
RAPHIC SCALE									GA	5106 Nordic Dr.	DESIGNED:DATE: DRAWN:DATE:	
60' 90'									-	Cedar Falls, Iowa 50613 Ph 319-266-2058	CHECKED: DATE: CEDAR FALLS, IOWA	
50 50										www.cgaconsultants.com	APPROVED: DATE: CEDAK FALLS, IOWA	

LANDSCAPE NOTES:

- PLANT QUANTITIES ARE FOR INFORMATION ONLY; DRAWING SHALL PREVAIL IF CONFLICT OCCURS. CONTRACTOR IS RESPONSIBLE FOR CALCULATING OWN QUANTITIES AND BASING BID ACCORDINGLY
- CONTRACTOR SHALL PLACE SHREDDED HARDWOOD BARK MULCH AROUND ALL TREES AND IN ALL PLANTING BEDS TO A DEPTH OF 3". WALNUT PRODUCTS ARE PROHIBITED.
- KIND, SIZE AND QUALITY OF PLANT MATERIAL SHALL CONFORM TO AMERICAN STANDARD FOR NURSERY STOCK, ANSI 260-2004,

•		•	٠	٠		٠	٠
ŀ	٠	*		•	٠	*	

SITE INFORMATION:

TOTAL SITE AREA = 83,043 S.F.

EXISTING

- GREEN SPACE AREA = 80,028 S.F.
- ACCESS ROADWAY = 3015 S.F.
- GRAVEL AREA = 0 S.F.
- EXISTING BUILDING AREA = 0 S.F.

PROPOSED

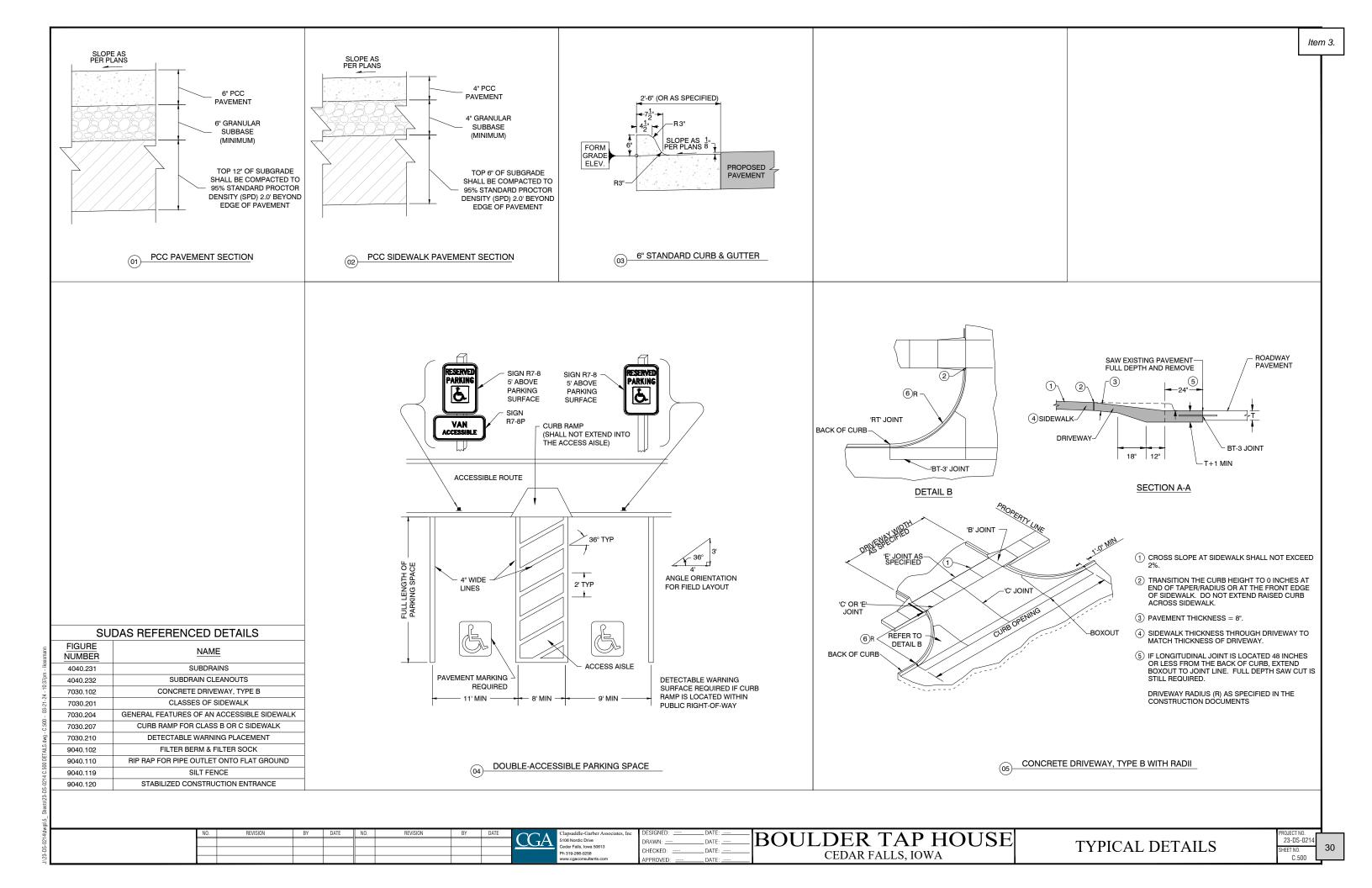
- GREEN SPACE AREA = 24,384 S.F.
- ALL IMPERVIOUS AREAS (W/O BUILDING) = 51,530 S.F.
- PROPOSED BUILDING AREA = 7,130 S.F.


OPEN SPACE REQUIREMENTS

DESCRIPTION	REQUIRED
TOTAL DEVELOPED SITE AREA	-
GREEN SPACE	10%

PROVIDED 83 043 S F

24,384 S.F. (29.4%)






Size	Length	Count		D	W	Mark	Size	Length	Count
4	2'-0"	3		40"	71 40"	4f1	4	7'-6"	3
4	3'-8"	2		40	7-10	4f2	4	3'-8"	6
4	2'-6 1/2"	3	1	E 4"	0' 5"	4f1	4	8'-1"	3
4	3'-8"	2		54	ö-5"	4f2	4	3'-8"	6
4	3'-1"	3		60"	01 4 4 11	4f1	4	8'-7"	3
4	3'-8"	3		00	0-11	4f2	4	3'-8"	6
4	4'-2"	3		66"	0' 11"	4f1	4	8'-7"	3
4	3'-8"	3		00	0-11	4f2	4	3'-8"	6
4	5'-3"	3		70"	10' 0"	4f1	4	9'-8"	3
4	3'-8"	4		12	10-0	4f2	4	3'-8"	7
4	6'-4"	3		70"	10' 7"	4f1	4	10'-3"	3
4	3'-8"	5		10	10-7	4f2	4	3'-8"	7
4	6'-11"	3		04"	111 1"	4f1	4	10'-9"	3
4	3'-8"	5		04	11-1	4f2	4	3'-8"	8
	4 4 4 4 4 4 4 4 4 4 4 4 4	$\begin{array}{c ccccc} & & & & & & & \\ \hline & & & & & & \\ \hline & & & &$	$\begin{array}{c ccccccccccccccccccccccccccccccccccc$						

TYPICAL DETAILS	
-----------------	--









Project Number: 23-14810

2/14/2

33





Project Number: 23-14810



Date: 2/14/2 34





2/14/2

35

Project Number: 23-14810