

AGENDA CITY OF CEDAR FALLS, IOWA PLANNING AND ZONING COMMISSION MEETING WEDNESDAY, MARCH 27, 2024 5:30 PM AT CITY HALL, 220 CLAY STREET

Call to Order and Roll Call

Approval of Minutes

1. Planning and Zoning Commission Regular Meeting Minutes for February 28, 2024

Public Comments

Old Business - None

New Business

2. Preliminary Plat- Panther West Additions (PP23-009)

Petitioner: Brent Dahlstrom of Panther Farms LLC, Owner; Brewer Civil LLC, Engineer

Previous discussion: None

Recommendation: Introduction and Discussion

P&Z Action: Discuss and continue to the next meeting

3. Rezoning – 2300 Main Street, 2216 Main Street, and 127 E 23rd Street; West of Main Street;

North of E Seerley Blvd. (RZ24-002)

Petitioner: Seven D LLC, owner; Chris Fischels of Fischels Commercial & Residential Group,

applicant

Previous discussion: None

Recommendation: Introduction and set date of public hearing

P&Z Action: Discuss and set date of public hearing for April 10, 2024

Commission Updates

Adjournment

Reminders:

* April 10 and April 24 - Planning & Zoning Commission Meetings

* April 1 and April 15 - City Council Meetings

Cedar Falls Planning and Zoning Commission Regular Meeting February 28, 2024 Cedar Falls, Iowa

MINUTES

The Cedar Falls Planning and Zoning Commission met in regular session on February 28, 2024 at 5:30 p.m. at City Hall. The following Commission members were present: Alberhasky, Hartley, Henderson, Johnson, Leeper, Sorensen, and Stalnaker. Grybovych and Moser were absent. Karen Howard, Planning & Community Services Manager and Thomas Weintraut, Planner III, were also present.

- 1.) Acting Chair briefly introduced new commission members Maureen Henderson, Brent Johnson, and Gordon Sorensen.
- 2.) Acting Chair Hartley noted the Minutes from the January 24, 2024 regular meeting are presented. Alberhasky made a motion to approve the Minutes as presented. Leeper seconded the motion. The motion was approved unanimously with 8 ayes (Alberhasky, Hartley, Henderson, Johnson, Leeper, Moser, Sorensen and Stalnaker), and 0 nays.
- 3.) The first item of business was a Land Use Map Amendment and Rezoning request for approximately 2.7-acre parcel formerly known as 3225 W. 1st Street. Community Services Manager Howard explained that the item has been withdrawn by the applicant, so no further action is needed.
- 4.) The next item for consideration by the Commission was Zoning Code text amendments regarding updates to the floodplain regulations associated with the adoption of the new Flood Insurance Rate Maps by FEMA. Acting Chair Hartley introduced the item and Planner Weintraut provided background information. He explained that most of the amendments are just clarifications or additional definitions that need to be updated to current FEMA standards. There are approximately eight sections that will need to be updated prior to the effective date of the new floodplain maps on May 8, 2024. Weintraut discussed the background of the map updating process that started in 2019. He noted that the DNR reviewed the City's ordinance and recommended changes to bring the City's ordinance into compliance with FEMA requirements. He went on to discuss each proposed text amendment.

Sorensen inquired whether the Commission needed to review and approve the new floodplain maps. Howard clarified that FEMA adopts the maps and then requires local jurisdictions to acknowledge the new maps and make any necessary amendments to floodplain ordinances prior to the effective date of the new maps, which is May 8, 2024. Leeper made a motion to approve the item. Henderson seconded the motion. The motion was approved unanimously with 7 ayes (Alberhasky, Hartley, Henderson, Johnson, Leeper, Sorensen and Stalnaker), and 0 nays.

5.) The Commission then nominated and appointment of officers for 2024. Alberhasky spoke on behalf of the nominating committee stating that David Hartley has been

nominated to be Chair and Brad Leeper has been nominated to be Vice-Chair. Both accepted that nomination.

Alberhasky made a motion to approve the nominations. Sorensen seconded the motion. The motion was approved unanimously with 7 ayes (Alberhasky, Hartley, Henderson, Johnson, Leeper, Sorensen and Stalnaker), and 0 nays.

6.) As there were no further comments, Alberhasky made a motion to adjourn. Henderson seconded the motion. The motion was approved unanimously with 7 ayes (Alberhasky, Hartley, Henderson, Johnson, Leeper, Sorensen and Stalnaker), and 0 nays.

The meeting adjourned at 6:00 p.m.

Respectfully submitted,

Karen Howard

Community Services Manager

Joanne Goodrich

Administrative Assistant

Joanne Goodrick



DEPARTMENT OF COMMUNITY DEVELOPMENT

City of Cedar Falls 220 Clay Street Cedar Falls, Iowa 50613 Phone: 319-273-8600 Fax: 319-273-8610

MEMORANDUM

Planning & Community Services Division

TO: Planning & Zoning Commission

www.cedarfalls.com

FROM: Jaydevsinh Atodaria (JD), AICP, City Planner I

Matthew Tolan, Civil Engineer II

DATE: March 21, 2024

SUBJECT: Preliminary Plat for Panther West Additions (PP23-009)

REQUEST: To approve Panther West Additions Preliminary Plat (PP23-009)

PETITIONER: Brent Dahlstrom, Owner; Brewer Civil LLC, Engineer

LOCATION: The property is located south of Greenhill Road and North of Aldrich

Elementary School

PROPOSAL

It is proposed to subdivide the 54.79 acres (as highlighted in the image to the right) of property located south of Greenhill Road and north of Aldrich Elementary School to create 131 residential lots. It is intended to develop the subject property with detached single-family dwelling units and a tract intended to be dedicated to the City for a future public trail.



BACKGROUND

Panther Builders LLC has submitted a preliminary plat for Panther West Additions for review. The subject property was recently rezoned from R-1 Residence District and MU Mixed Use Residential District to RP Planned Residential District for detached single-family dwelling units. The RP Zoning for the area was approved by the City Council on March 4, 2024, along with the approval of an RP Master Plan for the subject property and the development procedures

agreement that includes the agreed-upon standards and conditions for the development. Both the RP Master Plan and the agreement document are attached in the packet for reference.

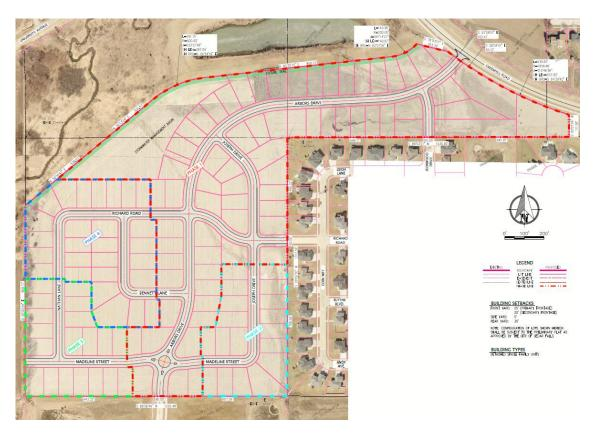
The developer now requests approval of the preliminary plat for the subject property.

STAFF ANALYSIS

Zoning

The proposed subdivision plat includes 131 lots on 54.79 (approx.) acres of land which will be accessed via Greenhill Road from the north, Richard Road from the east, Arbors Drive, and Ironwood Drive from the south. The property is zoned RP, Planned Residential which permits a variety of uses subject to an approved master development plan.

The purpose of the R-P Planned Residence District is to permit the establishment of multi-use and integrated-use residential developments and to provide for the orderly planned growth of residential developments in larger tracts of land. The RP District allows flexibility in the types of dwellings, lot sizes, building heights, and setbacks. However, to ensure that the area is developed in an orderly manner, provides for efficient traffic circulation between neighborhoods, and includes the necessary infrastructure to meet the needs of the future residents, a master plan must be submitted with the rezoning, and a developmental procedures agreement. It is also intended that such planned residence districts be designed and developed in substantial conformity with the standards of the comprehensive plan and with recognized principals of civic design, land use planning, and landscape architecture. The proposed preliminary plat aligns well with the recently approved RP Master Plan (See the approved RP Master Plan image below for reference) and the developmental procedures agreement.

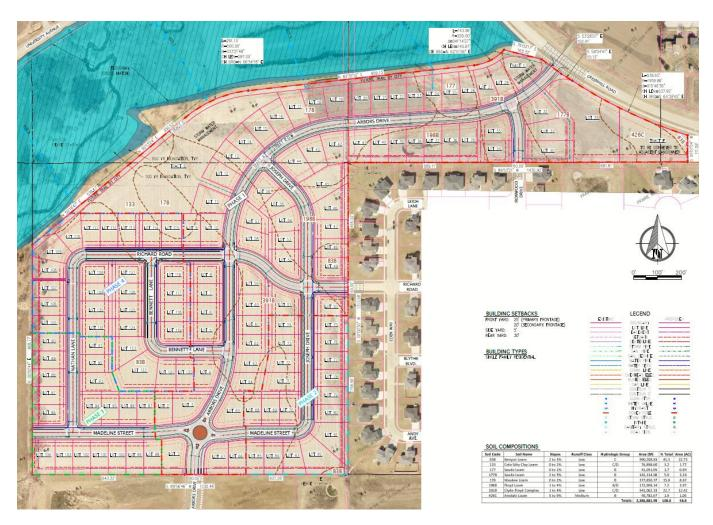


Setbacks equal to what is required in the R-4 Zoning District are required around the perimeter of the RP District. Therefore, where lots back up to the perimeter of the development, the setback is 30 feet to match the rear yard setback and the setback is 10% of the lot width, where lots back up to the perimeter of the development to match the side yard setback in the R-4 Zone. Staff notes that the perimeter setback needs to be labeled on the Preliminary Plat. The deed of dedication and the preliminary plat will outline the minimum building setback standards for all lots in the subdivision (detailed below). The lots as proposed satisfy minimum lot width and area criteria as specified in R-P Planned Residence District.

Subdivision Design

Street layout and connectivity:

The street layout is one of the most important aspects of the proposed master plan as it should demonstrate a well-connected street pattern with multiple, direct routes between neighborhood destinations with a phasing plan that ensures that critical street routes are completed first to reduce traffic congestion, encourage safe walking and biking, improve emergency access and response times, and allow for the timely provision of essential infrastructure. Better street connectivity also opens the possibility of development to surrounding undeveloped/unplatted areas.



The proposed preliminary plat (see image above for reference) follows the approved RP Master Plan for the subject property to ensure better street layout and connectivity. Arbors

Drive will be extended northward to W. Greenhill Road. Richard Road will be extended westward into the proposed development and Ironwood Drive will be extended northward to connect to W. Greenhill Road. All these street extensions allow both the proposed development and the adjacent developments east and south of the subject property with alternative routes to and from the area, distributing the traffic in the neighborhood and more importantly providing needed street connections to navigate between the subdivisions. Staff notes that the proposed extension of streets as noted above will address the missing critical connections for the surrounding land uses including Aldrich Elementary School.

In addition, Madeline Street will be extended westward from Arbors Drive, providing a connection opportunity for future development with all city services being stubbed to the western boundary of the subject property.

A traffic circle will be incorporated at the intersection of Arbors Drive and Madeline Street as part of the proposed subdivision construction in phase 1. Work will include a mountable intersection that will allow larger vehicles to pass through the intersection without impedance. The traffic circle will assist with traffic calming along Arbors Drive adjacent to Aldrich Elementary. The traffic circle will also assist pedestrian users with shorter crossing distances and separate lanes.

Public Sidewalks:

To provide continuity for pedestrian circulation, public sidewalks will be extended. With the proposed plat, the developer will be continuing to extend a 10 feet-wide trail from the McMahill Plat along the east of Arbors Drive and transition it to 6 feet wide sidewalk along the east side of the proposed northward extension of Arbors Drive in Panther West. The 6-foot-wide sidewalk will be extended northerly to the Greenhill Road trail system. Besides this, a 4-foot-wide sidewalk will be placed along all street frontages as required by the City's subdivision code. The deed of dedication will outline the details of the provision of sidewalks throughout the subdivision.

Future Public Trail:

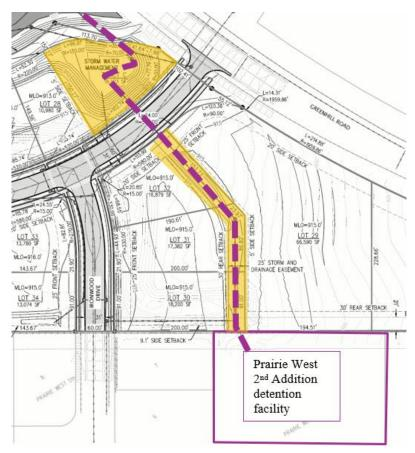
As per the approved RP Master Plan and developmental procedures agreement for the subject property, the developer has included Tract D, which will be dedicated to the City of Cedar Falls for a future public trail along the northern boundary of the subdivision. This Tract will be developed and dedicated to the City in Phase 1 of the project. However, the trail will be added at a later date by the city. Tract D is located between the lots (in the proposed subdivision) and the floodway area (north of the proposed subdivision boundary). Staff notes that careful grading is done to ensure that no encroachment of any grading work is done in the floodway area (north of the proposed subdivision boundary).

The Developer will be responsible for providing two trail through connections from the internal roadway to the proposed Tract D, via a 6 ft. wide concrete sidewalk, 6 inches thick, and 15 ft. wide access easement. Maintenance of the sidewalk between properties will be the responsibility of both adjacent property owners or Home Owners Association (HOA) if in an tract. The proposed plat currently only shows one through connection to Tract D. A second connection needs to be provided with similar specifications. The 15 ft. wide easement will ensure sufficient distance between two adjacent homes since the proposed side-yard setback is 5 feet and future maintenance ability. These through connections will allow future residents in the area direct access to the trail. As the trail is built, it may promote pedestrian vs vehicular travel to the future City Park and Aldrich Elementary School (south of the proposed subdivision).

The deed of dedication will outline the conditions under which the City will accept this trail tract area as it must be graded and seeded according to City standards to provide a level space for future use and maintenance.

Stormwater Management:

The overall development will utilize two regional detention facilities (Tract B and C on the proposed plat) that will be constructed to collect stormwater from the street network by intakes or captured by overland swales within protected drainage easements to be conveyed to the regional detention area. Tract B will collect the majority of the preliminary plat boundaries and Tract C will collect the far easterly side of the development near the intersection of Arbors Drive and Ironwood Drive. Tract C also accounts for the collection and bypass of the Prairie West Addition detention facility (located south of proposed Lot 29). The Prairie West 2nd Addition basin currently outfalls by overland flow that will be rerouted into the proposed Panther West Addition's storm sewer network and released into proposed Stormwater Management area (Tract C) with a new outfall into the northerly City property (see image to the for additional reference)



Overland drainage routes are present throughout the proposed Panther West Addition and overall conveyance of the tracts will be released to the northern City property. A Maintenance and Repair Agreement (MRA) will be established between the City and developer, prior to the final plat, for the detention facilities to be maintained by the associated benefited properties the basins serve.

During construction, both the basins (Tract B and C) will be established in the first phase of construction. It will become the responsibility of the developer not to impede the flow of the existing detention facility located in Prairie West 2nd. It will also be the developer's responsibility to create and maintain a Storm Water Pollution Prevention Plan that will limit onsite erosion from construction-related activities, as outlined by the City Code. Compliance with these requirements will help to reduce sedimentation within the stormwater facilities.

Sanitary Sewer

The sanitary sewer will be extended from Greenhill Road into this subdivision. The sewer will be extended along Arbors Drive and Ironwood Drive. Then the sanitary will continue southwesterly and extend along Arbors Drive, Joeseph Drive, Richard Road, Bennett Lane, Nathan Lane, and then Madeline Street. The sanitary sewer will be extended to the limits of the plat on the westerly edge of Madeline Street, per the City's subdivision ordinance to accommodate future growth.

Utilities

City technical staff, including Cedar Falls Utilities (CFU) personnel, noted that the water, electric, gas, and communication services are available at the site. The developer is responsible for the construction of a properly sized water system from the 12" water main on the north end of Arbors Drive, the west end of Richard Road, the north end of Ironwood Drive, and the west side of Greenhill Road to and throughout the proposed addition. The water main will need to be to tie into the existing water main on the east side of Arbors Drive. The water main will be installed on the north/west side of the roads throughout the development. The developer will install electric and gas utilities throughout the addition. The fire hydrant and valve placement locations will need to be finalized during the water construction plan review. The developer is responsible for the cost of the streetlight installations required for any City streets.

Easements:

The proposed preliminary plat shows easements to provide access to services for the development of the subject property. Most of the lots will have drainage easements either along the side property line or rear property line. The plat also labels access easement, and electrical transmission easement on several lots. No encroachments including building structures, overhang of a structure, fences, landscaping shrubs/trees, driveways, private gardens, or any other obstruction will be allowed in any easement.

Subdivision Phasing

The development has four phases. The first phase includes the extension of critical street connections including the extension of Richard Road, Ironwood Drive and Arbors Drive into the proposed development. Phase 1 will include the development of 67 detached single-family dwelling units, two tracts for Stormwater Management, a tract for conveyance to adjacent landowners, and a tract for a Future Public trail. Phases 2 and 4 will include the development of 18 and 27 detached single-family dwelling units respectively. Phase 3 will include the development of 19 detached single-family dwelling units and an extension of Madeline Street up to the western boundary of the subdivision. The proposed phasing aligns well with the approved RP Master Plan. The extensions of critical street infrastructure in Phase 1 of the project will likely ease traffic from existing development to the east and provide access to Aldrich Elementary School from both Greenhill Road and Richard Road.

Lot Standards

As per the R-P, Residential Planned zoning district, there are no minimum yard or height requirements except that the minimum yards, as specified in the R-4 residence district shall be provided around the boundaries of the planned residence district. The perimeter setbacks are described in the zoning section above.

Minimum principal building setbacks:

The developer proposes the following minimum setbacks for all the lots in the development.

- Minimum Front Yard setback = 25 feet (Primary frontage as shown on the plat)
- Minimum Front Yard setback = 20 feet (Secondary frontage as shown on the plat)
- Minimum Side Yard setback = 5 feet
- Minimum Rear Yard setback = 30 feet

City staff finds that the setbacks will be appropriate for the development being like setback requirements for single-family dwellings in the R-4 District. All setback information is labeled on

the plat for additional reference. However, staff notes that a label showing the perimeter setback line along the periphery of the proposed subdivision must be shown on sheet PP-2.

Lot size:

As per the R-P District standards, the lot area requirements of the R-4 District shall apply. In the R-4 District, detached single-family units require a minimum of 6000 square feet. The proposed lot sizes in the development vary from 10,125 sq. ft. to 66,590 sq. ft. All proposed lots exceed the requirements of the RP District.

Driveways:

As per the approved Development Procedural Agreement for the subject property, the developer will have to ensure driveway curb cuts spacing requirement. Staff notes that some of the corner lots located along Arbors Drive will need to maintain a minimum driveway separation of 75'-0 from the opposing street as per SUDAS. The width of driveway may be reduced to maintain intersection clearance defined in SUDAS. Staff notes that the developer will be adding some language about restricting driveway widths for certain lots to meet driveway spacing requirements. Staff also note that no direct driveway access shall be allowed on. W. Greenhill Road for Lot 29.

Notification of Surrounding Property Owners:

City Staff sent a courtesy notice to the surrounding property owners on March 18th, 2024.

TECHNICAL COMMENTS

The petitioner's engineer has previously submitted a stormwater management plan to the City and it has been reviewed by the City Engineer. The City Engineer has determined that the plan meets the City's subdivision requirements and also finds that the design will improve the drainage pattern that has developed over the years on this undeveloped parcel of land.

OUTSTANDING ISSUES

There are some minor label corrections to be done on the plat, including showing and labeling the perimeter setback on sheet PP-2.

The developer needs to provide two 15-foot-wide access easements through the proposed lots to provide a direct connection to the future City trail Tract D as specified in the Future Public Trail section of the staff report earlier.

The draft deed of dedication has been submitted by the applicant. Staff is working with the developer to finalize it. The wording of this document will be dependent on the conditions and specifications of the plat as recommended by the Planning and Zoning Commission.

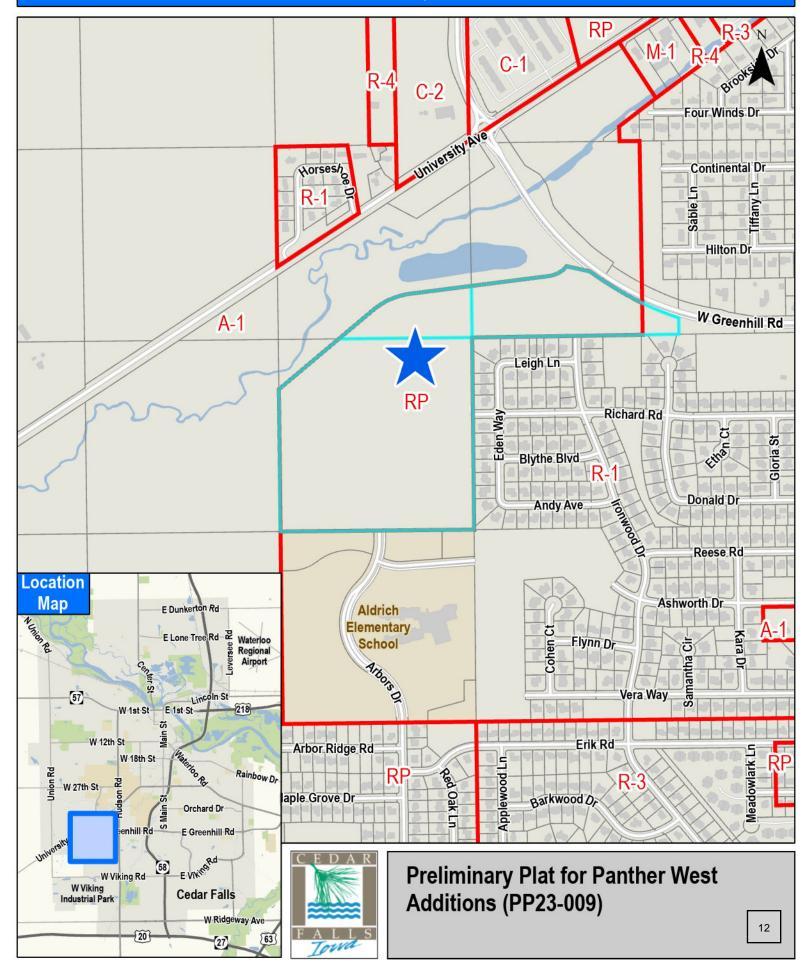
STAFF RECOMMENDATION

The proposed preliminary plat for Panther West Additions (PP23-009) is being introduced for discussion and public comment. City staff requests direction from the Commission and recommends continuing the discussion to the next Planning and Zoning meeting for a formal recommendation at that time.

PLANNING & ZONING COMMISSION

Introduction& Discussion 03/27/2024

Cedar Falls Planning and Zoning March 27, 2024



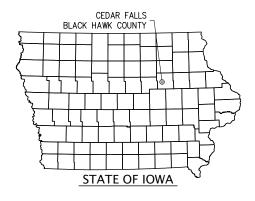
PRELIMINARY PLAT

FOR

PANTHER WEST ADDITIONS

TO THE CITY OF CEDAR FALLS, BLACK HAWK COUNTY, IOWA

PN: PROJECT # 2024_0314



NOTE

- THIS PRELIMINARY PLAT IS A CONCEPTUAL REPRESENTATION OF THE PROPOSED DEVELOPMENT. ANY FINAL PLAT AND RELATED IMPROVEMENTS REQUIRED BY THE DEVELOPMENT SHALL MEET. THE REQUIREMENTS OF THE CITY OF CEDAR FALLS.
- 2. FINAL EASEMENT SIZING SHALL BE REVIEWED AT TIME OF FINAL PLATTING, SIZING SHOWN IS BASED ON ASSUMED DEPTH AND SIZES OF UTILITIES
- 3. TRACK A SHALL BE DEDICATED TO THE CITY OF CEDAR FALLS FOR PUBLIC RIGHT-OF-WAY
- TRACTS B & C SHALL BE USED FOR STORM WATER DETENTION/RETENTION AND OVERFLOW ROUTING. FINAL SIZING IS DEPENDENT ON AN APPROVED STORM WATER MANAGEMENT REPORT.
- 5. TRACT D SHALL BE DEDICATED TO THE CITY OF CEDAR FALLS FOR A FUTURE PUBLIC TRAIL.
- 6. TRACT F SHALL BE CONVEYED TO ADJACENT LANDOWNER DIRECTLY SOUTH.
- ALL LOT FRONTAGE (INCLUDING DOUBLE FRONTAGE), SHALL HAVE A 10' PUBLIC UTILITY
 EASEMENT FROM THE PROPERTY LINE INTO THE LOT UNLESS NOTED AS GREATER ON THIS
 DOCUMENT.
- ALL UTILITY EASEMENT SHOWN ARE SUBJECT TO UTILITY APPROVAL AT TIME OF FINAL PLATTING.
- TRAFFIC CALMING MEASURES INCLUDE IMPLEMENTATION OF ROUNDABOUT AND PROVIDING REDUCED STRAIGHT SECTIONS OF ROADWAY.

PREPARED FOR

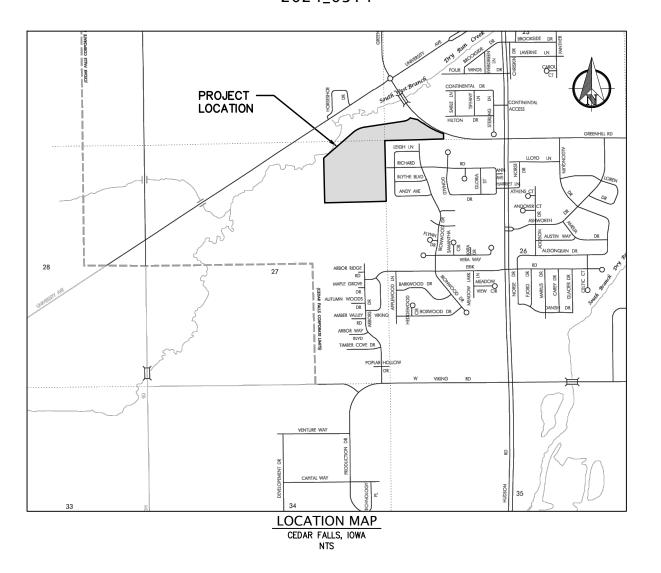


DEVELOPER

PANTHER FARMS, LLC PO BOX 128 CEDAR FALLS, IOWA 50613

CIVIL ENGINEER

BREWER CIVIL, LLC 2920 McCLAIN DRIVE CEDAR FALLS, IOWA 50613 ENGINEER: NICK BREWER, PE 319.575.2725





Sheet List Table		
Sheet Number	Sheet Title	
PP-1	COVER	
PP-2	PRELIMINARY PLAT - SITE MAP	
PP-3	PRELIMINARY PLAT - SOUTH	
PP-4	PRELIMINARY PLAT - NORTHWEST	
PP-5	PRELIMINARY PLAT - NORTHEAST	

LEGAL DESCRIPTION

Northeast Quarter of the Northeast Quarter of Section 27, Township 89 North, Range 14 West of the 5th P.M., Black Hawk County, lowa, except that part lying within 574 LD 64 as shown and depicted on Plat of Survey Doc. #2013-13902.

And

All that part of the Southeast Quarter of the Southeast Quarter of Section 22.
Township 89 North, Range 14 West of the 5th P.M., Black Hawk County, Iowa, Iying
Southerly of 574 LD 64 as shown and depicted on Plat of Survey Doc. #2013-13902.

And

All that part of the South one-half of the Southwest Quarter of Section 23, Township 89 North, Range 14 West of the 5th P.M., Black Hawk County, lowa, lying Southerly of 574 LD 64 and Doc. #2013-12296 as shown and depicted on Plat of Survey Doc. #2013-13902.

Containing 54.79 Acres

CURRENT ZONING

M-U & R-1

PROPOSED ZONING

?-P

AVERAGE LOT SIZE

13,000 SF / 0.30 ACRES (FIGURE EXCLUDES ALL TRACTS)

PP-I

2024_0314 FINAL SUBMITTAL



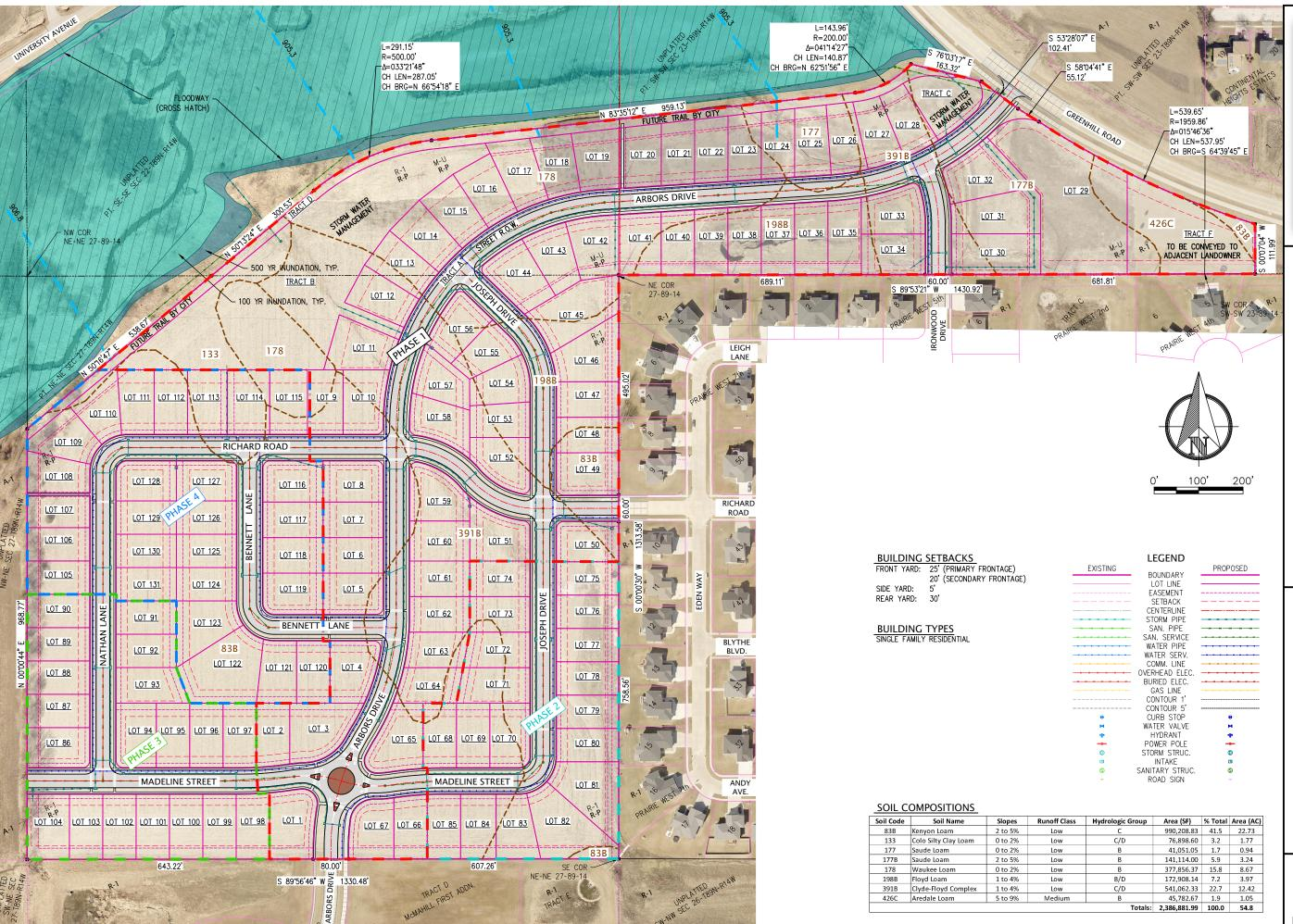
I hereby certify that this Engineering document was prepared by me or under my direct personal supervision and that I am a duly Licensed Professional Engineer under the laws of the State of Iowa.

Nicholas C Brewer, P.E. LICENSE NO. 28034

Signature Date

My License renewal date is: <u>DECEMBER 31, 2024</u>
Pages or sheets covered by this seal:

13



Item 2.

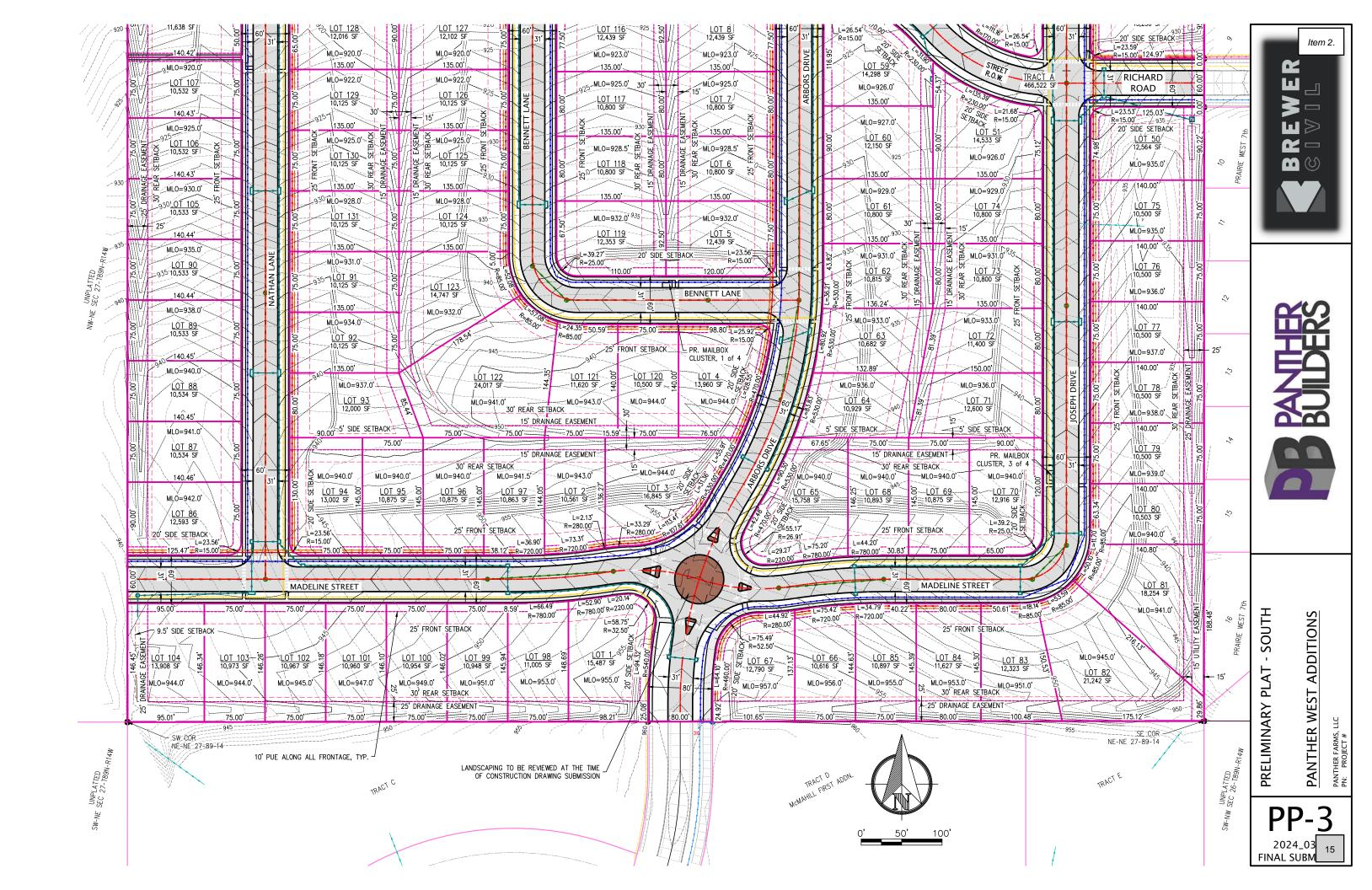


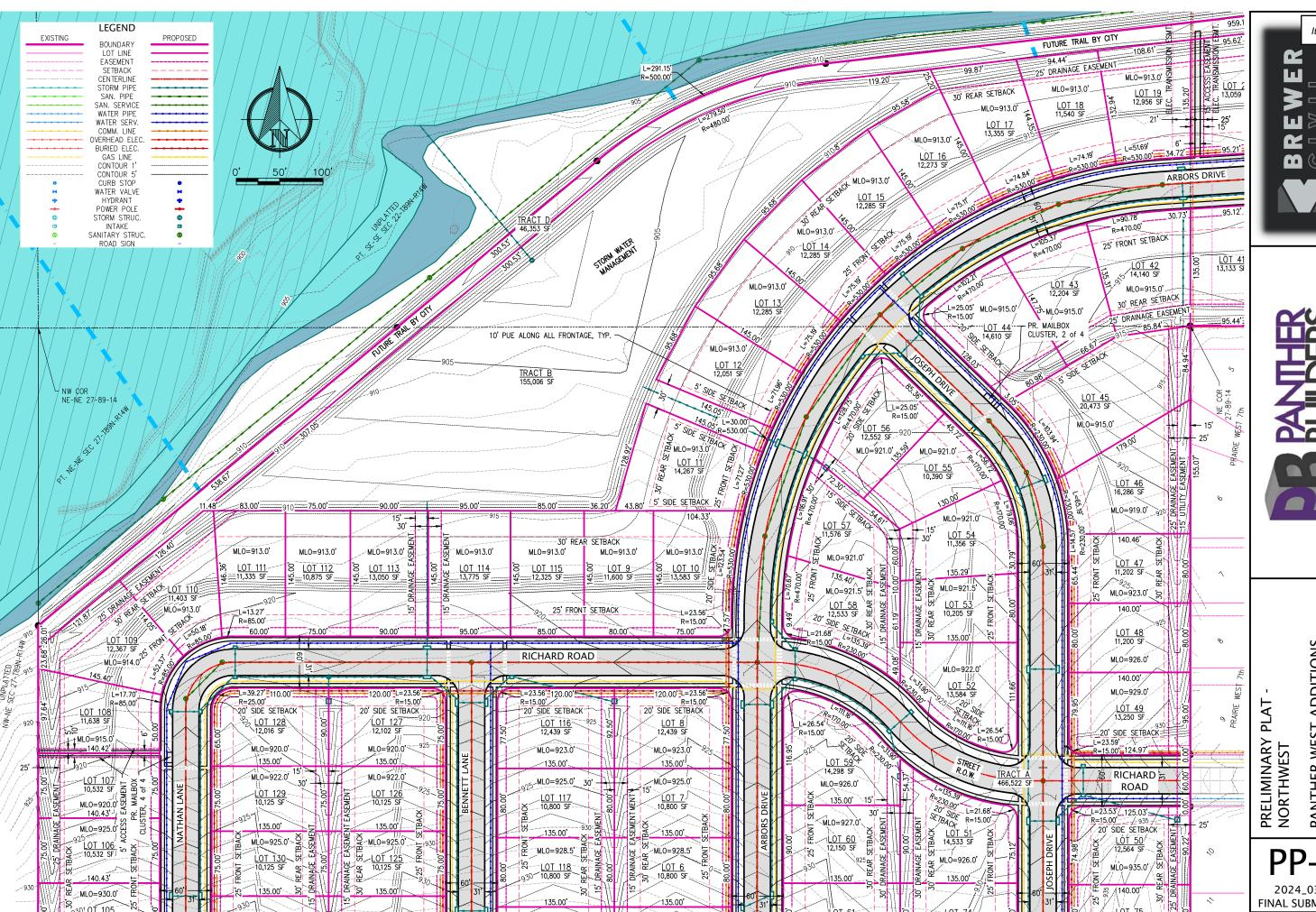
PRELIMINARY PLAT - SITE MAP

PANTHER WEST

ADDITIONS

PP-2
2024_03
FINAL SUBM
14



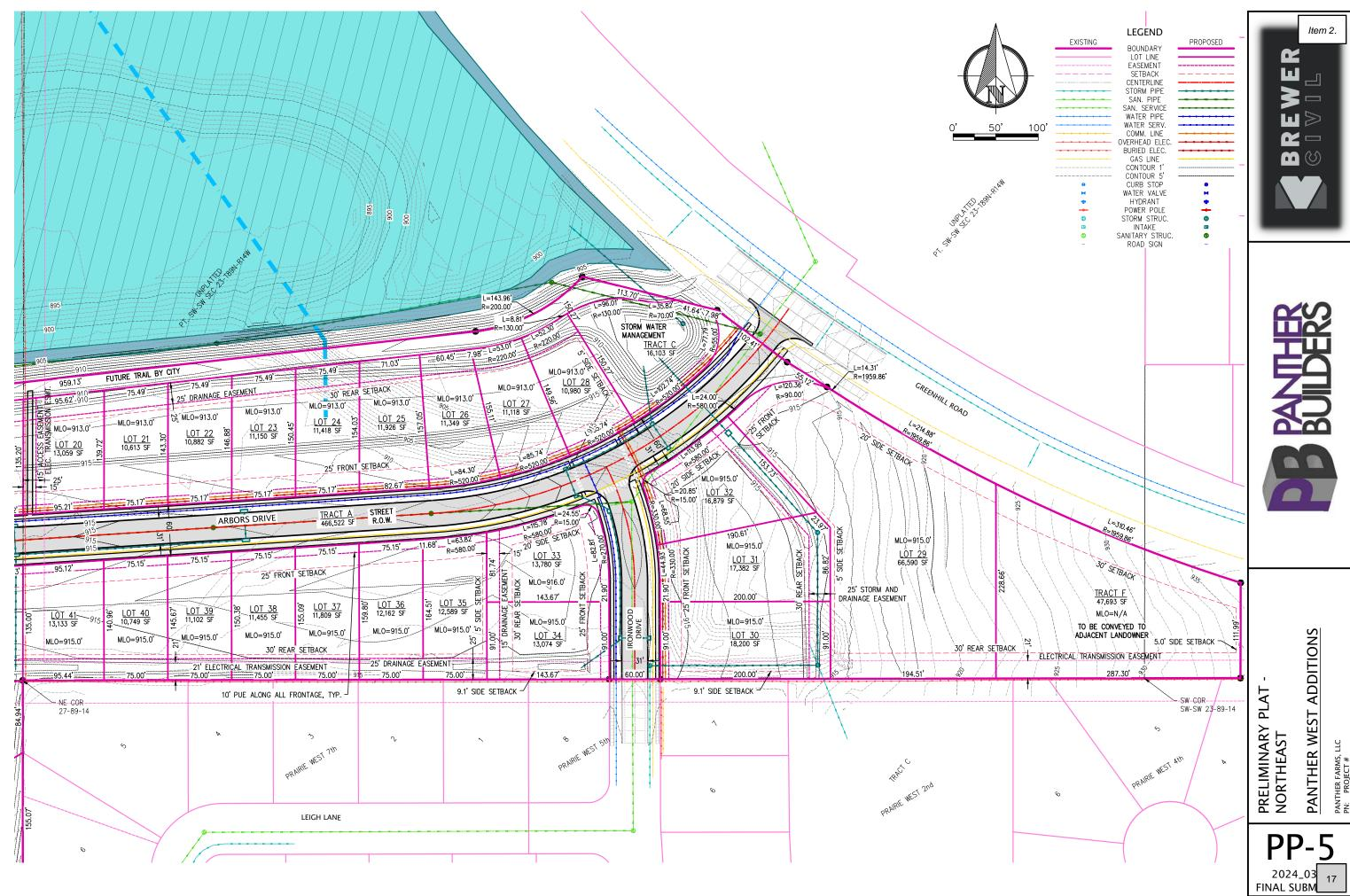






PRELIMINARY I NORTHWEST

PANTHER WEST ADDITIONS



DEED OF DEDICATION OF PANTHER WEST ADDITIONS TO THE CITY OF CEDAR FALLS, BLACK HAWK COUNTY, IOWA

KNOW ALL MEN BY THESE PRESENTS:

That Panther Farms LLC, an Iowa limited liability company, with its principal office in Cedar Falls, Iowa (the "Developer"); being desirous of setting out and platting into lots and streets the land described in the attached Certificate of Survey by Nicholas C. Brewer, a Professional Engineer, dated _____ day of _____, 2024, does by these presents designate and set apart the aforesaid premises as a subdivision of the City of Cedar Falls, Iowa (the "City") the same to be known as:

PANTHER WEST ADDITIONS TO THE CITY OF CEDAR FALLS, BLACK HAWK COUNTY, IOWA

all of which is with the free consent and the desire of the undersigned and the undersigned do hereby designate and set apart for public use the street(s) as shown upon the attached plat.

EASEMENTS

The undersigned do hereby grant and convey to the City of Cedar Falls, Iowa, its successors and assigns, and to any private corporation, firm or person furnishing utilities for the transmission and/or distribution of water, sanitary sewer, gas, electricity, communication service or cable television, perpetual easements for the erection, laying building and maintenance of said services over, across, on and/or under the property as shown on the attached plat. No building structures, overhang of a structure, fence structures, landscaping structures, landscaping shrubs/trees, driveways, private gardens or any other possible obstruction can be built in and over any easement. Any such obstructions may be removed without notice by the City of Cedar Falls at the undersigned's cost.

RESTRICTIONS

Be it also known that the undersigned do hereby covenant and agree for themselves and their successors and assigns that each and all of the residential lots in said subdivision be and the same are hereby made subject to the following restrictions upon their use and occupancy as fully and effectively to all intents and purposes as if the same were contained and set forth in each deed of conveyance or mortgage that the undersigned or their successors in interest may

Z:\USERS\CD Shared\Boards & Commissions\Planning & Zoning
Commission\Cases\Subdivision\2023\Prelim Plat\PP23-009 Preliminary Plat for Panther
West\PZ 3-27-24\4. deed of dedication draft to city CF rev.3.21.24.doc\U:\bkayser\Wpdocs\real
estate\Panther Farms\Panther WEst\deed of dedication draft to city 2.13.24.doc
Page 1

hereinafter make for any of said lots and that such restrictions shall run with the land and with each individual lot thereof for the length of time and in all particulars hereinafter stated, to-wit:

- 1. Any dwelling erected on any lot shall have a minimum setback from the front or streetside lot line(s) as illustrated on the Plat. The minimum set back from each side lot line is 5 feet, except as noted below. To meet the RP perimeter setback requirements, Lot 30, 34, and 104 shall maintain setback of 10 % of lot width from the side lot line along perimeter boundary of the plat. Lot 29 shall maintain a setback of 20 feet along the lot line abutting Greenhill Road. The minimum rear yard setback is 30 feet. All minimum setbacks will be required to meet or exceed R-P Zoning standards as illustrated on the Plat.
- 2. No single-family dwelling shall be constructed, permitted or occupied on any lot herein having a square footage floor space, designed, intended, and constructed for living quarters, which space shall not include cellars, attics, garages, breezeways, porches, stoops, and other such non-living areas, of less than the following requirements:
 - A. 1,200 square feet for the main base of a single story, split-level or split-foyer houses.
 - B. 600 square feet on the first floor for story and one-half houses, or two_story houses. With a total for all floors not less than 1,300 square feet excluding the basement level.
- 3. Each single-family residence shall have a minimum of a two stall attached garage with a minimum of 400 square feet with a maximum of a three stall garage with a maximum of 1,600 square feet.
- 4. The owner(s) of each lot, vacant or improved, shall keep his/hers lot or lots free of weeds and debris.
- 5. No obnoxious or offensive trade or activity shall be carried on upon any lot nor shall anything be done thereon which may be or become an annoyance or nuisance to the neighborhood.
 - 6. All approaches and driveways in said subdivision shall be paved with concrete.
- 7. No old or used buildings shall be moved upon any of the lots in said subdivision for any purpose. Any auxiliary buildings or sheds must be built of the same or similar materials of the residential structure on the lot and have the same roof pitch and design as said residential structure.
- 8. No radio station or short-wave operators of any kind shall operate from any lot which shall cause interference with audio or visual reception upon any other lot. No exterior radio antenna shall be erected or maintained in or on the property. No satellite TV antenna or "Dish"

Z:\USERS\CD Shared\Boards & Commissions\Planning & Zoning
Commission\Cases\Subdivision\2023\Prelim Plat\PP23-009 Preliminary Plat for Panther
West\PZ 3-27-24\4. deed of dedication draft to city CF rev.3.21.24.doc\U:\bkayser\Wpdoes\real
estate\Panther Farms\Panther WEst\deed of dedication draft to city 2.13.24.doc
Page 2

may be maintained, constructed or erected on any lot unless it is constructed in the rear yard and at least twenty feet from any property line and is shielded from the public view by shrubbery and landscaping. No dish larger than 24" will be allowed.

- 9. No dwelling on any lot of said subdivision shall be occupied until the exterior is completed and finished and the interior substantially completed and finished, and an occupancy permit issued by the City of Cedar Falls.
- 10. No bus, semi-tractor, RV, fifth-wheel camper, trailer or truck of any kind except what is commonly described as a "pick-up truck" shall be kept or parked on any lot or street in said subdivision for a period not to exceed twenty-four hours, after which said vehicle can not return to said subdivision for a period of five days, provided, however, that this prohibition shall not apply to such vehicles driven in said subdivision in pursuit of and in conducting their usual business.
- 11. All buildings erected on any lot in said subdivision shall be constructed in accordance with the Building, Plumbing, and Electrical Codes of the City of Cedar Falls, Iowa.
- 12. No animals, livestock, or poultry of any kind shall be raised, bred or kept on any lot, except that two dogs or cats maximum, or other household pets are allowed and then only if they are not kept, bred or maintained for any commercial purposes, such animals shall be kept under control so as not to constitute a public nuisance and must be kept in compliance with applicable zoning laws and regulations of the City of Cedar Falls, Black Hawk County, Iowa. Dog runs or dog kennels of any kind are prohibited.
- 13. Any and all fencing constructed on said lots shall have a minimum set back of one foot from any property line. Construction of any privacy fencing must have the support posts on the interior side of the fencing.
 - 14. The Tracts shall be used as follows:
 - a. Tract "A" is conveyed herein to the City of Cedar Falls, for street purposes and public right-of-way.
 - b. Tracts "B" and "C" shall be used for stormwater detention/retention and overflow routing and shall be owned by the Panther West Addition Homeowners' Association.
 - c. utility Tract "D" is conveyed herein to the City of Cedar Falls for a future public trail.
 - d. Tract "F" shall be conveyed to adjacent landowner to south.
- 15. No building or structure shall be erected, placed or altered on any lot in this subdivision until the building plans, and plot plan, showing all buildings, patios, and pools, and showing the location thereof, and side yard distances, rear yard distances, front yard distances, driveways, and walkways, and type of construction have been approved in writing as to

Z:\USERS\CD Shared\Boards & Commissions\Planning & Zoning
Commission\Cases\Subdivision\2023\Prelim Plat\PP23-009 Preliminary Plat for Panther
West\PZ 3-27-24\4. deed of dedication draft to city CF rev.3.21.24.doc\U:\bkayser\Wpdoes\real
estate\Panther Farms\Panther WEst\deed of dedication draft to city 2.13.24.doc
Page 3

conformity and harmony of the external design and quality workmanship and materials with existing structures in the subdivision by a representative of Panther Farms, LLC.

- 16. Factory-built housing or modular homes will not be allowed. Panelized homes may be allowed, but must meet the requirements of Panther Farms, LLC, as stated in the previous restriction.
- 17. The Owner and/or occupant of each Lot shall jointly and severally be responsible to keep in good order or to maintain the area between the curbline and the property line abutting their property including keeping said area free of holes, pitfalls, stumps of trees, fences, brick, stone, cement, stakes, posts or rods to which a metal, plastic or similar receptacle designed to hold newspapers are affixed, private irrigation or sprinkler systems, retaining walls, landscaping brick, block, stone, timber or other similar material, or any other similar obstructions. All mailboxes shall be clustered or grouped for the units, and shall not be placed between the curb line and the property line abutting the lots.
- 18. The contractor or owner of any lot shall verify the depth of the sanitary sewer service line serving said lot to ensure minimum drainage will be met prior to any footing or foundation work being completed. All sump pump lines must be buried and attached to the subdrain along the back of the P.C.C. curbed street. No sump lines will be allowed to dump directly onto the ground surface.
- 19. Any and all drainage easements will be required to follow the "Stormwater Management Plan" and no building structures, fence structures, landscaping structures, private gardens or any other possible obstruction can be built in and over said drainage easements. All lot owners and/or contractors working on said lots will be responsible to maintain in perpetuity said easements to be free and clear of any physical obstruction(s) thus allowing the conveyance of overland storm water runoff as intended per "Stormwater Management Plan" on record with the City of Cedar Falls Engineer's Office.
 - 21. Lots 29 shall not have access off Greenhill Road.
- 22. Driveways for certain corner lots along Arbors Drive needs to be reduced to narrower access width to meet the driveway spacing requirements as per SUDAS.
- 22. Each person or entity who is record owner of a fee or undivided fee interest in any lot shall be a member of the Homeowners Association to be known as Panther West Homeowners' Association. This shall not be construed to include persons or entities whom hold an interest merely as security for the performance of an obligation. There shall be one vote per lot and each lot owner shall be a member of the Homeowners Association. Membership shall be appurtenant to and may not be separated from ownership of any lot; ownership of such lot shall be the sole qualification of membership.

Z:\USERS\CD Shared\Boards & Commissions\Planning & Zoning
Commission\Cases\Subdivision\2023\Prelim Plat\PP23-009 Preliminary Plat for Panther
West\PZ 3-27-24\4. deed of dedication draft to city CF rev.3.21.24.doc\U:\bkayser\Wpdocs\real
estate\Panther Farms\Panther WEst\deed of dedication draft to city 2.13.24.doc
Page 4

Commented [JA1]: Please specify lot numbers

The purpose of Panther West Homeowners' Association shall be to own and maintain the common area and green spaces of the development, including but not limited to detention basins to be constructed and maintained on Tracts "B" and "C" per approved Panther West Additions Preliminary Plat, the retention pond and surrounding access and such other activities set forth in the Articles of Incorporation and Bylaws of the Association. Such ownership and maintenance shall include, but not limited to, mowing, watering, include upkeep of any underground sprinkler system, snow removal of common areas, maintenance of the retention pond(s) water retention/detention area(s) including water quality issues. Initially, the Developer, Panther Farms, LLC, shall perform the actual construction duties to establish the common area, green spaces, entrance, pond, and surrounding access area.

The annual dues for the Association shall initially be set at \$100 per lot per year beginning in _______1, 2024. The Developer, Panther Farms, LLC, shall be exempt from any dues expense. The Association shall have the ability and authority to adjust annual dues as it deems appropriate to carry out the maintenance duties as described above.

- 23. The respective owner and/or occupant of Lot 20, Lot 107 and Lot 108 shall be responsible for the maintenance of the slope and sidewalk sections on or between each said lot.
- 24. The undersigned and all persons and entities hereafter acquiring any right, title, or interest in any of the lots in said Development shall be taken and held to have agreed and covenanted with the owners of all other lots in this Development and with the respective successors and assigns of all of the rest of such other lots to conform to and observe all of the foregoing covenants, restrictions, and stipulations as to the construction of building thereon, for a period of 21 years from the date of filing of said plat, and this deed of dedication for record. Within the period of 21 years and in accordance with Iowa Code § 614.24 and § 614.25 or their successor provisions, these covenants, restrictions, and stipulations may be extended for an additional period of 21 years upon compliance with § 614.24 and § 614.25 of the Code of Iowa. In the event an extension of the covenants, restrictions, and stipulations is not filed within the period of 21 years or successive 21-year periods, then the covenants, restrictions, and stipulations contained herein shall terminate at the end of the existing period of 21 years.

PUBLIC IMPROVEMENTS REQUIRED IN PLAT

1. The Street(s) shown on the attached plat, and referred to as Tract "A", will be brought to City grade and that the street will be thirty-one (31) feet, back of curb to back of curb, with approved hard surface pavement in accordance with the City of Cedar Falls, Standard Specifications unless otherwise specified as per approved construction plans.

Z:\USERS\CD Shared\Boards & Commissions\Planning & Zoning
Commission\Cases\Subdivision\2023\Prelim Plat\PP23-009 Preliminary Plat for Panther
West\PZ 3-27-24\4. deed of dedication draft to city CF rev.3.21.24.doc\U:\bkayser\Wpdocs\real
estate\Panther Farms\Panther WEst\deed of dedication draft to city 2.13.24.doc
Page 5

Commented [KR2]: See if this accurately reflects your intent Also, not knowing anything about this, I'm not sure why this is included. Aren't they already responsible for maintenance of the adjoining sidewalk by ordinance? Why also the slope?

Commented [JA3R2]: Yes, we want to make sure that the adjacent home owner develop the lots and maintain their grades respectively, considering a sidewalk section passing on or between their properties.

- Sanitary sewer, together with the necessary manholes and sewer service lines to all lots in the plat will be provided.
- 3. That underground utilities, as required by the Subdivision Ordinance of the City of Cedar Falls, Iowa, shall be installed.
- 4. That city water will be provided to all lots as required by the Cedar Falls Municipal utilities.
- 5. That municipal fire hydrant(s) will be provided as required by the Cedar Falls Public Safety Department.
 - 6. That Storm sewer will be provided as specified by the City Engineer.
 - 7. That handicap ramps will be provided as required by law.
- 8. Emergency vehicle turnarounds shall be constructed at the end of all stub streets, as required by City Code, and shall be maintained free and clear of any obstructions or debris. This shall be showed on the construction document set for the development.
- 9. A four foot wide P.C.C. sidewalk four inches thick will be installed by the owner of all lots, unless noted otherwise below, during or immediately after the construction of the residence on any particular lot, or within five years after the date the plat is filed in the office of the recorder of Black Hawk County, whichever is sooner. Said sidewalk shall be constructed across the full width of the lot and on corner lots also. In the event that the City is required to construct the sidewalk, a lien or liens may only be imposed against the lot or lots which require city construction and no others in the subdivision. Along Arbors Drive, Lots 29, 32, 33, 35-44, and 56-65 sidewalks must be six foot wide, and on Lot 67 the sidewalk will transition from ten foot to six foot along the western property line.
- 10. Developer will be responsible for adding a six-foot-wide P.C.C. sidewalk 6 inches thick shall be installed in Phase 1 of the project within the noted 15 foot wide Public Access Easements on Lot 20 and between Lot 107 and Lot 108 as shown on the Plat to provide access to Future Public Trail on Tract D.
- 11. That the work improvements called herein shall be in accordance with the specifications of the City of Cedar Falls, Iowa, and performed under the supervision of the City Engineer. In the event that the developer, Panther Farms, LLC, it grantees and assigns fail to complete said work and improvements called for within one (1) year from the date of the acceptance of said final plat by the City of Cedar Falls, Iowa, the City may then make improvements and assess the costs of the same to the respective lots. The undersigned, for themselves, their successors, grantees and assigns, waive all statutory requirements of notice of

Z:\USERS\CD Shared\Boards & Commissions\Planning & Zoning
Commission\Cases\Subdivision\2023\Prelim Plat\PP23-009 Preliminary Plat for Panther
West\PZ 3-27-24\4. deed of dedication draft to city CF rev.3.21.24.doc\U:\bkayser\Wpdocs\real
estate\Panther Farms\Panther WEst\deed of dedication draft to city 2.13.24.doc
Page 6

Commented [JA4]: To change correct numbers as per staff's recommendations, as they may change the location of the accessways.

time and place of hearing and agree that the City may install said improvements and assess the total costs thereof against the respective lots.

- 12. That the City may perform said work, levy the cost thereof as assessments, and the undersigned agree that said assessments so levied shall be a lien on the respective lots with the same force and effect as though all legal provisions pertaining to the levy of such special assessments have been observed, and further authorize the City Clerk to certify such assessments to the County Auditor as assessments to be paid in installments as provided by law.
- 13. The Developer shall construct and install all required public improvements within the subdivision plat, to conform with approved construction plans which meet the specifications of the City of Cedar Falls, Iowa. Such required public improvements shall meet the following requirements:
 - (a) Shall be constructed and installed in a good and workmanlike manner;
 - (b) Shall be free of defects in workmanship or materials;
- (c) Shall be free of any conditions that could result in structural or other failure of said improvements;
- (d) Shall be constructed and installed in accordance with the design standards and technical standards established for such public improvements by the City and by Cedar Falls Utilities;
- (e) Shall be constructed and installed in strict compliance with the minimum acceptable specifications for the construction of public improvements set forth in the Cedar Falls Code of Ordinances, including without limitation, Chapter 24, Subdivisions, and as such specifications shall be recommended for approval by the City Engineer from time to time, and approved by the city council.
- 14. This Deed of Dedication is subject to the terms and conditions of that certain Infrastructure Development Agreement between Panther Farms, LLC and the City of Cedar Falls, Iowa, dated June 5, 2023, which was approved by the City Council of the City by way of Resolution No. 23,194 dated June 5, 2023.

The Developer's construction plans	are now on file in the Office of the City Engineer.
SIGNED and DATED this day of _	, 2024.
	Panther Farms, LLC
	Brent Dahlstrom, Manager

STATE OF IOWA, BLACK HAWK COUNTY: ss

Z:\USERS\CD Shared\Boards & Commissions\Planning & Zoning
Commission\Cases\Subdivision\2023\Prelim Plat\PP23-009 Preliminary Plat for Panther
West\PZ 3-27-24\4. deed of dedication draft to city CF rev.3.21.24.doc\U:\bkayser\Wpdocs\real
estate\Panther Farms\Panther WEst\deed of dedication draft to city 2.13.24.doc
Page 7

On this _____ day of ________, 2024, before me, the undersigned, a Notary Public in and for the State of Iowa, personally appeared Brent Dahlstrom, Manager of Panther Farms, LLC, to me known as the identical persons named in and who executed the foregoing instrument and acknowledged that they executed the same as their voluntary act and deed on behalf of Panther Farms, LLC.

Notary Public in and for the State of Iowa

Z:\USERS\CD Shared\Boards & Commissions\Planning & Zoning
Commission\Cases\Subdivision\2023\Prelim Plat\PP23-009 Preliminary Plat for Panther
West\PZ 3-27-24\4. deed of dedication draft to city CF rev.3.21.24.doc\U:\bkayser\Wpdocs\real
estate\Panther Farms\Panther WEst\deed of dedication draft to city 2.13.24.doc
Page 8

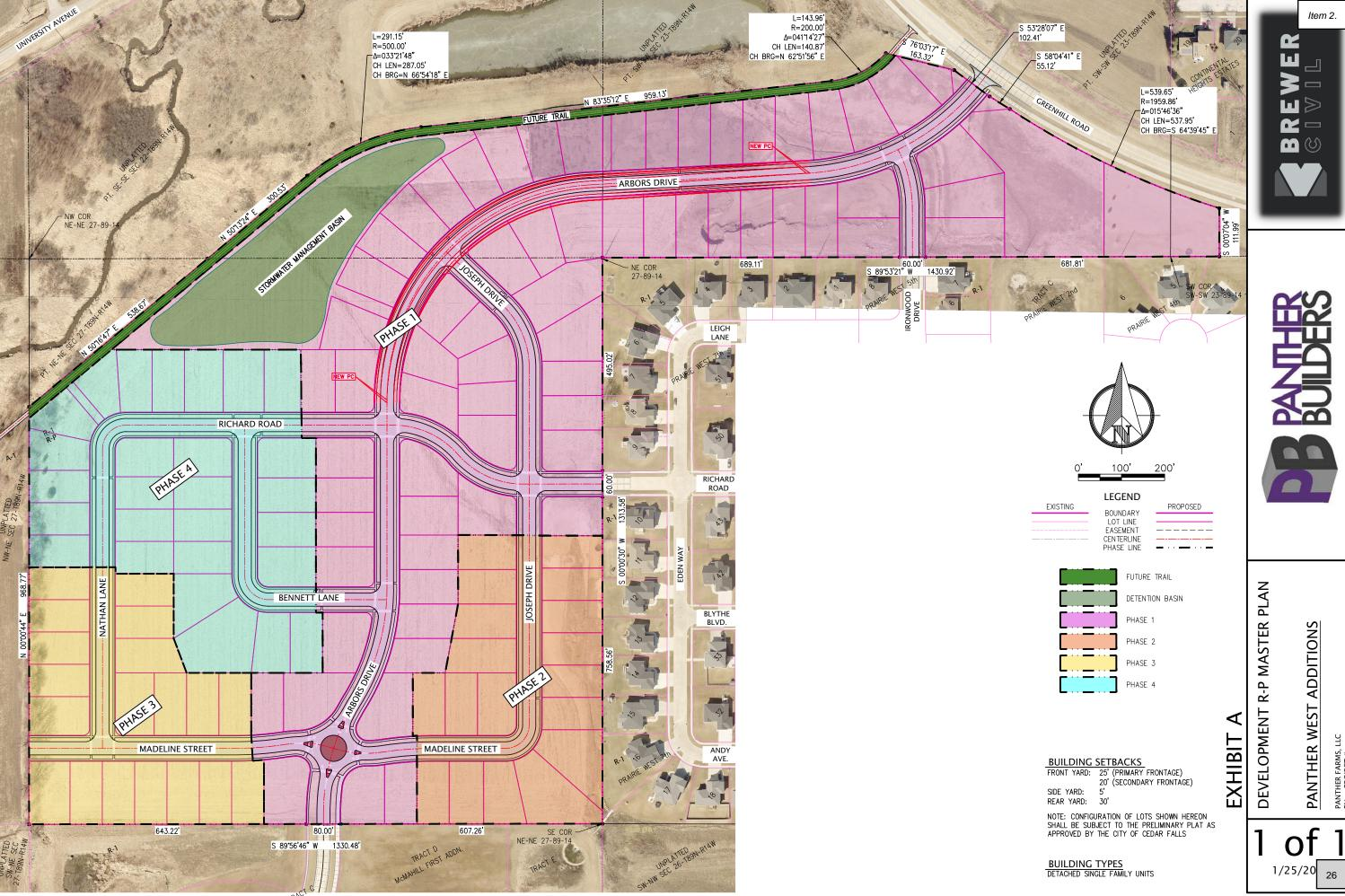




Exhibit B

PLANNED RESIDENCE (RP) ZONING DISTRICT DEVELOPMENTAL PROCEDURES AGREEMENT FOR PANTHER WEST

NORTHEAST QUARTER OF THE NORTHEAST QUARTER OF SECTION 27, TOWNSHIP 89 NORTH, RANGE 14 WEST OF THE 5TH P.M., BLACK HAWK COUNTY, IOWA, EXCEPT THAT PART LYING WITHIN 574 LD 64 AS SHOWN AND DEPICTED ON PLAT OF SURVEY DOC. #2013-13902.

AND

ALL THAT PART OF THE SOUTHEAST QUARTER OF THE SOUTHEAST QUARTER OF SECTION 22, TOWNSHIP 89 NORTH, RANGE 14 WEST OF THE $5^{\rm TH}$ P.M., BLACK HAWK COUNTY, IOWA, LYING SOUTHERLY OF 574 LD 64 AS SHOWN AND DEPICTED ON PLAT OF SURVEY DOC. #2013-13902.

AND

ALL THAT PART OF THE SOUTH ONE-HALF OF THE SOUTHWEST QUARTER OF SECTION 23, TOWNSHIP 89 NORTH, RANGE 14 WEST OF THE 5TH P.M., BLACK HAWK COUNTY, IOWA, LYING SOUTHERLY OF 574 LD 64 AND DOC. #2013-12296 AS SHOWN AND DEPICTED ON PLAT OF SURVEY DOC. #2013-13902.

RECITALS

WHEREAS, it is the desire of the **Developer** to rezone the Property from R-1 Residence District and MU Mixed Use Residential District to RP Planned Residence District in Cedar Falls, Iowa; and

WHEREAS, the RP Planned Residence District allows mixed-use residential neighborhoods with flexibility in the types of dwellings, lots sizes, building heights, and setbacks through the submittal and approval of a master plan and developmental procedures agreement that outlines any specific conditions pertaining to the development, any timing and phasing of the project, and other details as necessary; and

WHEREAS, it is the desire of the City to ensure that said development proceeds in an orderly manner and in accordance with the principles of the Comprehensive Plan and the provisions of the RP Planned Residence District; and

WHEREAS, the Planning and Zoning Commission has recommended approval of the rezoning for development in accordance with the submitted master plan;

NOW THEREFORE, in consideration of the mutual covenants hereinafter contained, the City and Developer agree as follows:

1. In General:

- a) The **Property** will be developed according to the Master Plan, attached hereto, and incorporated herein as Exhibit A.
- b) The development will consist of single-family dwellings.

2. Phasing:

a) The Property shall be developed in four phases as outlined in Exhibit A.

3. Setbacks:

b) All lots will be developed with a minimum front-yard setback of 25 feet except for corner lots, which shall have minimum front-yard setbacks of 25 feet along one street frontage and 20 feet along the other street frontage, as delineated on the subdivision plat.

c) All lots will maintain a minimum side-yard setback of 5 feet and rear-yard setback of 30 feet.

d) Setbacks around the perimeter of the RP District shall be delineated on the subdivision plat and shall comply with the setback standards for single-unit dwellings in the R4 Zoning District.

4. Provision for future public trail

- a) The **Developer** shall establish a minimum 20-foot-wide outlot on the subdivision plat for the Property that extends along the entire edge of the Property abutting the Dry Run Creek stream corridor to be dedicated to the City for a future public trail, in the general location shown on Exhibit A. The specific location and alignment of said outlot shall be determined with the preliminary plat.
- b) Said outlot shall be graded and seeded according to City requirements prior to conveyance to the City for a future public trail. The City shall be responsible for constructing the trail at such time as funding is available.

5. Driveway access

- a) No direct driveway access shall be allowed on W. Greenhill Road.
- b) Driveway curb cuts shall be spaced a minimum of 75 feet from any street intersection, as specified in the Iowa Statewide Urban Design and Specifications ("SUDAS")

6. Subdivision Plats

a) Prior to development, the **Developer** shall provide a preliminary subdivision plat for the entirety of the Property and a final subdivision plat for each phase of the development consistent with the RP Master Plan (Exhibit A) and the provisions of this Agreement.

7. Successors and Assigns

a) The foregoing conditions shall be binding upon the Developer, its successors and assigns and shall apply to the above-described Property and shall run with the land.

8. Amendment/Approval

a) Any amendment to this **Agreement** shall be in writing, signed by both parties, and is subject to approval by the City Council of the City of Cedar Falls, Iowa.

THE CITY OF CEDAR FALLS, IOWA

By:

Daniel Laudick, Mayor

ATTEST;

Kim Kerr, CMC, City Clerk

Panther Farms, LLC, Developer

Bv:

Brent Dahlstrom, Member



DEPARTMENT OF COMMUNITY DEVELOPMENT

City of Cedar Falls 220 Clay Street Cedar Falls, Iowa 50613 Phone: 319-273-8600

Fax: 319-273-8610 www.cedarfalls.com

MEMORANDUM

Planning & Community Services Division

TO: Planning & Zoning Commission

FROM: Michelle Pezley, AICP, Planner III

DATE: March 27, 2024

SUBJECT: Rezoning Request, 2300 Main Street (RZ24-001)

REQUEST: Rezone property from M-1 Light Industrial to C-2 Retail Commercial.

PETITIONER: Seven D LLC, owner; Chris Fischels of Fischels Commercial & Residential

Group, applicant

LOCATION: 2300 Main Street, 2216 Main Street, and 127 E 23rd Street; West of Main

Street: North of E. Seerlev Blvd.

PROPOSAL

The site consists of three parcels. The proposal is to rezone a 3.8-acre site owned by Seven D LLC located north of E. Seerley Blvd. from M-1 Light Industrial to C-2 Retail Commercial District.

BACKGROUND

The existing building at 2300 Main Street previously a furniture store. In January 2022, Seven D LLC bought the properties at 2300 Main Street, 2216 Main Street, and 127 E. 23rd Street. At that time, 2216 Main Street and 127 E. 23rd Street were single-family units that were registered rentals. Both units were demolished in 2023.

In 2023, Seven D LLC proposed remodeling the building which included changing the footprint of the building, changing the parking configuration, and adding an auto detailing shop, private pickleball courts, storage space, and retail space.

In 2024, a dentist's office is interested in leasing space in the building. The M-1 District does not allow institutions for human care, such as a dentist's office. The applicant proposes to rezone the property to allow a dental clinic in one of the lease spaces.

The property owner is currently working to install a body detailing shop at 2300 Main Street. The auto body detailing shop is an extension of Deery Brother's Collision Center where all the collision repairs will be completed at 201 E. Seerley. The applicant proposes three parts to the detail auto shop at this location, which are a paint booth, detailing space, and photo booth space. The paint booth will also be used for touching up minor scratches and dings. They will also occasionally remove a bumper for painting in this area as well.

The detailing space will be used to detail clean vehicles where they will clean the inside and outside of the vehicles including vacuuming, buffing, waxing, and sealing the paint. They will also use this space to add ceramic coating and undercoating.

The photo booth space will be a place where they can showcase the work done with video/photographs for their website listings.



<u>ANALYSIS</u>

CURRENT ZONING

The purpose of the M-1 Light Industrial is to allow most uses that are within the C-3 District except for any dwelling, school, hospital, clinic, or other institution for human care with the exception of daycare uses.

The request is to change the zoning on three parcels totaling 3.8 acres of land located north of E. Seerley Blvd. from M-1 Light Industrial to C-2 Retail Commercial District.

The applicant received approval to have an auto detailing shop at this site. The M-1 Light Industrial Zoning District allows for body and fender work. However, the applicant proposes to keep all body and fender work at the Deery Brother's Collision Center.

PROPOSED ZONING

The C-2 Retail Commercial District Zone will allow for fewer uses on the site but allow any dwelling, school, hospital, clinic, or other institution for human care.

The site is surrounded by residential uses and a former gas station along the west, a lumber yard to the north, and an auto quick lube to the south. The properties to the north, east, and south are within the M-1 Zoning District. The residential properties to the west are in the R-4 Zoning District and the former gas station location is in the C-2 Zoning District. Staff finds that the zoning change will be compatible with the surrounding area and will allow for a more compatible use next to the residential uses to the west.

As mentioned above, the property owner has approval to add a detailing auto body shop at this location. Staff finds that the autobody detailing space as described above will meet the C-2 Zoning Code, which allows for auto services, and will not create a non-conforming use.

COMPLIANCE WITH THE COMPREHENSIVE PLAN

The Future Land Use Map identifies these three parcels as Community Commercial. The requested C-2 zoning is consistent with the Comprehensive Plan and the request would not require an amendment to the Future Land Use Map.

ACCESS TO PUBLIC SERVICES

The property is in a developed area of the city and has access for connection to all utilities and public services.

ACCESS TO ADEQUATE STREET NETWORK

The property has two access points to Main Street and an access point along the south onto E. Seerley Blvd. There is also an access easement to the north that connects Main Street to 201 E. 22nd Street.

PUBLIC NOTICE

City staff mailed letters to the surrounding property owners notifying them of the rezoning request.

TECHNICAL COMMENTS

The City technical staff, including Cedar Falls Utilities, have no concerns with the proposed rezoning request.

STAFF RECOMMENDATION

Gather any comments from the Planning and Zoning Commission and the public, then continue the discussion on this rezoning request and set the date for the public hearing at the next Planning and Zoning Commission meeting on April 10, 2024.

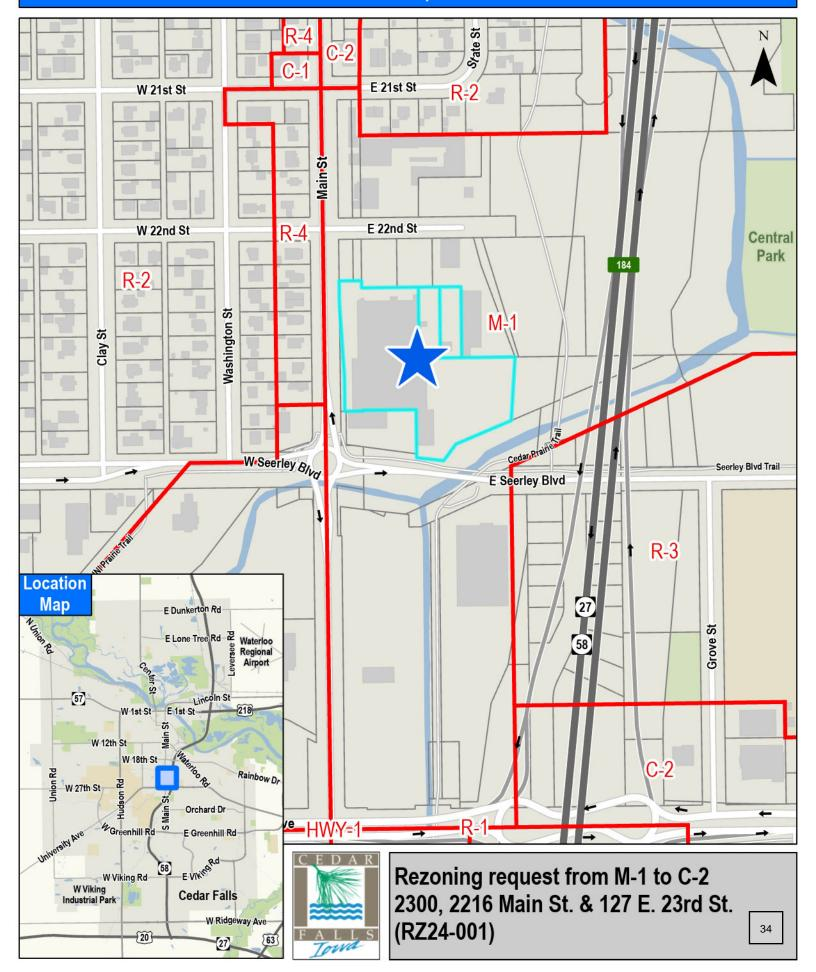
PLANNING & ZONING COMMISSION

Introduction 3/27/2024

Attachments: Location Map

Rezoning request letter Legal Description Rezoning Exhibit Plat

Cedar Falls Planning and Zoning March 27, 2024



February 22, 2024

City of Cedar Falls 220 Clay St. Cedar Falls, IA 50613

RE: 2300 Main St., Cedar Falls

To whom it may concern:

Please consider this application our formal request to re-zone the property located at 2300 Main St. in Cedar Falls from M-1 to C-2. The property is undergoing a major renovation that will be a huge improvement to the Main St. corridor. We have an opportunity to lease approximately 3500 sq. ft. of space to a national dental user which would be a great asset to the community. M-1 zoning does not allow for dental/medical thus the requested change.

The north end of the building is currently being reconstructed as multiple retail/medical office suites offering approximately 15,961 sq. ft. The remaining portion of the building will be used as a recreational space for Owners use and Detail Shop as an extension of owner's business; Dan Deery Toyota.

We feel the addition of this Tenant and subsequent rezoning to C-2 will be a benefit to the property and area. Revitalization of the community is important to us, and this allows us to do that with a quality, community-focused user.

I appreciate your consideration. Please don't hesitate to reach out with any questions.

Sincerely,

Dan Deery Seven D LLC

Michelle Pezley

From: Melissa Youngblut <melissa@crfre.com>
Sent: Wednesday, March 13, 2024 3:17 PM

To: Michelle Pezley

Subject: [EXTERNAL] RE: [EXTERNAL] RE: Rezoning 2300 Main Street RZ24-002

CAUTION: This email originated outside the City of Cedar Falls email system. Do not click links or open attachments unless you recognize the sender and know the content is safe.

See below from owner regarding the detail center:

There's three sections to our detail center.

First step is to prep the car for detail which includes touching up minor scratches and dings. Occasionally we will pull off a single panel to fix scratches. This will be done inside our paint booth so that dirt does not get underneath the touch up areas. This paint booth enclosure prevents outside dirt/grime from being present during touch up process. All major body repairs or structural repairs will need to be done at the Deery Brothers collision center.

The second step is the actual detail. The cars are rinsed on the outside and door jams rinsed down. The interior is then vacuumed and shampooed as well as other interior surfaces. Depending on the condition, the exterior may need buffing/waxing/paint sealed. We will also offer ceramic coating and undercoating.

The final step is in our Photo Booth, where our completely reconditioned cars will be photod for the website listings.

Does this fit within the guidelines of C-2? If so, I'll continue with the paperwork to get you the updated application before 3/15.

Melissa Youngblut

Executive Assistant to Chris Fischels

Fischels Commercial & Residential Group 3510 Kimball Ave., Ste H Waterloo, IA 50702

Office: 319.234.5000

From: Michelle Pezley < Michelle. Pezley@cedarfalls.com>

Sent: Monday, March 11, 2024 11:30 AM **To:** Melissa Youngblut <melissa@crfre.com>

Subject: RE: [EXTERNAL] RE: Rezoning 2300 Main Street RZ24-002

Hi Melissa,

The application maybe found at <a href="https://www.cedarfalls.com/DocumentCenter/View/6810/Rezoning-Application-12-14-22?bidld="https://www.cedarfalls.com/DocumentCenter/View/6810/Rezoning-Application-12-14-22?bidld="https://www.cedarfalls.com/DocumentCenter/View/6810/Rezoning-Application-12-14-22?bidld="https://www.cedarfalls.com/DocumentCenter/View/6810/Rezoning-Application-12-14-22?bidld="https://www.cedarfalls.com/DocumentCenter/View/6810/Rezoning-Application-12-14-22?bidld="https://www.cedarfalls.com/DocumentCenter/View/6810/Rezoning-Application-12-14-22?bidld="https://www.cedarfalls.com/DocumentCenter/View/6810/Rezoning-Application-12-14-22?bidld="https://www.cedarfalls.com/DocumentCenter/View/6810/Rezoning-Application-12-14-22?bidld="https://www.cedarfalls.com/DocumentCenter/View/6810/Rezoning-Application-12-14-22?bidld="https://www.cedarfalls.com/DocumentCenter/View/6810/Rezoning-Application-12-14-22?bidld="https://www.cedarfalls.com/DocumentCenter/View/6810/Rezoning-Application-12-14-22?bidld="https://www.cedarfalls.com/DocumentCenter/View/6810/Rezoning-Application-12-14-22?bidld="https://www.cedarfalls.com/DocumentCenter/View/6810/Rezoning-Application-12-14-22?bidld="https://www.cedarfalls.com/DocumentCenter/View/6810/Rezoning-Application-12-14-22?bidld="https://www.cedarfalls.com/DocumentCenter/View/6810/Rezoning-Application-12-14-22?bidld="https://www.cedarfalls.com/DocumentCenter/View/6810/Rezoning-Application-12-14-22?bidld="https://www.cedarfalls.com/DocumentCenter/View/6810/Rezoning-Application-12-14-22?bidld="https://www.cedarfalls.com/DocumentCenter/View/6810/Rezoning-Application-12-14-22?bidld="https://www.cedarfalls.com/DocumentCenter/View/6810/Rezoning-Application-12-14-22?bidld="https://www.cedarfalls.com/DocumentCenter/View/6810/Rezoning-Application-12-14-22?bidld="https://www.cedarfalls.com/DocumentCenter/View/6810/Rezoning-Application-12-14-22?bidld="https://www.cedarfalls.com/DocumentCenter/View/6810/Rezoning-Application-12-14-22?bidld="https://www.cedarfalls.com/DocumentCenter/View/6

(Legal Description)

Parcel "F' of Plat of Survey attached to Quit Claim Deed 570 LD 762 of part of the Southwest Quarter of the Southeast Quarter of Section 13, Township 89 North, Range 14 West of the 5th P.M., Black Hawk County, Iowa.

$AN\Gamma$

That part of the West Half of the SE ¼ of Section 13, Township 89 North, Range 14 West of the 5th P.M., bounded and described as follows:

Commencing at the point of intersection of the Easterly extension of the center line of 22nd Street and a point distant 50 feet Easterly, measured at right angles from the center line of the main track of the Wisconsin, Iowa and Nebraska Railway Company (later the Chicago Great Western Railway Company, now the Chicago and North Western Transportation Company), as said main track center line was originally located and established over and across said Section 13; thence Southerly parallel with said original mam track center line a distance of 147 feet, more or less to a point distant 147.0 feet Southerly, measured at right angles, from said Easterly extension of the center line of 22nd Street, said point being the point of beginning of the parcel of land herein described; thence continuing Southerly parallel with said original main track center line a distance of 367.25 feet, more or less, to a point distant 514.25 feet Southerly, measured at right angles, from said Easterly extension of the center line of 22nd Street; thence Westerly parallel with said Easterly extension of the center line of 22nd Street a distance of 75 feet, more or less to a point distant 25 feet Westerly, measured at right angles, from said original main track center line: thence Northerly parallel with said original main track center line a distance of 367.25 feet, more or less, to a point distant 147.0 feet Southerly, measured at right angles, from said Easterly extension of the center line of 22nd Street; thence Easterly parallel with said center line of 22nd Street, extended, a distance of 75 feet, more or less, to the point of beginning, except that part conveyed for right-of-way to City of Cedar Falls in Doc. #2007-01064.

AND

That part of the Northwest Quarter of the Southeast Quarter of Section 13, Township 89 North, Range 14 West of the 5th P.M., Black Hawk County, Iowa, described as follows:

Commencing at the intersection of the South line of the Northwest Quarter of the Southeast Quarter of said Section 13 with the East line of the Chicago, Great Western Railroad right-of-way; thence East along the said South line of the Northwest Quarter of the Southeast Quarter, 160 feet; thence North along a line that is parallel with the East line of the Chicago, Great Western Railroad right-of-way, 200 feet; thence West along a line that is parallel with the said South line of the Northwest Quarter of the Southeast Quarter, to the East line of the Chicago, Great Western Railroad right-of-way; thence South along the East line of the Chicago, Great Western Railroad right-of-way, to the place of beginning.

AND

That part of the Southwest Quarter of the Southeast Quarter of Section 13, Township 89 North, Range 14 West of the 5th P.M. Black Hawk County, described as follows:

Beginning at the point of intersection of the East line of the Chicago, Great Western Railroad right-of-way with the North line of said Southwest Quarter of the Southeast Quarter; thence South along the East line of the right-of-way, 145 feet: thence East, parallel with the North line of said Southwest Quarter of the Southeast Quarter, 150 feet; thence South parallel with the East line of said right-of-way, 100 feet; thence East, parallel with the North line of said Southwest Quarter of the Southeast Quarter, to a point 364.6 feet East of the West line of said Southwest Quarter of the Southeast Quarter; thence deflect left 22⁰34', 639.5 feet, to the North line of said Southwest Quarter of the Southeast Quarter; thence West along said North line, 851.7 feet to the point of beginning. except that part condemned for the use of State of Iowa and City of Cedar Falls, Iowa in 620 LD 778.

